# Local Plan Authority Monitoring Report Non-Residential Development 2019/20-2020/21

## Planning

07 October 2022



## Wandsworth Local Plan – Authority Monitoring Report 2019/20-2020/21 Non-Residential Development Report

## Contents

Notes			3

4

Summary
---------

Tables	
--------	--

1 Business and Service, General Industrial and Storage or distribution Use Classes	
Table 1.1 Completions and Pipeline by Application Type	5
Table 1.2 Completions and Pipeline by Development Type	6
Table 1.3 Net Completions and Pipeline by Use Class and Application Type	7
Table 1.4 Completion Gains by Use Class over Time	8
Table 1.5a Net Completions in 2019/20 by Use Class and Location	9
Table 1.5b Net Completions in 2020/21 by Use Class and Location	10
Table 1.5c Net Under construction by Use Class and Location	11
Table 1.5d Net Pipeline by Use Class and Location	12
Table 1.6ai         Completions 2019/20: Net Loss of Commercial Floorspace to Residential Use**	
by Location	13
Table 1.6aii         Completions 2020/21: Net Loss of Commercial Floorspace to Residential Use**	
by Location	14
Table 1.6b         Under Construction Net Loss of Commercial Floorspace to Residential Use by	
	15
Table 1.6c Not Started Net Losses of Commercial Floorspace to Residential Use with Full	40
Planning Permission by Location	16
Table 1.7a Details of Applications Completed in 2019/20 with Net Losses of Office	47
Floorspace in Town Centres	17
Table 1.7b Details of Applications Completed in 2020/21 with Net Losses of Office Floorspace in Town Centres	10
Table 1.8 Net Pipeline by Location and Application Type	18 19
	19
2 Retail Use Classes	
Table 2.1 Completions and Pipeline by Application Type	20
Table 2.2 Net Completions and Pipeline by Use Class, Development Status and Location*	
	21
Table 2.3a Net Completions in 2019/20 by Use Class and Location	23
Table 2.3b Net Completions in 2020/21 by Use Class and Location	24
Table 2.3c Net Under Construction by Use Class and Location	25
Table 2.3d Net Pipeline by Use Class and Location	26
Table 2.4 Completion Gains in Town Centres by Use Class over Time	27
Table 2.5         Completion Gains over Time by Town Centre	29
Table 2.6 Net Completions and Pipeline by Town Centre	30
3 Non-Residential Institution, Assembly and Leisure Use Classes	
Table 3.1 Completions and Pipeline by Application Type	31
Table 3.2 Net Completions and Pipeline by Use Class, Development Status and Location	32
Table 3.3a Net Completions in 2019/20 by Use Class and Location	33
Table 3.3b Net Completion in 2020/21 by Use Class and Location	34
Table 3.3c Net Under Construction by Use Class and Location	35

Table 3.3d Net Pipeline by Use Class and Location	36
Table 3.4 Completion Gains in Town Centres by Use Class over Time	37
Table 3.5 Completion Gains over Time by Town Centre	38
Table 3.6 Net Completions and Pipeline by Town Centre	39
Table 3.7 Non-Residential Institution Completion Gains and Pipeline by Use	40
Table 3.8 Non-Residential Institution Completion Losses and Pipeline by Use	41
Table 3.9 Non-Residential Institution Net Completions and Pipeline by Use	42
Table 3.10 Assembly and Leisure Completion Gains and Pipeline by Use	43
Table 3.11 Assembly and Leisure Completion Losses and Pipeline by Use	44
Table 3.12 Assembly and Leisure Net Completions and Pipeline by Use	45

## 4 Total Non-residential Use Classes

otal Non-	-residential	Use Class	es

46

#### **Schedules of Sites**

#### 1 Business and Service, General Industrial and Storage or distribution Use Classes

Schedule 1.1a Completed in 2019/20 and Occupied	48
Schedule 1.1b Completed in 2020/21 and Occupied	51
Schedule 1.2a Completed in 2019/20 but Not Occupied	52
Schedule 1.2b Completed in 2020/21 but Not Occupied	55
Schedule 1.3 Under Construction	59
Schedule 1.4 Planning Permission	66
Schedule 1.5 Prior Approval / Certificate of Lawful Development	81
Schedule 1.6 Permission Pending Legal Agreement	88
Schedule 1.7 Temporary Permissions	89
2 Retail Use Classes	
Schedule 2.1a Completed in 2019/20 and Occupied	91
Schedule 2.1b Completed in 2020/21 and Occupied	96
Schedule 2.2a Completed in 2019/20 but Not Occupied	97
Schedule 2.2b Completed in 2020/21 but Not Occupied	99
Schedule 2.3 Under Construction	105
Schedule 2.4 Planning Permission	116
Schedule 2.5 Prior Approval / Certificate of Lawful Development	133
Schedule 2.6 Permission Pending Legal Agreement	135
Schedule 2.7 Temporary Permissions	137
3 Non-Residential Institution, Assembly and Leisure Use Classes	
Schedule 3.1a Completed in 2019/20 and Occupied	138
Schedule 3.1b Completed in 2020/21 and Occupied	141
Schedule 3.2a Completed in 2019/20 but Not Occupied	142
Schedule 3.2b Completed in 2020/21 but Not Occupied	144
Schedule 3.3 Under Construction	147
Schedule 3.4 Planning Permission	153
Schedule 3.5 Prior Approval / Certificate of Lawful Development	164
Schedule 3.6 Permission Pending Legal Agreement	165
Schedule 3.7 Temporary Permissions	167

Schedule 3.7 Temporary Permissions

Appendix A
------------

## Notes

- 1. This report covers 2019/20 and 2020/21 financial years, from 1 April 2019 to 31 March 2021
- 2. Unless otherwise stated, figures in this report show completions in 2019/20 and 2020/21, and the pipeline as at 31 March 2021
- 3. Analysis by location is based on adopted policies as at 31 March 2021
- 4. Potential developments are included where an application was approved at Committee and subject to a legal agreement. Applications pending decission and at appeal stage are not included in this report
- 5. The current Use Classes were last updated on 1 September 2020 (Town and Country Planning (Use Classes) (Amendment) (England) Regulations 2020). To make data comparable troughout the reporting period, the Use Classes in applications received after 1 September 2020 were matched to the previous use classes. The tables report on the following uses:

Business and Service, General Industrial and Storage or Distribution Use Classes Office: B1a / Egi

Research and Development: B1b / Egii Light Industrial: B1c / Egiii Industrial: B2 Storage and Distribution: B8

Retail Use Classes

Shops: A1 / Ea Financial and Professional: A2 / Ec Restaurants and Cafes: A3 / Eb Drinking Establishments: A4 / SG (partially) Hot Food Takeaways: A5 / SG (partially) Non-Residential Institution, Assembly and Leisure Use Classes Non-Residential Institutions: D1/Ee/Ef/F1 Assembly and Leisure: D2/Ed/F2c/F2c/SG (partially)

- 6. In this report individual phases of large sites are counted as separate sites
- 7. 'Floorspace' in this report has been calculated as far as possible using gross internal area figures provided in application documents; where application documents do not contain gross internal area figures, gross external area figures have been used
- Where flexible use permissions are sought these are recorded as being split evenly amongst the relevant use classes: for example, 1,000m<sup>2</sup> of D1/D2 use is recorded as 500m<sup>2</sup> of D1 and 500m<sup>2</sup> of D2
- 9. Information on developments over 1,000m<sup>2</sup> for all London planning authorities can be accessed through the Planning London Datahub, available from the Greater London Authority at: https://www.london.gov.uk/what-we-do/planning/digital-planning/planning-london-datahub
- For more information on this report email or phone Planning Information: planninginformation@wandsworth.gov.uk 020 8871 5830
- 11. Last updated 07 October 2022

## Summary

#### Business and Service, General Industrial and Storage or distribution Use Classes

In the two reporting years, a total of 84 sites were completed that had either loss or gain in this Use Class floorspace. Year 2019/20 shows an increase of 5,700 m<sup>2\*</sup> in net floorspace, whilst 2020/21 shows a decrease in 5,200 m<sup>2</sup>. The net change in floorspace over the two years was 500 m<sup>2</sup>.

Data shows a healthy pipeline with an expected 138,200 m<sup>2</sup> net increase of floorspace in approved developments, most of which will be delivered through new build schemes, mainly in the Vauxhall Nine Elms Battersea (VNEB) Opportunity Area, the Thames Policy area and the Town Centres. Also contributing to the pipeline, it is expected that 8,200 m<sup>2</sup> will be delivered through potential applications, which are subject to legal agreement. Office uses will see a net increase of 206,900 m<sup>2</sup> whilst Storage and Distribution floorspace will decrease in approximately 48,200 m<sup>2</sup>, mostly resulting from the strategic redevelopment of the VNEB Opportunity Area. Light Industrial and Industrial will account for a further reduction of 14,600 m<sup>2</sup>, and Research and Development uses will increase in a net 2,300 m<sup>2</sup>.

#### **Retail Use Classes**

In the last two years, a total of 133 sites were completed that had either a loss or gain in Retail Use Class. Overall, 5,800 m<sup>2</sup> of retail floorspace was lost. However, the data shows that there is a 77,400 m<sup>2</sup> net increase in retail floorspace for approved developments in the pipeline, most of which will be delivered in Battersea Power Station.

#### Non-Residential Institution, Assembly and Leisure Use Classes

In the last two years, a total of 84 sites were completed that had either a loss or gain in this Use Class. Overall, 5,100 m<sup>2</sup> of floorspace was gained. The data shows a healthy pipeline with an increase of 94,300 m<sup>2</sup> in approved developments, most of which will be delivered in Battersea Power Station. The use that will see the highest net increase in floorspace is Education and training, whilst the losses will mainly affect vacant sites.

\*Floorspace figures rounded to nearest 100.

## Business and Service, General Industrial and Storage or distribution Use Classes

 Table 1.1 Completions and Pipeline by Application Type

					of Sites <sup>*</sup> w in Floorsp		Change in Floorspace (m <sup>2</sup> )			
Status	Туре			Sites with Gain wi	Sites ith Loss	Total <sup>†</sup>	Gain	Loss	Net	
			Occupied	8	27	30	1,031	10,362	-9,331	
			Not Occupied	16	9	20	22,807	7,753	15,054	
	20/	19/20	Permission	23	27	40	23,779	12,435	11,344	
	20	13/20	Certificate of Lawful Development	1	0	1	59	0	59	
su			Prior Approval	0	9	9	0	5,680	-5,680	
Completions			Total	24	36	50	23,838	18,115	5,723	
ple			Occupied	0	1	1	0	2,365	-2,365	
u u	2020/21		Not Occupied	22	19	33	3,776	6,599	-2,823	
ŭ			Permission	22	16	30	3,776	6,763	-2,987	
			Certificate of Lawful Development	0	0	0	0	0	0	
			Prior Approval	0	4	4	0	2,201	-2,201	
			Total	22	20	34	3,776	8,964	-5,188	
	Total			46	56	84	27,614	27,079	535	
			Permission	42	30	56	86,972	79,001	7,971	
	Under		Certificate of Lawful Development	0	0	0	0	0	0	
		Construction	Prior Approval	1	4	4	174	5,815	-5,641	
			Total	43	34	60	87,146	84,816	2,330	
	Approved		Permission – Full	84	73	136	95,897	31,623	64,273	
Pipeline			Permission – Outline	7	1	8	115,029	32,314	82,715	
oeli		Not Started	Certificate of Lawful Development	0	1	1	0	50	-50	
Pip			Prior Approval	1	43	44	197	11,295	-11,098	
			Total	92	118	189	211,123	75,282	135,840	
		Total		135	152	249	298,269	160,098	138,170	
	Potential	Not Started	Subject to Legal Agreement	6	4	8	12,976	4,760	8,216	
	Fotential	Not Started	Total	6	4	8	12,976	4,760	8,216	
	Total			141	156	257	311,245	164,858	146,386	

<sup>\*</sup> Individual phases of large sites are counted as separate sites

<sup>†</sup> Total number of sites does not equal the sum of gains and losses as some schemes include both a gain and loss of commercial floorspace

## Table 1.2 Completions and Pipeline by Development Type

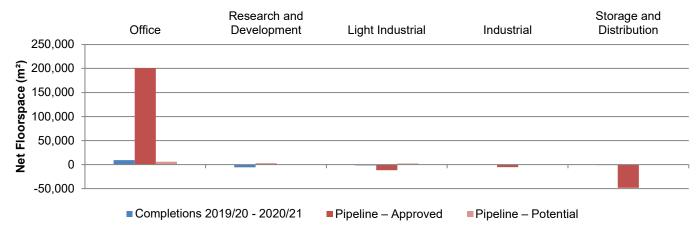
Status		Development		of Sites wi in Floorsp		Change in Floorspace (m²)					
			Туре	Sites with Gain wi	Sites ith Loss	Total	Gain	%	Loss	%	Net
			New Build	5	8	10	18,739	79%	3,169	17%	15,570
			Extension	4	1	4	1,360	6%	10	0%	1,350
		2019/20	Change of Use	8	20	24	2,127	9%	8,462	47%	-6,335
		2019/20	Conversion	0	1	1	0	0%	5,684	31%	-5,684
su			Mix	7	6	11	1,612	7%	790	4%	822
Completions			Total	24	36	50	23,838	86%	18,115	67%	5,723
ple			New Build	6	7	11	903	4%	4,910	27%	-4,007
E			Extension	1	1	2	282	1%	124	1%	158
Ŭ		2020/21	Change of Use	7	9	12	911	4%	3,636	20%	-2,725
			Conversion	3	0	3	189	1%	0	0%	189
			Mix	5	3	6	1,491	6%	294	2%	1,197
Total				22	20	34	3,776	14%	8,964	33%	-5,188
	Total			46	56	84	27,614	100%	27,079	100%	535
			New Build	26	20	38	80,701	93%	75,454	89%	5,247
		Under Construction	Extension	4	1	4	415	0%	14	0%	401
		Under Construction	Mix	9 4	9 4	11 7	4,001 2,029	5% 2%	7,309 2,039	9% 2%	-3,308 -10
			Total	4	34	/ 60	<u>2,029</u> <b>87,146</b>	2% 100%	2,039 84,816	∠% 100%	2,330
			New Build	43	33	60 67	87,062	91%	26,659	84%	60,402
	ed		Extension	7	2	7	1,804	2%	20,039	1%	1,433
	ò	Permission – Full	Change of Use	23	24	42	5,812	6%	2,700	9%	3,112
<sup>c</sup>	Approved		Mix	12	14	20	1,219	1%	1,893	6%	-674
Pipeline	₹		Total	84	73	136	95,897	100%	31,623	100%	64,273
be		Permission –	New Build	7	1	8	115,029	100%	32,314	100%	82,715
Ā		Outline	Total	7	1	8	115,029	100%	32,314	100%	82,715
		Prior Approval /	Change of Use	1	44	45	197	100%	11,345	100%	-11,148
		Certificate of Lawful	Total	1	44	45	197	100%	11,345	100%	-11,148
		Total		135	152	249	298,269	96%	160,098	97%	138,170
	ial	Subject to Legal	New Build	6	4	8	12,976	100%	4,760	100%	8,216
	ent	Agreement	Total	6	4	8	12,976	100%	4,760	100%	8,216
	Potential	Total		6	4	8	12,976	4%	4,760	3%	8,216
	Total			141	156	257	311,245	100%	164,858	100%	146,386

## Business and Service, General Industrial and Storage or distribution Use Classes Table 1.3 Net Completions and Pipeline by Use Class and Application Type

Status			Office		earch and elopment	Light	t Industrial	In	dustrial		rage and tribution		Total	
Status	itus		Sites	Floorspace (m <sup>2</sup> )	Sites	Floorspace (m <sup>2</sup> )	Sites	Floorspace (m <sup>2</sup> )	Sites	Floorspace (m <sup>2</sup> )	Sites	Floorspace (m <sup>2</sup> )	Sites <sup>‡</sup>	Floorspace (m <sup>2</sup> )
ons		2019/20	35	12,608	1	-5,684	6	-1,463	3	-378	8	640	50	5,723
Completions	2020/21		26	-3,493	0	0	4	-275	3	309	7	-1,729	34	-5,188
Col	Total		61	9,115	1	-5,684	10	-1,738	6	-69	15	-1,089	84	535
		Under Construction	46	40,050	1	405	9	-23,812	6	-2,634	14	-11,679	60	2,330
	8	Permission – Full	93	56,949	2	1,887	24	12,234	16	-2,626	32	-4,171	136	64,273
	ve	Permission – Outline	7	115,029	0	0	0	0	0	0	1	-32,314	8	82,715
Pipeline	Approved	Prior Approval / Certificate of Lawful Development	44	-11,068	0	0	0	0	0	0	1	-80	45	-11,148
pel		Total	190	200,960	3	2,292	33	-11,578	22	-5,260	48	-48,244	249	138,170
Pi	Potential	Subject to Legal Agreement	8	5,949	0	0	1	2,267	0	0	0	0	8	8,216
	Pot	Total	8	5,949	0	0	1	2,267	0	0	0	0	8	8,216
	Total		198	206,909	3	2,292	34	-9,311	22	-5,260	48	-48,244	257	146,386

<sup>\*</sup> Total sites does not equal sum of sites by use class as some sites have more than one use class

#### Figure 1 Completions and Approved and Potential Pipeline

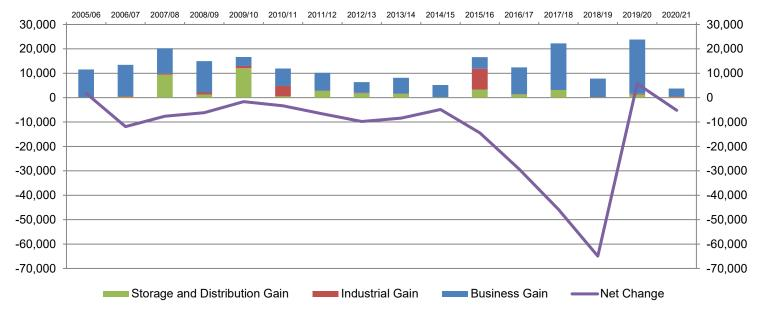


## Business and Service, General Industrial and Storage or distribution Use Classes

Table 1.4 Completion Gains by Use Class over Time

Year	Business		Industrial		Storage and Distribution		Gain		Loss		Net Floorspace
Tear	Sites	Floorspace (m <sup>2</sup> )	Sites	Floorspace (m <sup>2</sup> )	Sites	Floorspace (m <sup>2</sup> )	Sites	Floorspace (m <sup>2</sup> )	Sites	Floorspace (m <sup>2</sup> )	(m <sup>2</sup> )
2005/06	17	11,542	0	0	1	41	18	11,583	37	9,816	1,767
2006/07	26	12,912	1	317	3	253	29	13,482	53	25,333	-11,851
2007/08	23	10,333	3	468	4	9,385	28	20,186	46	27,769	-7,583
2008/09	22	12,862	2	823	2	1,259	23	14,944	50	21,124	-6,180
2009/10	11	3,626	3	924	1	12,098	13	16,648	35	18,298	-1,650
2010/11	17	7,095	2	4,274	3	548	20	11,917	43	15,252	-3,335
2011/12	18	7,319	1	140	1	2,741	19	10,200	51	16,797	-6,597
2012/13	16	4,403	1	218	3	1,749	20	6,370	35	16,151	-9,781
2013/14	21	6,425	1	116	3	1,568	21	8,109	41	16,475	-8,366
2014/15	9	5,004	0	0	5	196	12	12,347	33	17,202	-4,855
2015/16	22	4,744	3	8,558	11	3,309	36	20,956	69	35,387	-14,431
2016/17	22	10,921	1	136	3	1,325	26	12,382	77	41,631	-29,249
2017/18	22	19,060	1	43	7	3,121	30	22,224	60	68,244	-45,820
2018/19	23	7,534	2	143	1	149	26	7,826	49	72,734	-64,908
2019/20	21	22,276	1	336	2	1,226	24	23,838	36	18,115	5,723
2020/21	20	3,217	2	330	2	229	22	3,776	20	8,964	-5,188

#### Figure 2 Completion Gains and Net Change over Time



## Business and Service, General Industrial and Storage or distribution Use Classes Table 1.5a Net Completions in 2019/20 by Use Class and Location

Area		Offices	Research and Development	Light Industrial	Industrial	Storage and Distribution	Total
	Sites	9	0	0	0	0	9
Thames Policy Area	Floorspace (m <sup>2</sup> )	-2,354	0	0	0	0	-2,354
Strategic Industrial	Sites	1	0	0	0	0	1
Locations	Floorspace (m <sup>2</sup> )	1,148	0	0	0	0	1,148
Locally Significant	Sites	1	0	1	0	2	4
Industrial Areas	Floorspace (m <sup>2</sup> )	-545	0	161	0	1,216	832
	Sites	7	0	0	0	0	7
Focal Points	Floorspace (m <sup>2</sup> )	-1,507	0	0	0	0	-1,507
Economic Use	Sites	0	0	0	0	0	0
Intensification Area	Floorspace (m <sup>2</sup> )	0	0	0	0	0	0
Employment Protection	Sites	3	0	0	0	0	3
Area	Floorspace (m <sup>2</sup> )	-926	0	0	0	0	-926
Vauxhall, Nine Elms,	Sites	4	0	0	0	0	4
Battersea Opportunity Area	Floorspace (m <sup>2</sup> )	18,986	0	0	0	0	18,986
_	Sites	7	1	0	1	0	9
Town Centres	Floorspace (m <sup>2</sup> )	-2,307	-5,684	0	124	0	-7,867
	Sites	0	0	0	0	0	0
Local Centres	Floorspace (m <sup>2</sup> )	0	0	0	0	0	0
	Sites	12	0	5	2	6	22
Rest of Borough	Floorspace (m <sup>2</sup> )	-260	0	-1,624	-502	-576	-2,962
2	Sites	35	1	6	3	8	50
Total <sup>§</sup>	Floorspace (m <sup>2</sup> )	12,608	-5,684	-1,463	-378	640	5,723

<sup>§</sup> Total may be less tha.n the sum of applications and floorspace for each policy area, as some policy areas overlap (see map in Appendix A).

## Business and Service, General Industrial and Storage or distribution Use Classes Table 1.5b Net Completions in 2020/21 by Use Class and Location

Area		Offices	Research and Development	Light Industrial	Industrial	Storage and Distribution	Total
	Sites	7	0	0	0	2	7
Thames Policy Area	Floorspace (m <sup>2</sup> )	-189	0	0	0	-1,330	-1,519
Strategic Industrial	Sites	0	0	1	1	1	1
Locations	Floorspace (m <sup>2</sup> )	0	0	48	48	47	143
Locally Significant	Sites	0	0	0	1	0	1
Industrial Areas	Floorspace (m <sup>2</sup> )	0	0	0	282	0	282
	Sites	4	0	0	0	1	4
Focal Points	Floorspace (m <sup>2</sup> )	-224	0	0	0	-1,512	-1,736
Economic Use	Sites	0	0	0	0	0	0
Intensification Area	Floorspace (m <sup>2</sup> )	0	0	0	0	0	0
Employment Protection	Sites	1	0	0	0	0	1
Area	Floorspace (m <sup>2</sup> )	330	0	0	0	0	330
Vauxhall, Nine Elms,	Sites	3	0	0	0	1	3
Battersea Opportunity Area	Floorspace (m <sup>2</sup> )	-111	0	0	0	182	71
	Sites	8	0	1	0	1	10
Town Centres	Floorspace (m <sup>2</sup> )	-1,055	0	-29	0	-164	-1,248
	Sites	2	0	0	0	0	2
Local Centres	Floorspace (m <sup>2</sup> )	388	0	0	0	0	388
	Sites	7	0	2	1	3	11
Rest of Borough	Floorspace (m <sup>2</sup> )	-2,703	0	-294	-21	-282	-3,300
5	Sites	26	0	4	3	7	34
Total <sup>§</sup>	Floorspace (m <sup>2</sup> )	-3,493	0	-275	309	-1,729	-5,188

<sup>§</sup> Total may be less than the sum of applications and floorspace for each policy area, as some policy areas overlap

## Business and Service, General Industrial and Storage or distribution Use Classes

 Table 1.5c Net Under construction by Use Class and Location

Area		Offices	Research and Development	Light Industrial	Industrial	Storage and Distribution	Total
	Sites	14	0	0	2	2	15
Thames Policy Area	Floorspace (m <sup>2</sup> )	64,091	0	0	-1,707	-1,343	61,041
Strategic Industrial	Sites	1	0	0	0	1	2
Locations	Floorspace (m <sup>2</sup> )	208	0	0	0	-360	-152
Locally Significant	Sites	0	0	3	1	2	2
Industrial Areas	Floorspace (m <sup>2</sup> )	0	0	2,774	-580	-543	1,651
	Sites	13	0	0	3	3	15
Focal Points	Floorspace (m <sup>2</sup> )	35,039	0	0	-2,264	-1,168	31,607
Economic Use	Sites	0	0	0	0	0	0
Intensification Area	Floorspace (m <sup>2</sup> )	0	0	0	0	0	0
Employment Protection	Sites	4	0	1	0	0	4
Area	Floorspace (m <sup>2</sup> )	-4,431	0	-603	0	0	-5,034
Vauxhall, Nine Elms,	Sites	7	1	1	0	3	9
Battersea Opportunity Area	Floorspace (m <sup>2</sup> )	40,672	405	-1,791	0	-9,065	30,221
	Sites	9	0	2	1	2	12
Town Centres	Floorspace (m <sup>2</sup> )	61,573	0	-22,762	212	-29	38,994
	Sites	0	0	0	0	0	0
Local Centres	Floorspace (m <sup>2</sup> )	0	0	0	0	0	0
	Sites	13	0	2	1	4	18
Rest of Borough	Floorspace (m <sup>2</sup> )	1,885	0	-1,430	-2	-874	-421
	Sites	46	1	9	6	14	60
Total <sup>§</sup>	Floorspace (m <sup>2</sup> )	40,050	405	-23,812	-2,634	-11,679	2,330

<sup>§</sup> Total may be less than the sum of applications and floorspace for each policy area, as some policy areas overlap

## Business and Service, General Industrial and Storage or distribution Use Classes

Table 1.5d Net Pipeline by Use Class and Location

Area		Offices	Research and Development	Light Industrial	Industrial	Storage and Distribution	Total
	Sites	67	0	0	6	4	70
Thames Policy Area	Floorspace (m <sup>2</sup> )	221,184	0	0	-5,121	-2,356	153,616
Strategic Industrial	Sites	4	0	6	0	5	10
Locations	Floorspace (m <sup>2</sup> )	9,430	0	1,316	0	-354	10,808
Locally Significant	Sites	6	0	12	3	9	12
Industrial Areas	Floorspace (m <sup>2</sup> )	3,247	0	5,619	-1,740	238	8,218
	Sites	56	0	0	9	5	60
Focal Points	Floorspace (m <sup>2</sup> )	121,570	0	0	-6,792	-2,181	117,125
Economic Use	Sites	3	2	3	1	1	3
Intensification Area	Floorspace (m <sup>2</sup> )	6,965	1,887	12,922	-621	-575	20,578
Employment Protection	Sites	11	0	1	0	1	12
Area	Floorspace (m <sup>2</sup> )	-2,759	0	-603	0	-25	-3,387
Vauxhall, Nine Elms,	Sites	31	1	6	3	9	40
Battersea Opportunity Area	Floorspace (m <sup>2</sup> )	191,678	405	-629	-962	-44,223	146,269
<b>T</b>	Sites	27	0	3	2	6	36
Town Centres	Floorspace (m <sup>2</sup> )	148,405	0	-22,733	-329	-111	125,232
	Sites	5	0	0	0	1	6
Local Centres	Floorspace (m <sup>2</sup> )	-94	0	0	0	-25	-119
	Sites	60	0	8	8	16	89
Rest of Borough	Floorspace (m <sup>2</sup> )	2,171	0	-4,041	-352	-1,081	-3,303
\$	Sites	198	3	34	22	48	257
Total <sup>§</sup>	Floorspace (m <sup>2</sup> )	206,909	2,292	-9,311	-5,260	-48,244	146,386

<sup>§</sup> Total may be less than the sum of applications and floorspace for each policy area, as some policy areas overlap

Business and Service, General Industrial and Storage or distribution Use Classes Table 1.6ai Completions 2019/20: Net Loss of Commercial Floorspace to Residential Use<sup>\*\*</sup> by Location

Area		Offices	Research and Development	Light Industrial	Industrial	Storage and Distribution	Total
	Sites	2	0	0	0	0	2
Thames Policy Area	Floorspace (m <sup>2</sup> )	-1,005	0	0	0	0	-1,005
Strategic Industrial	Sites	0	0	0	0	0	0
Locations	Floorspace (m <sup>2</sup> )	0	0	0	0	0	0
Locally Significant	Sites	1	0	0	0	0	1
Industrial Areas	Floorspace (m <sup>2</sup> )	-545	0	0	0	0	-545
	Sites	1	0	0	0	0	1
Focal Points	Floorspace (m <sup>2</sup> )	-172	0	0	0	0	-172
Economic Use	Sites	0	0	0	0	0	0
Intensification Area	Floorspace (m <sup>2</sup> )	0	0	0	0	0	0
Employment Protection	Sites	0	0	0	0	0	0
Area	Floorspace (m <sup>2</sup> )	0	0	0	0	0	0
Vauxhall, Nine Elms,	Sites	0	0	0	0	0	0
Battersea Opportunity Area	Floorspace (m <sup>2</sup> )	0	0	0	0	0	0
	Sites	3	0	0	0	0	3
Town Centres	Floorspace (m <sup>2</sup> )	-3,980	0	0	0	0	-3,980
	Sites	0	0	0	0	0	0
Local Centres	Floorspace (m <sup>2</sup> )	0	0	0	0	0	0
	Sites	8	0	2	1	4	15
Rest of Borough	Floorspace (m <sup>2</sup> )	-610	0	-342	-220	-281	-1,453
	Sites	14	0	2	1	4	21
Total	Floorspace (m <sup>2</sup> )	-6,140	0	-342	-220	-281	-6,983

<sup>\*\*</sup> This comprises all sites where there is a net loss in any Business and Service, General Industrial and Storage or distribution class use floorspace and a gain of residential floorspace

## Business and Service, General Industrial and Storage or distribution Use Classes

 Table 1.6aii Completions 2020/21: Net Loss of Commercial Floorspace to Residential Use<sup>\*\*</sup> by Location

Area		Offices	Research and Development	Light Industrial	Industrial	Storage and Distribution	Total
	Sites	3	0	0	0	1	3
Thames Policy Area	Floorspace (m <sup>2</sup> )	-377	0	0	0	-1,512	-1,889
Strategic Industrial	Sites	0	0	0	0	0	0
Locations	Floorspace (m <sup>2</sup> )	0	0	0	0	0	0
Locally Significant	Sites	0	0	0	0	0	0
Industrial Areas	Floorspace (m <sup>2</sup> )	0	0	0	0	0	0
	Sites	2	0	0	0	1	2
Focal Points	Floorspace (m <sup>2</sup> )	-259	0	0	0	-1,512	-1,771
Economic Use	Sites	0	0	0	0	0	0
Intensification Area	Floorspace (m <sup>2</sup> )	0	0	0	0	0	0
Employment Protection	Sites	0	0	0	0	0	0
Area	Floorspace (m <sup>2</sup> )	0	0	0	0	0	0
Vauxhall, Nine Elms,	Sites	0	0	0	0	0	0
Battersea Opportunity Area	Floorspace (m <sup>2</sup> )	0	0	0	0	0	0
	Sites	2	0	1	0	0	3
Town Centres	Floorspace (m <sup>2</sup> )	-1,669	0	-29	0	0	-1,698
	Sites	0	0	0	0	0	0
Local Centres	Floorspace (m <sup>2</sup> )	0	0	0	0	0	0
	Sites	0	0	0	1	3	4
Rest of Borough	Floorspace (m <sup>2</sup> )	0	0	0	-21	-282	-303
	Sites	5	0	1	1	4	10
Total	Floorspace (m <sup>2</sup> )	-2,046	0	-29	-21	-1,794	-3,890

<sup>\*\*</sup> This comprises all sites where there is a net loss in any Business and Service, General Industrial and Storage or distribution class use floorspace and a gain of residential floorspace

## Business and Service, General Industrial and Storage or distribution Use Classes Table 1.6b Under Construction Net Loss of Commercial Floorspace to Residential Use by Location

Area		Offices	Research and Development	Light Industrial	Industrial	Storage and Distribution	Total
	Sites	3	0	0	0	1	3
Thames Policy Area	Floorspace (m <sup>2</sup> )	-5,024	0	0	0	-97	-5,121
Strategic Industrial	Sites	0	0	0	0	0	0
Locations	Floorspace (m <sup>2</sup> )	0	0	0	0	0	0
Locally Significant	Sites	0	0	0	0	0	0
Industrial Areas	Floorspace (m <sup>2</sup> )	0	0	0	0	0	0
	Sites	3	0	0	0	1	3
Focal Points	Floorspace (m <sup>2</sup> )	-29,614	0	0	0	-97	-29,711
Economic Use	Sites	0	0	0	0	0	0
Intensification Area	Floorspace (m <sup>2</sup> )	0	0	0	0	0	0
Employment Protection	Sites	2	0	0	0	0	2
Area	Floorspace (m <sup>2</sup> )	-5,443	0	0	0	0	-5,443
Vauxhall, Nine Elms,	Sites	2	1	1	0	1	2
Battersea Opportunity Area	Floorspace (m <sup>2</sup> )	-24,984	405	-1,791	0	-2,171	-28,541
	Sites	3	0	1	1	1	5
Town Centres	Floorspace (m <sup>2</sup> )	-2,750	0	-22,859	212	-15	-25,412
	Sites	0	0	0	0	0	0
Local Centres	Floorspace (m <sup>2</sup> )	0	0	0	0	0	0
	Sites	4	0	2	0	1	7
Rest of Borough	Floorspace (m <sup>2</sup> )	-1,315	0	-1,430	0	-35	-2,780
	Sites	13	1	4	1	4	18
Total	Floorspace (m <sup>2</sup> )	-38,717	405	-26,080	212	-2,318	-66,498

Business and Service, General Industrial and Storage or distribution Use Classes Table 1.6c Not Started Net Losses of Commercial Floorspace to Residential Use with Full Planning Permission by Location

Area		Offices	Research and Development	Light Industrial	Industrial	Storage and Distribution	Total
	Sites	1	0	0	0	0	1
Thames Policy Area	Floorspace (m <sup>2</sup> )	-99	0	0	0	0	-99
Strategic Industrial	Sites	0	0	0	0	0	0
Locations	Floorspace (m <sup>2</sup> )	0	0	0	0	0	0
Locally Significant	Sites	0	0	0	0	0	0
Industrial Areas	Floorspace (m <sup>2</sup> )	0	0	0	0	0	0
	Sites	0	0	0	0	0	0
Focal Points	Floorspace (m <sup>2</sup> )	0	0	0	0	0	0
Economic Use	Sites	0	0	0	0	0	0
Intensification Area	Floorspace (m <sup>2</sup> )	0	0	0	0	0	0
Employment Protection	Sites	0	0	0	0	1	1
Area	Floorspace (m <sup>2</sup> )	0	0	0	0	-25	-25
Vauxhall, Nine Elms,	Sites	0	0	0	0	0	0
Battersea Opportunity Area	Floorspace (m <sup>2</sup> )	0	0	0	0	0	0
	Sites	1	0	0	1	1	3
Town Centres	Floorspace (m <sup>2</sup> )	-609	0	0	-541	-69	-1,219
	Sites	3	0	0	0	1	4
Local Centres	Floorspace (m <sup>2</sup> )	-241	0	0	0	-25	-266
	Sites	12	0	5	6	4	26
Rest of Borough	Floorspace (m <sup>2</sup> )	-1,520	0	-1,192	-638	-343	-3,693
	Sites	17	0	5	7	6	34
Total	Floorspace (m <sup>2</sup> )	-2,469	0	-1,192	-1,179	-437	-5,277

## Business and Service, General Industrial and Storage or distribution Use Classes Table 1.7a Details of Applications Completed in 2019/20 with Net Losses of Office Floorspace in Town Centres

Application	Address	Summary Description of Development	Town Centre	Permission Type	Net B1a Floorspace (m <sup>2</sup> )
2016/2182	Jessica House, Red Lion Square	Prior Approval for CoU from B1 to C3 @ 61 units comprising 30 x 1 s/f, 19 x 1 b/f and 12 x 2 b/f.	Wandsworth Town Centre	Prior Approval	-3,723
2017/0406	rear of, 135 Mitcham Road	CoU from B1 to C3 @ 1 x 1 b/f + extn.	Tooting Town Centre	Full	-40
2013/3785	Centre Square 1-9, 1 Hardwicks Square	Prior Approval for CoU from B1 to C3 2 x 2 b/f.	Wandsworth Town Centre	Prior Approval	-217
Total					-3,980

## Business and Service, General Industrial and Storage or distribution Use Classes

## Table 1.7b Details of Applications Completed in 2020/21 with Net Losses of Office Floorspace in Town Centres

Application	Address	Summary Description of Development	Town Centre	Permission Type	Net B1a Floorspace (m <sup>2</sup> )
2016/7075	7-11 St Johns Hill	Prior approval for coU from B1a to C3 (1st-4th fl) @ 32 x 1 b/f and 3 x 2 b/f.	Clapham Junction Town Centre	Prior Approval	-1,446
2019/2541	1 Lavender Sweep	Prior Approval for CoU from B1a to C3 @ 1 x 5 b/h	Clapham Junction Town Centre	Prior Approval	-223
2020/1927	111-115 Putney High Street	CoU from current B1a implemented under 2019/1474 and completed to flexible A1/2/3/B1/D1/D2	Putney Town Centre	Full	-317
2019/3731	Unit 2 Tileman House, 133 Upper Richmond Road	CoU from vacant B1a to flexible A1/2/3/4/B1a/D1/2	Putney Town Centre	Full	-406
Total					-2,392

## Business and Service, General Industrial and Storage or distribution Use Classes Table 1.8 Net Pipeline by Location and Application Type

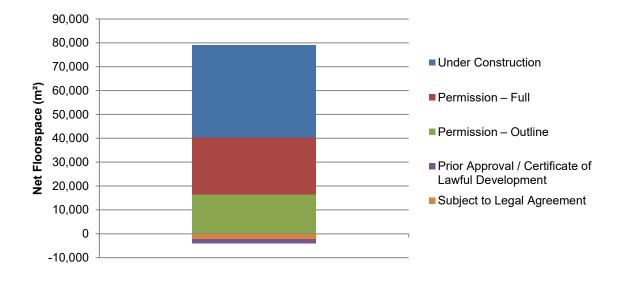
Area		Under Construction	Permission – Full	Permission – Outline	Prior Approval / Certificate of Lawful Development	Pending Legal Agreement	Total
Thames Policy Area	Sites	15	21	2	31	1	70
Thanles Folicy Area	Floorspace (m <sup>2</sup> )	61,041	14,689	87,387	-10,087	586	153,616
Strategic Industrial	Sites	2	8	0	0	0	10
Locations	Floorspace (m <sup>2</sup> )	-152	10,960	0	0	0	10,808
Locally Significant	Sites	2	10	0	0	0	12
Industrial Areas	Floorspace (m <sup>2</sup> )	1,651	6,567	0	0	0	8,218
Focal Points	Sites	15	13	2	30	0	60
rocal Points	Floorspace (m <sup>2</sup> )	31,607	7,684	87,387	-9,553	0	117,125
Economic Use	Sites	0	2	0	0	1	3
Intensification Area	Floorspace (m <sup>2</sup> )	0	13,233	0	0	7,345	20,578
Employment Protection	Sites	4	8	0	0	0	12
Area	Floorspace (m <sup>2</sup> )	-5,034	1,647	0	0	0	-3,387
Vauxhall, Nine Elms, Battersea Opportunity	Sites	9	23	8	0	0	40
Area	Floorspace (m <sup>2</sup> )	30,221	33,333	82,715	0	0	146,269
Town Centres	Sites	12	18	2	3	1	36
Town Centres	Floorspace (m <sup>2</sup> )	38,994	-677	87,387	-415	-57	125,232
Local Centres	Sites	0	4	0	2	0	6
Local Centres	Floorspace (m <sup>2</sup> )	0	-266	0	147	0	-119
Post of Borough	Sites	18	57	0	9	5	89
Rest of Borough	Floorspace (m <sup>2</sup> )	-421	-2,431	0	-793	342	-3,303
Total	Sites	60	136	8	45	8	257
TUTAT	Floorspace (m <sup>2</sup> )	2,330	64,273	82,715	-11,148	8,216	146,386

## Retail Use Classes

## Table 2.1 Completions and Pipeline by Application Type

				r of Sites w e in Floors		Change in Floorspace (m <sup>2</sup> )			
Status			Sites with Gain v	Sites vith Loss	Total	Gain	Loss	Net	
tion		2019/20	52	73	69	8,887	14,145	-5,258	
Completion s		2020/21	46	55	64	8,384	8,950	-566	
Con	Total		98	128	133	17,271	23,095	-5,824	
		Under Construction	89	73	106	75,928	37,309	38,619	
	þŝ	Permission – Full	124	120	162	63,489	39,403	24,086	
	Ň	Permission – Outline	9	0	9	16,356	0	16,356	
Pipeline	0	Prior Approval / Certificate of Lawful Development	10	26	22	787	2,476	-1,689	
Jeli		Total	232	219	299	156,560	79,188	77,372	
Pij	ntial	Subject to Legal Agreement	8	5	12	5,119	7,379	-2,260	
	Potentia	Total	8	5	12	5,119	7,379	-2,260	
	Total		240	224	311	161,679	86,567	75,112	

Figure 3 Pipeline by Application Type and Status



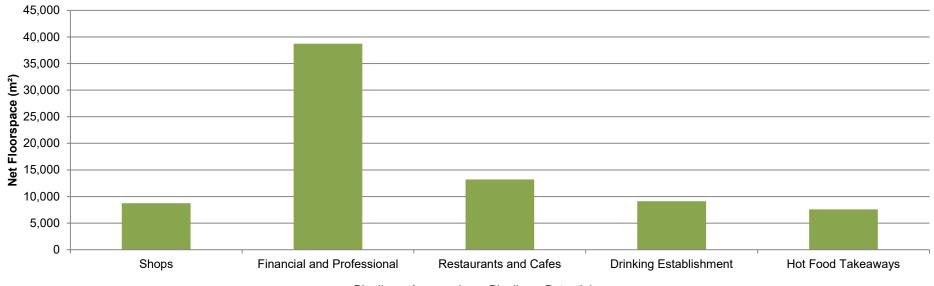
## Retail Use Classes

Table 2.2 Net Completions and Pipeline by Use Class, Development Status and Location\*

				S	hops		ncial and fessional		urants and Cafes		rinking lishments		ot Food (eaways		
				Sites	Floorspace (m <sup>2</sup> )										
			Town Centre	16	-3,267	5	-55	7	-84	3	-50	1	58	18	-3,398
		2019/20	Local Centre	9	-329	2	-142	0	0	0	0	0	0	10	-471
su		2010/20	Rest of Borough	35	-1,505	10	156	15	214	6	-254	0	0	41	-1,389
Completions			Total	60	-5,101	17	-41	22	130	9	-304	1	58	69	-5,258
ple			Town Centre	17	-802	8	1,357	12	368	6	-135	5	164	18	952
E		2020/21	Local Centre	8	-16	4	5	1	-110	0	0	1	-28	9	-149
ŭ		2020/21	Rest of Borough	26	-570	12	-228	14	-319	7	-179	3	-73	37	-1,369
			Total	51	-1,388	24	1,134	27	-61	13	-314	9	63	64	-566
	Total	-		111	-6,489	41	1,093	49	69	22	-618	10	121	133	-5,824
			Town Centre	18	7,786	6	19,218	16	5,473	7	6,102	3	2,413	26	40,992
		Under	Local Centre	9	-393	3	-300	3	342	1	-352	0	0	12	-703
		Construction	Rest of Borough	49	-5,671	26	761	29	1,705	19	629	11	906	68	-1,670
			Total	76	1,722	35	19,679	48	7,520	27	6,379	14	3,319	106	38,619
			Town Centre	31	9,038	8	11,810	17	1,964	6	-792	6	1,154	45	23,174
		Permission –	Local Centre	9	-326	2	-142	2	-36	0	0	1	-138	8	-642
	-	Full	Rest of Borough	80	-5,194	39	3,263	42	1,072	19	1,315	6	1,098	109	1,554
	Approved		Total	120	3,518	49	14,931	61	3,000	25	523	13	2,114	162	24,086
	lo		Town Centre	1	3,341	1	3,341	3	1,069	3	1,069	3	1,071	3	9,891
e	dd	Permission –	Local Centre	0	0	0	0	0	0	0	0	0	0	0	0
lin	◄	Outline	Rest of Borough	6	1,414	5	1,160	6	1,574	5	1,159	5	1,158	6	6,465
Pipeline			Total	7	4,755	6	4,501	9	2,643	8	2,228	8	2,229	9	16,356
٩.		Prior	Town Centre	2	-108	1	-104	1	78	0	0	0	0	2	-134
		Approval /	Local Centre	4	-465	1	-94	0	0	0	0	1	-77	6	-636
		Certificate of	Rest of Borough	13	-712	3	-184	2	-23	0	0	0	0	14	-919
		Lawful	Total	19	-1,285	5	-382	3	55	0	0	1	-77	22	-1,689
		Total		222	8,710	95	38,729	121	13,218	60	9,130	36	7,585	299	77,372
	al	Subject to	Town Centre	1	-809	1	279	1	279	0	0	0	0	1	-251
	nti	-	Local Centre	0	0	0	0	0	0	0	0	0	0	0	0
	Potential	Legal	Rest of Borough	10	-2,816	4	201	5	656	0	0	3	-50	11	-2,009
	P	Agreement	Total	11	-3,625	5	480	6	935	0	0	3	-50	12	-2,260
	Total			233	5,085	100	39,209	127	14,153	60	9,130	39	7,535	311	75,112

\* Battersea Power Station has been included as a Town Centre for the purposes of the authority monitoring report; its exact boundaries will be determined once the development has been completed

## Figure 4 Pipeline by Use Class





## Retail Use Classes

## Table 2.3a Net Completions in 2019/20 by Use Class and Location

Area			Shops	Financial and Professional	Restaurants and Cafes	Drinking Establishments	Hot Food Takeaways	Total
		Sites	3	2	3	2	0	3
	Balham	Floorspace (m <sup>2</sup> )	-80	-181	171	100	0	10
	Battersea	Sites	0	0	0	0	0	0
		Floorspace (m <sup>2</sup> )	0	0	0	0	0	0
	Clapham	Sites	4	1	2	0	1	2
	Junction	Floorspace (m <sup>2</sup> )	-754	600	-174	0	58	-270
	_	Sites	5	1	1	0	0	7
Town Centres	Putney	Floorspace (m <sup>2</sup> )	-1,234	-150	69	0	0	-1,315
		Sites	2	0	0	0	0	2
	Tooting	Floorspace (m <sup>2</sup> )	-73	0	0	0	0	-73
		Sites	2	1	1	1	0	4
	Wandsworth	Floorspace (m <sup>2</sup> )	-1,126	-324	-150	-150	0	-1,750
		Sites	16	5	7	3	1	18
	Total	Floorspace (m <sup>2</sup> )	-3,267	-55	-84	-50	58	-3,398
		Sites	9	2	0	0	0	10
Local Centres		Floorspace (m <sup>2</sup> )	-329	-142	0	0	0	-471
		Sites	25	7	7	3	1	28
Total		Floorspace (m <sup>2</sup> )	-3,596	-197	-84	-50	58	-3,869

## Retail Use Classes

## Table 2.3b Net Completions in 2020/21 by Use Class and Location

Area			Shops	Financial and Professional	Restaurants and Cafes	Drinking Establishments	Hot Food Takeaways	Total
		Sites	4	1	1	1	0	5
	Balham	Floorspace (m <sup>2</sup> )	-192	-223	108	-121	0	-428
	Battersea	Sites	0	0	0	0	0	0
	Power Station	Floorspace (m <sup>2</sup> )	0	0	0	0	0	0
	Clapham	Sites	0	0	0	0	0	0
	Junction	Floorspace (m <sup>2</sup> )	0	0	0	0	0	0
		Sites	3	3	4	1	0	4
Town Centres	Putney	Floorspace (m <sup>2</sup> )	208	565	1	68	0	842
		Sites	5	0	3	0	2	5
	Tooting	Floorspace (m <sup>2</sup> )	-386	0	342	0	-26	-70
		Sites	5	4	4	4	3	4
	Wandsworth	Floorspace (m <sup>2</sup> )	-432	1,015	-83	-82	190	608
	<b>T</b> ( )	Sites	17	8	12	6	5	18
	Total	Floorspace (m <sup>2</sup> )	-802	1,357	368	-135	164	952
		Sites	8	4	1	0	1	9
Local Centres		Floorspace (m <sup>2</sup> )	-16	5	-110	0	-28	-149
		Sites	25	12	13	6	6	27
Total		Floorspace (m <sup>2</sup> )	-818	1,362	258	-135	136	803

## Retail Use Classes

## Table 2.3c Net Under Construction by Use Class and Location

Area			Shops	Financial and Professional	Restaurants and Cafes	Drinking Establishments	Hot Food Takeaways	Total
		Sites	3	0	1	0	0	3
	Balham	Floorspace (m <sup>2</sup> )	-375	0	130	0	0	-245
	Battersea	Sites	1	1	2	2	2	2
	Power Station	Floorspace (m <sup>2</sup> )	17,110	17,042	2,672	2,672	2,605	42,101
	Clapham	Sites	2	0	1	0	0	2
	Junction	Floorspace (m <sup>2</sup> )	-211	0	134	0	0	-77
		Sites	2	1	1	0	0	3
Town Centres	Putney	Floorspace (m <sup>2</sup> )	-69	-332	8	0	0	-393
		Sites	7	2	7	2	0	10
	Tooting	Floorspace (m <sup>2</sup> )	-4,477	107	301	1,390	0	-2,679
		Sites	3	2	4	3	1	6
	Wandsworth	Floorspace (m <sup>2</sup> )	-4,192	2,401	2,228	2,040	-192	2,285
		Sites	17	5	14	5	1	24
	Total	Floorspace (m <sup>2</sup> )	-9,324	2,176	2,801	3,430	-192	-1,109
		Sites	9	3	3	1	0	12
Local Centres		Floorspace (m <sup>2</sup> )	-393	-300	342	-352	0	-703
		Sites	26	8	17	6	1	36
Total		Floorspace (m <sup>2</sup> )	-9,717	1,876	3,143	3,078	-192	-1,812

## Retail Use Classes

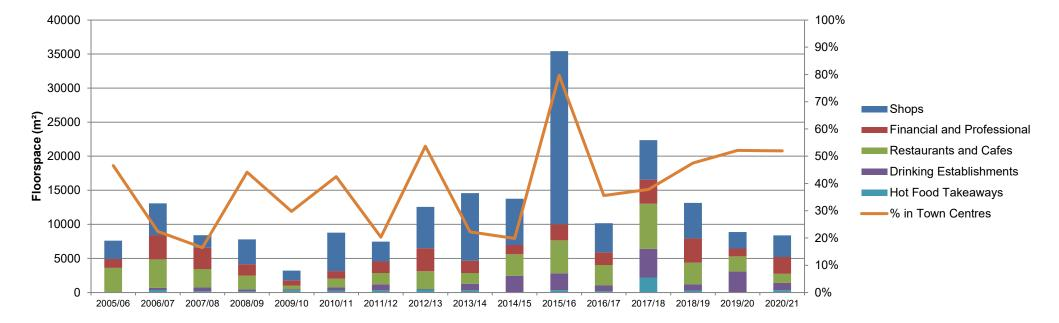
 Table 2.3d
 Net Pipeline by Use Class and Location

Area			Shops	Financial and Professional	Restaurants and Cafes	Drinking Establishments	Hot Food Takeaways	Total
		Sites	7	0	2	1	0	8
	Balham	Floorspace (m <sup>2</sup> )	-868	0	139	16	0	-713
	Battersea	Sites	3	3	6	6	6	7
	Power Station	Floorspace (m <sup>2</sup> )	32,417	32,348	5,073	5,072	5,007	79,917
	Clapham	Sites	7	1	5	0	0	9
	Junction	Floorspace (m <sup>2</sup> )	-859	-104	499	0	0	-464
		Sites	9	3	8	2	2	18
Town Centres	Putney	Floorspace (m <sup>2</sup> )	-2,984	-21	1,108	-1,431	-73	-3,401
		Sites	17	3	10	3	1	19
	Tooting	Floorspace (m <sup>2</sup> )	-4,682	204	265	669	-86	-3,630
		Sites	10	7	7	4	3	16
	Wandsworth	Floorspace (m <sup>2</sup> )	-3,776	2,117	1,779	2,053	-210	1,963
		Sites	50	14	32	10	6	70
	Total	Floorspace (m <sup>2</sup> )	-13,169	2,196	3,790	1,307	-369	-6,245
		Sites	22	6	5	1	2	26
Local Centres		Floorspace (m <sup>2</sup> )	-1,184	-536	306	-352	-215	-1,981
		Sites	72	20	37	11	8	96
Total		Floorspace (m <sup>2</sup> )	-14,353	1,660	4,096	955	-584	-8,226

## Retail Use Classes

## Table 2.4 Completion Gains in Town Centres by Use Class over Time

Use Class		Shops			nancial ar rofessiona	-	Restau	irants and	Cafes	Drinking	g Establis	hments	Hot Fo	ood Takea	ways		Total	
Floorspace (m²)	Total	In Town Centres	% in Town Centres	Total	In Town Centres	% in Town Centres	Total	In Town Centres	% in Town Centres	Total	In Town Centres	% in Town Centres	Total	In Town Centres	% in Town Centres	Total	In Town Centres	% in Town Centres
2005/06	2,669	1,352	51%	1,315	0	0%	3,583	2,187	61%	35	0	0%	0	0	0%	7,602	3,539	47%
2006/07	4,647	475	10%	3,559	1,220	34%	4,195	957	23%	286	146	51%	383	132	34%	13,070	2,930	22%
2007/08	1,828	454	25%	3,144	331	11%	2,700	505	19%	554	93	17%	184	0	0%	8,410	1,383	16%
2008/09	3,628	1,746	48%	1,671	403	24%	2,021	1,140	56%	255	0	0%	215	151	70%	7,790	3,440	44%
2009/10	1,413	247	17%	776	96	12%	570	370	65%	124	124	100%	324	118	36%	3,207	955	30%
2010/11	5,624	3,020	54%	1,121	101	9%	1,266	247	20%	468	241	51%	295	120	41%	8,774	3,729	43%
2011/12	2,929	503	17%	1,676	629	38%	1,677	247	15%	866	20	2%	323	117	36%	7,471	1,516	20%
2012/13	6,063	3,487	58%	3,378	1,195	35%	2,604	1,659	64%	74	0	0%	447	404	90%	12,566	6,745	54%
2013/14	9,909	1,938	20%	1,811	713	39%	1,579	435	28%	960	89	9%	323	72	22%	14,582	3,247	22%
2014/15	6,786	2,003	30%	1,379	168	12%	3,136	378	12%	2,443	168	7%	25	15	60%	13,769	2,732	20%
2015/16	25,408	22,389	88%	2,366	1,052	44%	4,851	2,956	61%	2,448	1,851	76%	358	0	0%	35,431	28,248	80%
2016/17	4,277	1,167	27%	1,844	575	31%	3,006	1,526	51%	833	248	30%	205	100	49%	10,165	3,616	36%
2017/18	5,791	2,079	36%	3,528	1,058	30%	6,635	2,882	43%	4,212	1,367	32%	2,193	1,073	49%	22,359	8,459	38%
2018/19	5,220	3,179	61%	3,550	2,675	75%	3,173	396	12%	906	0	0%	303	0	0%	13,152	6,250	48%
2019/20	2,432	949	39%	1,152	600	52%	2,231	882	40%	3,014	2,147	71%	58	58	100%	8,887	4,636	52%
2020/21	3,171	1,133	36%	2,464	1,955	79%	1,350	773	57%	1,062	260	24%	337	234	69%	8,384	4,355	52%



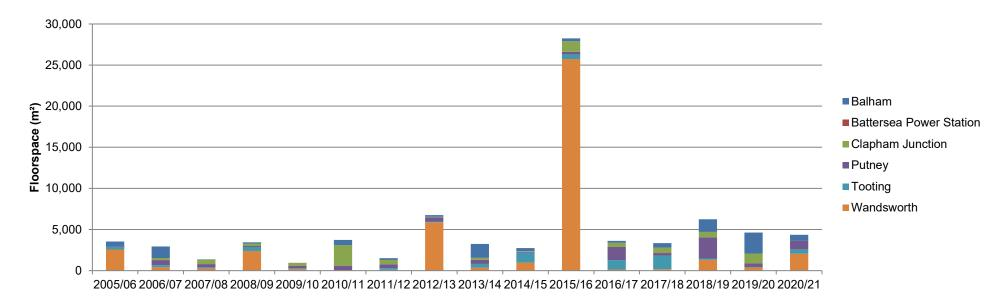
#### Figure 5 Total Completion Gains over Time and Percentage in Town Centres over Time

## **Retail Use Classes**

### Table 2.5 Completion Gains over Time by Town Centre

Year	Ba	lham		ea Power ation	Claphan	n Junction	Ρι	itney	То	oting	Wand	sworth	т	otal
i eai	Sites	Floorspace (m <sup>2</sup> )	Sites	Floorspace (m <sup>2</sup> )		Floorspace (m <sup>2</sup> )		Floorspace (m <sup>2</sup> )		Floorspace (m <sup>2</sup> )	Sites	Floorspace (m <sup>2</sup> )		Floorspace (m <sup>2</sup> )
2005/06	6	595	0	0	0	0	1	38	3	331	2	2,575	12	3,539
2006/07	7	1,400	0	0	4	250	5	614	3	266	2	400	21	2,930
2007/08	1	40	0	0	4	541	4	396	2	131	1	275	12	1,383
2008/09	3	163	0	0	3	283	2	111	7	495	6	2,388	21	3,440
2009/10	0	0	0	0	4	359	3	311	2	96	1	189	10	955
2010/11	2	613	0	0	4	2,509	4	523	0	0	1	84	11	3,729
2011/12	5	223	0	0	4	518	7	470	3	207	2	98	21	1,516
2012/13	2	184	0	0	1	77	4	507	1	100	5	5,877	13	6,745
2013/14	3	1,689	0	0	4	258	5	492	5	436	2	372	19	3,247
2014/15	1	380	0	0	1	65	1	110	2	1,215	3	962	8	2,732
2015/16	4	363	0	0	5	1,269	3	326	9	554	5	25,736	26	28,248
2016/17	4	230	0	0	5	504	7	1,605	6	1,141	1	136	23	3,616
2017/18	4	556	1	5,112	7	662	3	297	6	1,669	1	163	21	3,347
2018/19	4	1,539	0	0	6	659	7	2,574	2	152	2	1,326	21	6,250
2019/20	6	2,566	0	0	5	1,197	4	422	1	74	1	377	17	4,636
2020/21	3	745	0	0	0	0	4	1,033	5	521	4	2,056	16	4,355

#### Figure 6 Completion Gains over Time by Town Centre



## Retail Use Classes

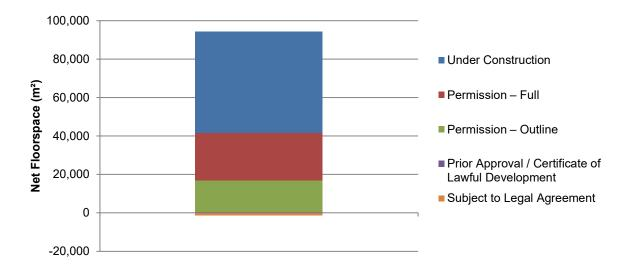
## Table 2.6 Net Completions and Pipeline by Town Centre

Status		-	nam Town Centre		rsea Power Station		apham tion Town		ney Town Centre		ting Town Centre		ndsworth vn Centre		Total
Status		Sites	Floorspace (m <sup>2</sup> )	Sites	Floorspace (m <sup>2</sup> )	Sitoe	Floorspace (m²)	Sites	Floorspace (m <sup>2</sup> )	Sites	Floorspace (m <sup>2</sup> )	Sitoe	Floorspace (m <sup>2</sup> )	Citoo	Floorspace (m <sup>2</sup> )
	2019/20	3	10	0	0	2	-270	7	-1,315	2	-73	4	-1,750	18	-3,398
Completions	2020/21	5	-428	0	0	0	0	4	842	5	-70	4	608	18	952
	Total	8	-418	0	0	2	-270	11	-473	7	-143	8	-1,142	36	-2,446
	Under Construction	3	-245	2	42,101	2	-77	3	-393	10	-2,679	6	2,285	24	-1,109
	Permission – Full	4	-438	2	27,925	6	-283	14	-2,757	9	-951	10	-322	43	-4,751
Pipeline	Permission – Outline	0	0	3	9,891	0	0	0	0	0	0	0	0	0	0
·	Prior Approval / Certificate of Lawful Development	1	-30	0	0	1	-104	0	0	0	0	0	0	2	-134
	Subject to Legal Agreement	0	0	0	0	0	0	1	-251	0	0	0	0	1	-251
	Total	8	-713	7	79,917	9	-464	18	-3,401	19	-3,630	16	1,963	70	-6,245

## Non-Residential Institution, Assembly and Leisure Use Classes Table 3.1 Completions and Pipeline by Application Type

				of Sites wi in Floorsp		Change in	n Floorspa	ce (m²)
Status			Sites with Gain w	Sites ith Loss	Total	Gain	Loss	Net
suc		2019/20	44	14	51	11,172	10,028	1,144
Completions		2020/21	30	5	33	5,692	1,733	3,959
Com	Total		74	19	84	16,864	11,761	5,103
		Under Construction	42	19	49	62,447	9,900	52,547
	pa	Permission – Full	74	29	89	41,240	16,433	24,807
	Š	Permission – Outline	8	0	8	16,594	0	16,594
Pipeline	Approved	Prior Approval / Certificate of Lawful Development	3	1	2	424	69	355
pel		Total	127	49	148	120,705	26,402	94,303
Pi	Potential	Subject to Legal Agreement	6	4	10	6,015	7,401	-1,386
	Pote	Total	6	4	10	6,015	7,401	-1,386
	Total		133	53	158	126,720	33,803	92,917

#### Figure 7 Pipeline by Application Type and Status



Non-Residential Institution, Assembly and Leisure Use Classes Table 3.2 Net Completions and Pipeline by Use Class, Development Status and Location

Status				Non-Reside	ntial Institutions	Assembly	y and Leisure		Total
				Sites	Floorspace (m²)	Sites	Floorspace (m <sup>2</sup> )	Sites	Floorspace (m <sup>2</sup> )
			Town Centre	8	-7,040	6	1,462	13	-5,578
		2019/20	Local Centre	2	26	1	64	3	90
su		2019/20	Rest of Borough	26	2,711	11	3,921	35	6,632
Completions			Total	36	-4,303	18	5,447	51	1,144
ple			Town Centre	6	1,507	5	902	9	2,409
<u> </u>		2020/21	Local Centre	0	0	0	0	0	0
ŏ		2020/21	Rest of Borough	18	818	10	732	24	1,550
			Total	24	2,325	15	1,634	33	3,959
	Total			60	-1,978	33	7,081	84	5,103
			Town Centre	9	5,442	6	10,451	10	15,893
		Under	Local Centre	0	0	1	49	1	49
		Construction	Rest of Borough	33	35,154	16	1,451	38	36,605
			Total	42	40,596	23	11,951	49	52,547
			Town Centre	7	1,793	7	1,645	12	3,438
		Permission –	Local Centre	2	173	1	164	3	337
	σ	Full	Rest of Borough	69	16,693	22	4,339	74	21,032
	Approved		Total	78	18,659	30	6,148	89	24,807
	pro		Town Centre	3	3,962	3	3,965	3	7,927
	d₽	Permission –	Local Centre	0	0	0	0	0	0
ine		Outline	Rest of Borough	4	6,495	4	2,172	5	8,667
Pipeline			Total	7	10,457	7	6,137	8	16,594
Pi		Prior Approval /		0	0	0	0	0	0
		Certificate of	Local Centre	0	0	0	0	0	0
		Lawful	Rest of Borough	1	238	1	117	2	355
		Development	Total	1	238	1	117	2	355
		Total		128	69,950	61	24,353	148	94,303
	-		Town Centre	0	0	0	0	0	0
	ntia	Subject to Legal		0	0	0	0	0	0
	Potential	Agreement	Rest of Borough	10	-1,386	0	0	10	-1,386
	Ро		Total	10	-1,386	0	0	10	-1,386
		Total		10	-1,386	0	0	10	-1,386
	Total			138	68,564	61	24,353	158	92,917

Non-Residential Institution, Assembly and Leisure Use Classes Table 3.3a Net Completions in 2019/20 by Use Class and Location

Area			Non- Residential Institutions	Assembly and Leisure	Total
		Sites	0	1	1
	Balham	Floorspace (m <sup>2</sup> )	0	-33	-33
	Battersea	Sites	0	0	0
	Power Station	Floorspace (m <sup>2</sup> )	0	0	0
	Clapham	Sites	3	1	3
	Junction	Floorspace (m <sup>2</sup> )	364	-58	306
-	Dutaau	Sites	2	2	4
Town Centres	Putney	Floorspace (m <sup>2</sup> )	177	427	604
		Sites	0	0	0
	Tooting	Floorspace (m <sup>2</sup> )	0	0	0
		Sites	3	2	5
	Wandsworth	Floorspace (m <sup>2</sup> )	-7,581	1,126	-6,455
	Tatal	Sites	8	6	13
	Total	Floorspace (m <sup>2</sup> )	-7,040	1,462	-5,578
		Sites	2	1	3
Local Centres		Floorspace (m <sup>2</sup> )	26	64	90
		Sites	10	7	16
Total		Floorspace (m <sup>2</sup> )	-7,014	1,526	-5,488

Non-Residential Institution, Assembly and Leisure Use Classes Table 3.3b Net Completion in 2020/21 by Use Class and Location

Area			Non- Residential Institutions	Assembly and Leisure	Total
		Sites	0	2	2
	Balham	Floorspace (m <sup>2</sup> )	0	285	285
	Battersea	Sites	0	0	0
	Power Station	Floorspace (m <sup>2</sup> )	0	0	0
	Clapham	Sites	0	0	0
	Junction	Floorspace (m <sup>2</sup> )	0	0	0
	Destaura	Sites	2	2	2
Town Centres	Putney	Floorspace (m <sup>2</sup> )	130	132	262
		Sites	0	0	0
	Tooting	Floorspace (m <sup>2</sup> )	0	0	0
		Sites	4	1	5
	Wandsworth	Floorspace (m <sup>2</sup> )	1,377	485	1,862
	Tatal	Sites	6	5	9
	Total	Floorspace (m <sup>2</sup> )	1,507	902	2,409
		Sites	0	0	0
Local Centres		Floorspace (m <sup>2</sup> )	0	0	0
Tatal		Sites	6	5	9
Total		Floorspace (m <sup>2</sup> )	1,507	902	2,409

Non-Residential Institution, Assembly and Leisure Use Classes Table 3.3c Net Under Construction by Use Class and Location

Area			Non- Residential Institutions	Assembly and Leisure	Total
Town Centres	Balham	Sites	0	1	1
		Floorspace (m <sup>2</sup> )	0	-318	-318
	Battersea Power Station	Sites	2	2	2
		Floorspace (m <sup>2</sup> )	4,419	10,272	14,691
	Clapham Junction	Sites	1	0	1
		Floorspace (m <sup>2</sup> )	5	0	5
	Putney	Sites	0	0	0
		Floorspace (m <sup>2</sup> )	0	0	0
	Tooting	Sites	4	2	4
		Floorspace (m <sup>2</sup> )	480	-10	470
	Wandsworth	Sites	2	1	2
		Floorspace (m <sup>2</sup> )	538	507	1,045
	Total	Sites	7	4	8
		Floorspace (m <sup>2</sup> )	1,023	179	1,202
		Sites	0	1	1
Local Centres		Floorspace (m <sup>2</sup> )	0	49	49
Tetel		Sites	7	5	9
Total		Floorspace (m <sup>2</sup> )	1,023	228	1,251

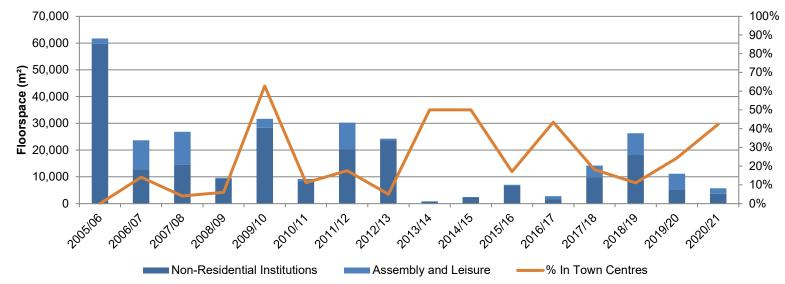
# Non-Residential Institution, Assembly and Leisure Use Classes Table 3.3d Net Pipeline by Use Class and Location

Area			Non- Residential Institutions	Assembly and Leisure	Total
		Sites	1	2	3
	Balham	Floorspace (m <sup>2</sup> )	-61	-233	-294
	Battersea	Sites	6	6	6
	Power Station	Floorspace (m <sup>2</sup> )	9,724	15,580	25,304
	Clapham	Sites	1	1	2
	Junction	Floorspace (m <sup>2</sup> )	5	111	116
-	Dutaau	Sites	3	1	4
Town Centres	Putney	Floorspace (m <sup>2</sup> )	392	244	636
		Sites	5	3	5
	Tooting	Floorspace (m <sup>2</sup> )	576	86	662
		Sites	3	3	5
	Wandsworth	Floorspace (m <sup>2</sup> )	561	273	834
	Total	Sites	13	10	19
	TOLAI	Floorspace (m <sup>2</sup> )	1,473	481	1,954
		Sites	2	2	4
Local Centres		Floorspace (m <sup>2</sup> )	173	213	386
T - 4 - 1		Sites	15	12	23
Total		Floorspace (m <sup>2</sup> )	1,646	694	2,340

Non-Residential Institution, Assembly and Leisure Use Classes
Table 3.4 Completion Gains in Town Centres by Use Class over Time

Use Class	Non-Resi	dential Ins	titutions	Assem	bly and Le	eisure		Total	
Floorspace (m²)	Total	In Town Centres	% In Town Centres	Total	In Town Centres	% In Town Centres	Total	In Town Centres	% In Town Centres
2005/06	59,704	0	0%	1,989	0	0%	61,693	0	0%
2006/07	12,787	3,427	27%	10,883	0	0%	23,670	3,427	14%
2007/08	14,422	559	4%	12,424	403	3%	26,846	962	4%
2008/09	9,206	324	4%	442	243	55%	9,648	567	6%
2009/10	28,310	19,800	70%	3,343	92	3%	31,653	19,892	63%
2010/11	8,417	897	11%	775	130	17%	9,192	1,027	11%
2011/12	20,163	2,176	11%	10,061	3,135	31%	30,224	5,311	18%
2012/13	23,694	1,041	4%	582	160	27%	24,276	1,201	5%
2013/14	790	395	50%	0	0	0%	790	395	50%
2014/15	2,388	1,194	50%	0	0	0%	2,388	1,194	50%
2015/16	6,690	3,155	18%	320	5	2%	7,010	1,199	17%
2016/17	1,496	515	80%	1,257	3	0%	2,753	1,197	43%
2017/18	9,834	1,607	16%	4,343	969	22%	14,177	2,576	18%
2018/19	18,123	807	4%	8,182	2,109	26%	26,305	2,916	11%
2019/20	5,323	1,126	21%	5,849	1,589	27%	11,172	2,715	24%
2020/21	3,643	1,507	41%	2,049	902	44%	5,692	2,409	42%

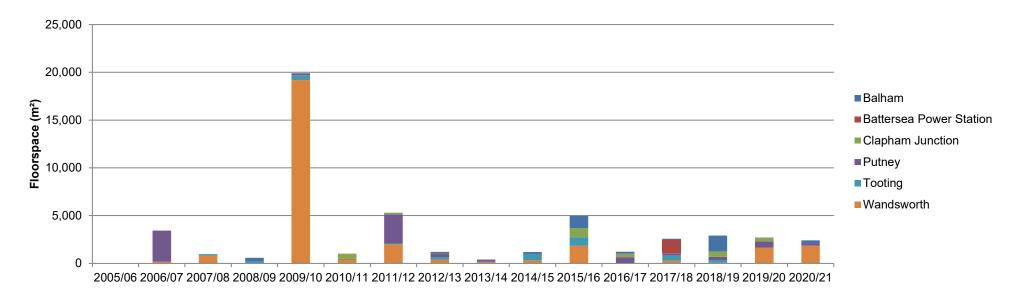
Figure 8 Completion Trends in Town Centre by Use Class



# Non-Residential Institution, Assembly and Leisure Use Classes Table 3.5 Completion Gains over Time by Town Centre

Year	Balha	m		ea Power tion	Claphan	n Junction	Pu	itney	Тос	oting	Wand	sworth	Т	otal
i cai	Sites FI	oorspace (m²)		Floorspace (m <sup>2</sup> )	Sites	Floorspace (m <sup>2</sup> )		Floorspace (m <sup>2</sup> )		Floorspace (m <sup>2</sup> )		Floorspace (m <sup>2</sup> )		Floorspace (m <sup>2</sup> )
2005/06	0	0	0	0	0	0	0	0	0	0	0	0	0	0
2006/07	0	0	0	0	0	0	3	3,250	0	0	1	187	4	3,427
2007/08	0	0	0	0	0	0	0	0	1	153	2	809	3	962
2008/09	2	392	0	0	0	0	0	0	1	185	0	0	3	567
2009/10	0	0	0	0	0	0	1	200	2	519	2	19,183	5	19,892
2010/11	0	0	0	0	2	558	1	49	0	0	1	420	4	1,027
2011/12	1	14	0	0	1	161	3	3,061	2	90	2	1,985	9	5,311
2012/13	1	120	0	0	1	40	3	411	1	230	1	400	7	1,201
2013/14	0	0	0	0	0	0	1	236	0	0	1	159	2	395
2014/15	1	210	0	0	0	0	0	0	1	670	2	314	4	1,194
2015/16	2	1,265	0	0	3	948	0	0	2	918	5	1,834	12	4,864
2016/17	2	188	0	0	1	381	4	646	0	0	0	0	7	1,215
2017/18	1	78	1	1,445	1	33	2	213	2	542	1	265	8	2,576
2018/19	2	1,661	0	0	3	570	3	335	1	280	1	70	10	2,916
2019/20	1	36	0	0	3	364	4	684	0	0	4	1,631	12	2,715
2020/21	2	285	0	0	0	0	2	262	0	0	5	1,862	9	2,409

Figure 9 Completion Gains over Time by Town Centre



# Non-Residential Institution, Assembly and Leisure Use Classes Table 3.6 Net Completions and Pipeline by Town Centre

Status		E	Balham		ersea Power Station		lapham unction		Putney		Footing	Wa	ndsworth		Total
Status		Sites	Floorspace (m <sup>2</sup> )		Floorspace (m <sup>2</sup> )										
	2019/20	1	-33		0	3	306		604		0	5	-6,455	13	-5,578
Completions	2020/21	2	285	0	0	0	0	2	262	0	0	5	1,862	9	2,409
	Total	3	252	0	0	3	306	6	866	0	0	10	-4,593	22	-3,169
	Under Construction	1	-318	2	14,691	1	5	0	0	4	470	2	1,045	8	1,202
	Permission – Full	2	24	1	2,686	1	111	4	636	1	192	3	-211	11	752
	Permission – Outline	0	0	3	7,927	0	0	0	0	0	0	0	0	0	0
Pipeline	Prior Approval / Certificate of Lawful Development	0	0	0	0	0	0	0	0	0	0	0	0	0	0
	Subject to Legal Agreement	0	0	0	0	0	0	0	0	0	0	0	0	0	0
	Total	3	-294	6	25,304	2	116	4	636	5	662	5	834	19	1,954

# Non-Residential Institution, Assembly and Leisure Use Classes Table 3.7 Non-Residential Institution Completion Gains and Pipeline by Use

Status		D	mmunity remises		y Nursery	т	ication or raining		Library		ical Health Centre	N	luseum
Status		Sites	Floorspace (m <sup>2</sup> )		Floorspace (m <sup>2</sup> )								
	2019/20	0	0	3	433		2,012		0	0	0	0	0
Completions	2020/21	3	706	2	84	4	686	1	1,188	2	217	0	0
	Total	3	706	5	517	11	2,698	1	1,188	2	217	0	0
	Under Construction	4	991	0	0	4	29,905	0	0	3	3,764	0	0
	Permission – Full	8	2,945	7	2,023	11	4,455	1	848	3	2,059	0	0
	Permission – Outline	0	0	0	0	1	6,000	0	0	0	0	0	0
Pipeline	Prior Approval / Certificate of Lawful Development	0	0	0	0	0	0	0	0	1	238	0	0
	Subject to Legal Agreement	1	79	1	1,940	0	0	0	0	1	596	0	0
	Total	13	4,015	8	3,963	16	40,360	1	848	8	6,657	0	0

		R	eligious		Vacant		Other	No	t Known		Total
Status		Sites	Floorspace (m <sup>2</sup> )								
	2019/20	0	(	0	(	12	2,312	6	566	28	5,323
Completions	2020/21	0	0	0	0	2	352	8	410	22	3,643
	Total	0	0	0	0	14	2,664	14	976	50	8,966
	Under Construction	4	951	0	0	6	2,072	16	10,879	37	48,562
	Permission – Full	0	0	0	0	14	8,514	22	9,291	66	30,135
	Permission – Outline	0	0	0	0	0	0	6	4,457	7	10,457
Pipeline	Prior Approval / Certificate of Lawful Development	0	0	0	0	1	69	0	0	2	307
	Subject to Legal Agreement	0	0	0	0	0	0	3	3,400	6	6,015
	Total	4	951	0	0	21	10,655	47	28,027	118	95,476

# Non-Residential Institution, Assembly and Leisure Use Classes Table 3.8 Non-Residential Institution Completion Losses and Pipeline by Use

Status		D	mmunity remises		/ Nursery	т	ication or raining		Library		ical Health Centre		useum
Status		Sites	Floorspace (m <sup>2</sup> )										
	2019/20	0	0	0	0	3	7,657	0	0	0	0	0	0
Completions	2020/21	0	0	0	0	2	864	0	0	1	136	0	0
	Total	0	0	0	0	5	8,521	0	0	1	136	0	0
	Under Construction	1	190	0	0	1	2,791	0	0	0	0	0	0
	Permission – Full	5	2,230	2	679	2	411	1	728	2	1,404	0	0
	Permission – Outline	0	0	0	0	0	0	0	0	0	0	0	0
Pipeline	Prior Approval / Certificate of Lawful Development	0	0	0	0	0	0	0	0	0	0	0	0
	Subject to Legal Agreement	0	0	0	0	0	0	0	0	0	0	0	0
	Total	6	2,420	2	679	3	3,202	1	728	2	1,404	0	0

		R	eligious		Vacant		Other		ot Known		Total
Status		Sites	Floorspace	Sitos	Floorspace	Sitos	Floorspace	Sitos	Floorspace	Sites	Floorspace
		Siles	(m²)	Siles	Floorspace (m²)	Siles	(m²)	Siles	(m²)	Siles	(m²)
	2019/20	0	0	4	961	4	904	1	104	12	9,626
Completions	2020/21	0	0	1	318	0	0	0	0	4	1,318
	Total	0	0	5	1,279	4	904	1	104	16	10,944
	Under Construction	2	623	10	2,824	3	1,538	0	0	17	7,966
	Permission – Full	0	0	4	1,979	8	3,805	1	240	25	11,476
	Permission – Outline	0	0	0	0	0	0	0	0	0	0
Pipeline	Certificate of Lawful Development	0	0	1	69	0	0	0	0	1	69
	Subject to Legal Agreement	0	0	2	448	1	870	1	6,083	4	7,401
	Total	2	623	17	5,320	12	6,213	2	6,323	47	26,912

# Non-Residential Institution, Assembly and Leisure Use Classes Table 3.9 Non-Residential Institution Net Completions and Pipeline by Use

Status		D	mmunity remises		y Nursery	т	ication or raining		Library		ical Health Centre		luseum
Status		Sites	Floorspace (m²)	Sites	Floorspace (m <sup>2</sup> )	Sites	Floorspace (m²)	Sites	Floorspace (m <sup>2</sup> )	Sites	Floorspace (m <sup>2</sup> )	Sites	Floorspace (m <sup>2</sup> )
	2019/20	0	0	3	433		-5,645	0	0	0	0	0	0
Completions	2020/21	3	706	2	84	2	-178	1	1,188	1	81	0	0
	Total	3	706	5	517	6	-5,823	1	1,188	1	81	0	0
	Under Construction	3	801	0	0	3	27,114	0	0	3	3,764	0	0
	Permission – Full	3	715	5	1,344	9	4,044	0	120	1	655	0	0
	Permission – Outline	0	0	0	0	1	6,000	0	0	0	0	0	0
Pipeline	Prior Approval / Certificate of Lawful Development	0	0	0	0	0	0	0	0	1	238	0	0
	Subject to Legal Agreement	1	79	1	1,940	0	0	0	0	1	596	0	0
	Total	7	1,595	6	3,284	13	37,158	0	120	6	5,253	0	0

		R	eligious	· · · · · · · · · · · · · · · · · · ·	Vacant		Other	No	ot Known		Total
Status		Sites	Floorspace	Sites	Floorspace	Sitos	Floorspace (m <sup>2</sup> )	Sitos	Floorspace	Sites	Floorspace
		Siles	(m²)	Siles	Floorspace (m²)	Siles	(m²)	Siles	(m²)	Siles	(m²)
	2019/20	0	0	-4	-961	8	1,408		462	16	-4,303
Completions	2020/21	0	0	-1	-318	2	352	8	410	18	2,325
	Total	0	0	-5	-1,279	10	1,760	13	872	34	-1,978
	Under Construction	2	328	-10	-2,824	3	534	16	10,879	20	40,596
	Permission – Full	0	0	-4	-1,979	6	4,709	21	9,051	41	18,659
	Permission – Outline	0	0	0	0	0	0	6	4,457	7	10,457
Pipeline	Certificate of Lawful Development	0	0	-1	-69	1	69	0	0	1	238
	Subject to Legal Agreement	0	0	-2	-448	-1	-870	2	-2,683	2	-1,386
	Total	2	328	-17	-5,320	9	4,442	45	21,704	71	68,564

# Non-Residential Institution, Assembly and Leisure Use Classes Table 3.10 Assembly and Leisure Completion Gains and Pipeline by Use

Status			no or Bingo Hall	F	dren's Play acilities		na or Music Hall	Spor	ts Facilities
Status		Sites	Floorspace (m <sup>2</sup> )						
	2019/20	0	0	0	0	0	0	8	3,293
Completions	2020/21	0	0	0	0	0	0	4	1,250
	Total	0	0	0	0	0	0	12	4,543
	Under Construction	0	0	0	0	0	0	1	507
	Permission – Full	0	0	2	360	0	0	4	499
	Permission – Outline	0	0	0	0	0	0	0	0
Pipeline	Prior Approval / Certificate of Lawful Development	0	0	0	0	0	0	1	117
	Subject to Legal Agreement	0	0	0	0	0	0	0	0
	Total	0	0	2	360	0	0	6	1,123

			Vacant		Other	No	t Known		Total
Status		Sites	Floorspace	Sites	Floorspace	Sites	Floorspace (m²)	Sites	Floorspace
		Onco	(m²)	ones	(m²)	Ones	(m²)	Onco	(m²)
	2019/20	0	0	8	2,502	1	54		5,849
Completions	2020/21	0	0	5	485	5	314	14	2,049
	Total	0	0	13	2,987	6	368	31	7,898
	Under Construction	0	0	4	1,083	14	12,295	19	13,885
	Permission – Full	0	0	6	7,065	14	3,181	26	11,105
	Permission – Outline	0	0	1	1,678	6	4,459	7	6,137
Pipeline	Prior Approval / Certificate of Lawful Development	0	0	0	0	0	0	1	117
	Subject to Legal Agreement	0	0	0	0	0	0	0	0
	Total	0	0	11	9,826	34	19,935	53	31,244

# Non-Residential Institution, Assembly and Leisure Use Classes Table 3.11 Assembly and Leisure Completion Losses and Pipeline by Use

Status			no or Bingo Hall	F	dren's Play acilities		na or Music Hall	Spor	ts Facilities
Status		Sites	Floorspace (m <sup>2</sup> )						
	2019/20	0	0	0	0	0	0	0	0
Completions	2020/21	0	0	0	0	0	0	0	0
	Total	0	0	0	0	0	0	0	0
	Under Construction	0	0	0	0	0	0	1	472
	Permission – Full	0	0	0	0	0	0	1	248
Dinalina	Permission – Outline	0	0	0	0	0	0	0	0
Pipeline	Certificate of Lawful Development	0	0	0	0	0	0	0	0
	Subject to Legal Agreement	0	0	0	0	0	0	0	0
	Total	0	0	0	0	0	0	2	720

			Vacant		Other	No	t Known		Total
Status		Sites	Floorspace (m <sup>2</sup> )	Sites	Floorspace (m <sup>2</sup> )	Sites	Floorspace (m²)	Sites	Floorspace (m <sup>2</sup> )
	2019/20	1	69	1	58	1	275		402
Completions	2020/21	0	0	1	415	0	0	1	415
	Total	1	69	2	473	1	275	4	817
	Under Construction	5	1,462	0	0	0	0	6	1,934
	Permission – Full	3	2,409	1	2,300	0	0	5	4,957
Dinalina	Permission – Outline	0	0	0	0	0	0	0	0
Pipeline	Certificate of Lawful Development	0	0	0	0	0	0	0	0
	Subject to Legal Agreement	0	0	0	0	0	0	0	0
	Total	8	3,871	1	2,300	0	0	11	6,891

# Non-Residential Institution, Assembly and Leisure Use Classes Table 3.12 Assembly and Leisure Net Completions and Pipeline by Use

Status			no or Bingo Hall	-	dren's Play acilities		na or Music Hall	Sport	ts Facilities
Status		Sites	Floorspace (m <sup>2</sup> )						
	2019/20	0	0	0	0	0	0	8	3,293
Completions	2020/21	0	0	0	0	0	0	4	1,250
	Total	0	0	0	0	0	0	12	4,543
	Under Construction	0	0	0	0	0	0	0	35
	Permission – Full	0	0	2	360	0	0	3	251
Pipeline	Permission – Outline	0	0	0	0	0	0	0	0
Pipelille	Certificate of Lawful Development	0	0	0	0	0	0	1	117
	Subject to Legal Agreement	0	0	0	0	0	0	0	0
	Total	0	0	2	360	0	0	4	403

			Vacant		Other	No	t Known		Total
Status		Sites	Floorspace (m <sup>2</sup> )	Sites	Floorspace (m <sup>2</sup> )	Sites	Floorspace (m²)	Sites	Floorspace (m²)
	2019/20	-1	-69	7	2,444		-221	14	5,447
Completions	2020/21	0	0	4	70	5	314	13	1,634
	Total	-1	-69	11	2,514	5	93	27	7,081
	Under Construction	-5	-1,462	4	1,083	14	12,295	13	11,951
	Permission – Full	-3	-2,409	5	4,765	14	3,181	21	6,148
Pipeline	Permission – Outline	0	0	1	1,678	6	4,459	7	6,137
Pipeille	Certificate of Lawful Development	0	0	0	0	0	0	1	117
	Subject to Legal Agreement	0	0	0	0	0	0	0	0
	Total	-8	-3,871	10	7,526	34	19,935	42	24,353

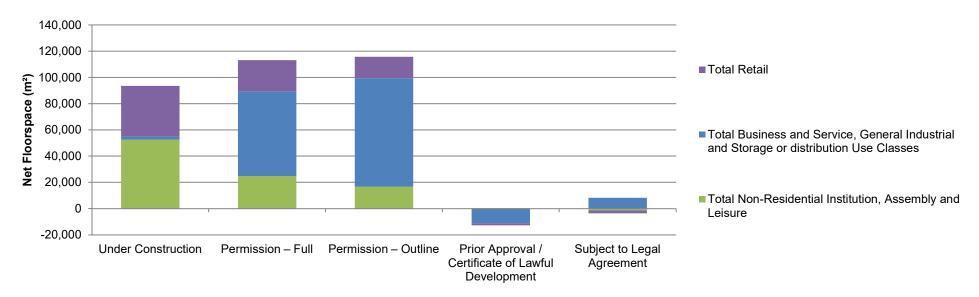
# Total Non-residential Use Classes

# Table 4.1 Net Completions and Pipeline by Use Class and Application Type

Sta	tus	Shops	Financial and Professional	Restaurants and Cafes	Drinking Establishments	Hot Food Takeaways	Total Retail	Offices	Research and Development	Light Industrial	Industrial	Storage and Distribution	Total Business and Service, General Industrial and Storage or distribution Use Classes
suo	2019/20	-5,101	-41	130	-304	58	-5,258	12,608	-5,684	-1,463	-378	640	5,723
Completions	2020/21	-1,388	1,134	-61	-314	63	-566	-3,493	0	-275	309	-1,729	-5,188
Con	Total	-6,489	1,093	69	-618	121	-5,824	9,115	-5,684	-1,738	-69	-1,089	535
	Under Construction	1,722	19,679	7,520	6,379	3,319	38,619	40,050	405	-23,812	-2,634	-11,679	2,330
	Permission – Full	3,518	14,931	3,000	523	2,114	24,086	56,949	1,887	12,234	-2,626	-4,171	64,273
	Permission – Outline	4,755	4,501	2,643	2,228	2,229	16,356	115,029	0	0	0	-32,314	82,715
Pipeline	Prior Approval / Certificate of Lawful Development	-1,285	-382	55	0	-77	-1,689	-11,068	0	0	0	-80	-11,148
	Subject to Legal Agreement	-3,625	480	935	0	-50	-2,260	5,949	0	2,267	0	0	8,216
	Total	5,085	39,209	14,153	9,130	7,535	75,112	206,909	2,292	-9,311	-5,260	-48,244	146,386

Statu	IS	Non- Reside ntial Instituti ons	Assembly and Leisure	Total Non- Residential Institution, Assembly and Leisure	Total
suo	2019/20	-4,303	5,447	1,144	1,609
Completions	2020/21	2,325	1,634	3,959	-1,795
Con	Total	-1,978	7,081	5,103	-186
	Under Construction	40,596	11,951	52,547	93,496
	Permission – Full	18,659	6,148	24,807	113,166
	Permission – Outline	10,457	6,137	16,594	115,665
Pipeline	Prior Approval / Certificate of Lawful Development	238	117	355	-12,482
	Subject to Legal Agreement	-1,386	0	-1,386	4,570
	Total	68,564	24,353	92,917	314,415

# Figure 10 Pipeline by Use Class and Application Type



# Business and Service, General Industrial and Storage or distribution Use Classes

Schedule 1.1a Completed in 2019/20 and Occupied

											Flo	orspace (r	n²)					
				Application	Decision			Gain						Loss	6			
Address	Ward	Арр.	Phase	Туре	Date	Office	Research and Development	Light Industrial	Industrial	Storage and Distribution	Total	Office	Research and Development	Light Industrial	Industrial	Storage and Distribution	Total	Net
148-150 Penwith Road	Earlsfield	2017/3067		Prior Approval	28/07/2017	0	0	0	0	0	0	545	0	0	0	0	545	-545
180 Northcote Road	Northcote	2018/2775		Full	23/07/2018	0	0	0	0	0	0	0	0	0	0	69	69	-69
2 Chatfield Road	St Mary's Park	2018/0732		Full	12/04/2018	0	0	0	0	0	0	345	0	0	0	0	345	-345
208-214 York Road and, 4 Chatfield Road	St Mary's Park	2014/4626		Full	24/06/2015	368	0	0	0	0	368	0	0	0	0	0	0	368
22 Trewint Street	Earlsfield	2019/3637		Full	20/11/2019	0	0	0	0	0	0	0	0	0	0	14	14	-14
257 Putney Bridge Road	Thamesfield	2017/3227		Full	05/10/2017	0	0	0	0	0	0	0	0	259	0	0	259	-259
2a Isis Street	t Earlsfield	2019/1406		Full	03/06/2019	0	0	0	0	0	0	0	0	0	0	122	122	-122
526 Garratt Lane	Earlsfield	2015/3161		Full	17/09/2015	0	0	0	0	0	0	0	0	0	220	0	220	-220
68a, Kelmscott Road	Northcote	2016/0686		Full	06/06/2016	0	0	0	0	0	0	43	0	0	0	0	43	-43
94-94a Longley Road	Graveney	2017/3823		Full	24/11/2017	0	0	0	0	0	0	0	0	83	0	0	83	-83
Blocks M & N Part of units 42 & 43, Juniper Drive	St Mary's Park	2018/0297		Full	30/05/2018	58	0	0	0	0	58	72	0	0	0	0	72	-14
Centre Square 1-9, 1 Hardwicks Square	Southfields	2013/3785		Prior Approval	17/09/2013	0	0	0	0	0	0	217	0	0	0	0	217	-217
Former Garage, 39- 41 East Hill	Fairfield	2016/6438		Full	11/04/2017	0	0	0	0	0	0	0	0	1,031	0	0	1,031	-1,031
Jessica House, Red Lion Square	Southfields	2016/2182		Prior Approval	22/06/2016	0	0	0	0	0	0	3,723	0	0	0	0	3,723	-3,723

											Flo	orspace (r	n²)					
		_		Application	Decision			Gain						Loss	3			
Address	Ward	Арр.	Phase	Туре	Date	Office	Research and Development	Light Industrial	Industrial	Storage and Distribution	Total	Office	Research and Development	Light Industrial	Industrial	Storage and Distribution	Total	Net
Land rear of 39, Himley Road (39b)	Graveney	2017/0437		Full	06/04/2017	0	0	0	0	0	0	56	0	0	0	0	56	-56
Park House, 233 Roehampton Lane	Roehampton and Putney Heath	2018/1199		Full	27/06/2018	0	0	0	0	0	0	125	0	0	0	0	125	-125
Rear of 118, St Johns Hill	Fairfield	2016/4806		Full	17/11/2016	128	0	0	0	0	128	0	0	0	0	0	0	128
Site adjoining 60, Aliwal Road	Northcote	2014/3467		Full	08/10/2014	0	0	0	0	0	0	0	0	0	0	72	72	-72
The Mission Hall, Walkers Place	Thamesfield	2016/2986		Full	15/09/2016	290	0	0	0	0	290	215	0	0	0	0	215	75
Unit 1, The Chapel, RVPB, Fitzhugh Grove	Wandsworth Common	2017/4453		Full	02/10/2017	0	0	0	0	0	0	862	0	0	0	0	862	-862
Unit 31 Ransomes Dock Business Centre, 35- 37 Parkgate Road (Ransomes Dock Business Centre)	St Mary's Park	2018/0807		Prior Approval	04/05/2018	0	0	0	0	0	0	172	0	0	0	0	172	-172
Unit 5 Old School House, Bridge Lane	St Mary's Park	2016/4081		Prior Approval	05/09/2016	0	0	0	0	0	0	54	0	0	0	0	54	-54
Units 11-13 & 24-25 Blades Court, 121 Deodar Road	Thamesfield	2017/4356		Prior Approval	27/09/2017	0	0	0	0	0	0	833	0	0	0	0	833	-833

											Flo	orspace (r	n²)					
				Application	Decision			Gain						Los	S			
Address	Ward	Арр.	Phase	Туре	Date	Office	Research and Development	Light Industrial	Industrial	Storage and Distribution	Total	Office	Research and Development	Light Industrial	Industrial	Storage and Distribution	Total	Net
Unit 7B Albion Riverside, 8 Hester Road		2018/2147		Certificate of Lawful Development	18/07/2018	59	0	0	0	0	59	0	0	0	0	0	0	59
243-251 Putney Bridge Road	Thamesfield	2018/3527		Full	19/10/2018	0	0	0	0	0	0	0	0	282	282	281	845	-845
5 Duchess Court, 2 Dinsmore Road	Balham	2018/5566		Prior Approval	10/01/2019	0	0	0	0	0	0	68	0	0	0	0	68	-68
12 Smiths Yard	Earlsfield	2019/2428		Full	01/08/2019	0	0	0	0	0	0	50	0	0	0	0	50	-50
Unit 61, Wimbledon Stadium Business Centre, Riverside Road	Earlsfield	2019/3711		Full	22/10/2019	0	0	0	0	26	26	0	0	0	0	10	10	16
Unit 5, 3 Eastfields Avenue	Thamesfield	2019/2122		Full	23/07/2019	47	0	0	0	0	47	93	0	0	0	0	93	-46
14 Enterprise Way (Formally F3 Kennett House)	Thamesfield	2019/2852		Full	22/08/2019	55	0	0	0	0	55	164	0	0	0	0	164	-109

# Business and Service, General Industrial and Storage or distribution Use Classes

Schedule 1.1b Completed in 2020/21 and Occupied

										Flo	orspace (r	m²)					
			Application	Decision			Gain						Loss	;			
Address	Ward	App. Ph	ase Type	Date	Office	Research and Development	Light Industrial	Industrial	Storage and Distribution	otal	Office	Research and Development	Light Industrial	Industrial	Storage and Distribution	otal	Net
Section House, 3-5 Nightingale Lane	Balham	2015/2469	Full	04/01/2016	0	0	0	0	0	0	2,365	0	0	0	0 2,;	365 -	-2,365
Total					0	0	0	0	0	0	2,365	0	0	0	0 2,5	365 -	-2,365

# Business and Service, General Industrial and Storage or distribution Use Classes

Schedule 1.2a Completed in 2019/20 but Not Occupied

											Floo	orspace (m	<sup>2</sup> )					
Address	Ward	App.	Phase	Application	Decision			Gair	ı					Loss	i			
				Туре	Date	Office	Research and Development	Light Industrial	Industrial	Storage and Distribution	Total	Office	Research and Development	Light Industrial	Industrial	Storage and Distribution	Total	Net
& 3 Brandlehow Road, 185- 187 Putney Bridge Road	Thamesfield	2018/5134		Full	24/01/2019	149	0	31	0	0	180	0	0	0	0	0	0	180
111-115 Putney High Street	Thamesfield	2019/1474		Full	23/08/2019	994	0	0	0	0	994	0	0	0	0	0	0	994
253 Lavender Hil	Shaftesbury	2015/4386		Full	04/11/2015	336	0	0	0	0	336	56	0	0	0	0	56	280
253a, 253- 255 Putney Bridge Road	Thamesfield	2018/0386		Full	11/04/2018	48	0	0	0	0	48	0	0	0	0	0	0	48
4 Ingate Place	Queenstown	2017/3392		Full	10/11/2017	1,148	0	0	0	0	1,148	0	0	0	0	0	0	1,148
521 Old York Road		2016/6473		Full	02/06/2017	53	0	0	0	0	53	95	0	0	0	0	95	-42
523 Old York Road		2016/6533		Full	29/03/2017	56	0	0	0	0	56	228	0	0	0	0	228	-172
523 Old York Road		2016/6541		Prior Approval	04/01/2017	0	0	0	0	0	0	50	0	0	0	0	50	-50
523 Old York Road	<sup>C</sup> Fairfield	2019/1296		Full	16/07/2019	25	0	0	0	0	25	0	0	0	0	0	0	25
98 Wandsworth High Street	Fairfield	2018/4418		Full	08/11/2018	324	0	0	0	0	324	0	0	0	0	0	0	324
Battersea Park East, Queenstown Road (Battersea Exchange)	Queenstown	2014/4665	Block 01	Full	12/03/2015	189	0	0	0	0	189	0	0	0	0	0	0	189
Battersea Park East, Queenstown Road (Battersea Exchange)	Queenstown	2014/4665	Block 09	Full	12/03/2015	12	0	0	0	0	12	0	0	0	0	0	0	12

Official											Floo	orspace (m	1 <sup>2</sup> )					
Address	Ward	App.	Phase	Application	Decision			Gain	l					Loss	;			
Autos	Traita	766.	Thuse	Туре	Date	Office	Research and Development	Light Industrial	Industrial	Storage and Distribution	Total	Office	Research and Development	Light Industrial	Industrial	Storage and Distribution	Total	Net
Land at Wandsworth Riverside Quarter Phase 3 (Building 6B), Point Pleasant/Osi ers Road	Thamesfield	2017/0090	Commercial	Full	21/12/2017	108	0	0	0	0	108	1,370	0	0	0	0	1,370	-1,262
Main Site, Ballymore, cent[?] (Embassy Gardens)	Queenstown	2016/6747	A02	Outline	05/07/2017	17,637	0	0	0	0	17,637	0	0	0	0	0	0	17,637
Ram Brewery, Capital Studios & Duvall Works, Ram Street/Armou ry Way/Wands worth High Street (The Ram Quarter)	ı Fairfield	2017/5718		Full	07/12/2017	0	0	0	336	0	336	0	0	0	212	0	212	124
rear of, 135 Mitcham Road	Graveney	2017/0406		Full	06/06/2017	0	0	0	0	0	0	40	0	0	0	0	40	-40
South Thames College & Welbeck House, 17- 27 Garratt Lane (Wandswort h Exchange)	Fairfield	2016/2445	Demolition	Full	05/07/2016	0	0	0	0	0	0	0	5,684	0	0	0	5,684	-5,684
Store rear of 27, 27 Webbs Road	Northcote	2018/0569		Prior Approval	26/03/2018	0	0	0	0	0	0	0	0	0	0	18	18	-18
Unit 1 The Swan centre, Rosemary Road	Earlsfield	2018/4810		Full	28/01/2019	0	0	161	0	0	161	0	0	0	0	0	0	161

										Floo	orspace (n	n²)					
Address	Ward	App.	Phase Applicatio	n Decision			Gaiı	n					Los	S			
Address	Waru	Abb:	Туре	Date	Office	Research and Development	Light Industrial	Industrial	Storage and Distribution	Total	Office	Research and Development	Light Industrial	Industrial	Storage and Distribution	Total	Net
Units 2 to 4 Kimber Centre, 54 Kimber Road	Southfields	2019/3657	Full	16/10/2019	0	0	0	0	1,200	1,200	0	0	0	0	0	0	1,200
Total					21,079	0	192	336	1,200	22,807	1,839	5,684	0	212	18	7,753	15,054

# Business and Service, General Industrial and Storage or distribution Use Classes

Schedule 1.2b Completed in 2020/21 but Not Occupied

											Flo	orspace (n	1²)					
Address	Ward	App.	Phase	Application Type	Decision Date			Gain	l					Loss				
				Type	Date	Office	Research and Development	Light Industrial	Industrial	Storage and Distribution	Total	Office	Research and Development	Light Industrial	Industrial	Storage and Distribution	Total	Net
(rear of 2), 2B Credenhill Street	Furzedown	2017/3054		Full	24/10/2017	0	0	0	0	0	0	0	0	0	21	0	21	-21
1 Anhalt Road	St Mary's Park	2019/2856		Prior Approval	29/08/2019	0	0	0	0	0	0	118	0	0	0	0	118	-118
1 Holbeach Mews	Balham	2017/0592		Full	10/04/2017	0	0	0	0	0	0	0	0	0	0	164	164	-164
1 Lavender Sweep	Shaftesbury	2019/2541		Prior Approval	05/08/2019	0	0	0	0	0	0	223	0	0	0	0	223	-223
111 St Johns Hill	<sup>3</sup> Fairfield	2018/0464		Full	20/03/2018	15	0	0	0	0	15	0	0	0	0	0	0	15
111-115 Putney High Street	Thamesfield	2020/1927		Full	28/07/2020	63	0	0	0	0	63	380	0	0	0	0	380	-317
111-117 Putney High Street	Thamesfield	2019/0496		Full	26/04/2019	1,236	0	0	0	0	1,236	88	0	0	0	0	88	1,148
116-118 Upper Richmond Road	Thamesfield	2017/5682		Full	29/03/2018	0	0	0	0	0	0	0	0	29	0	0	29	-29
12-18 Radstock Street	St Mary's Park	2016/1139		Full	18/04/2016	230	0	0	0	0	230	312	0	0	0	0	312	-82
193 Lower Richmond Road	Thamesfield	2019/3117		Full	16/10/2019	49	0	0	0	0	49	0	0	0	0	0	0	49
341 Battersea Park Road	Latchmere	2015/7642	Commercial	Full	01/07/2016	0	0	0	0	0	0	408	0	288	0	0	696	-696
357-359 Garratt Lane	Earlsfield	2019/2589		Full	22/10/2019	25	0	0	0	0	25	0	0	0	0	0	0	25
4 St Georges Court, 131 Putney Bridge Road	Thamesfield	2019/4298		Full	20/11/2019	52	0	0	0	0	52	105	0	0	0	0	105	-53
46 Ponton Road (Lexington Gardens)	Queenstown	2019/4014	Block B	Full	26/11/2020	31	0	0	0	0	31	0	0	0	0	0	0	31

											Flo	orspace (n	1²)					
Address	Ward	App.	Phase	Application				Gain						Loss				
				Туре	Date	Office	Research and Development	Light Industrial	Industrial	Storage and Distribution	Total	Office	Research and Development	Light Industrial	Industrial	Storage and Distribution	Total	Net
46 Ponton Road (Lexington Gardens)	Queenstown	2019/4014	Block C	Full	26/11/2020	35	0	0	0	0	35	0	0	0	0	0	0	35
7-11 St Johns Hill	Northcote	2016/7075		Prior Approval	06/02/2017	0	0	0	0	0	0	1,446	0	0	0	0	1,446	-1,446
Arch 3, Culvert Place	Shaftesbury	2019/5570		Full	17/02/2020	0	0	48	48	47	143	0	0	0	0	0	0	143
Arch, 20 Esmond Street	Thamesfield	2020/0307		Full	26/03/2020	49	0	137	0	0	186	15	0	143	0	0	158	28
Battersea Dogs & Cats Home, 4 Battersea Park Road	Queenstown	2016/7263		Full	10/02/2017	0	0	0	0	182	182	177	0	0	0	0	177	5
Car Park and Land South of, Osiers Road	l Thamesfield	2014/6746	Commercial	Full	17/09/2015	117	0	0	0	0	117	0	0	0	0	0	0	117
Ground floor rear of, 54 Trinity Road	Nightingale	2019/0880		Full	10/05/2019	9	0	0	0	0	9	0	0	0	0	0	0	9
Land rear of 134, Cavendish Road	Balham	2017/1096		Full	21/04/2017	0	0	0	0	0	0	0	0	0	0	30	30	-30
Land rear of 4, 4 Granville Road	e Southfields	2016/5073		Full	28/10/2016	0	0	0	0	0	0	0	0	0	0	128	128	-128
Linton Fuels, Osiers Road (Land at Linton Fuels Osiers Road)	Thamesfield	2016/6164		Full	07/09/2017	155	0	0	0	0	155	0	0	0	0	1,512	1,512	-1,357
Shenstone House, Aldrington Road	Furzedown	2017/0637		Full	03/04/2017	0	0	0	0	0	0	0	0	0	0	124	124	-124

											Flo	orspace (m	<sup>2</sup> )					
Address	Ward	App.	Phase	Application Type	Decision Date			Gain						Loss				
				туре	Date	Office	Research and Development	Light Industrial	Industrial	Storage and Distribution	Total	Office	Research and Development	Light Industrial	Industrial	Storage and Distribution	Total	Net
South Thames College & Welbeck House, 17- 27 Garratt Lane (Wandswort h Exchange)	Fairfield	2016/2445	Block A	Full	05/07/2016	111	0	0	0	0	111	0	0	0	0	0	0	111
South Thames College & Welbeck House, 17- 27 Garratt Lane (Wandswort h Exchange)	Fairfield	2016/2445	Block C	Full	05/07/2016	24	0	0	0	0	24	0	0	0	0	0	0	24
South Thames College & Welbeck House, 17- 27 Garratt Lane (Wandswort h Exchange)	Fairfield	2016/2445	Block D	Full	05/07/2016	54	0	0	0	0	54	0	0	0	0	0	0	54
Southfields Post Office, 265-271 Wimbledon Park Road	West Hill	2018/1942		Full	20/07/2018	379	0	0	0	0	379	0	0	0	0	0	0	379
Unit 2 Tileman House, 133 Upper Richmond Road	East Putney	2019/3731		Full	21/11/2019	68	0	0	0	0	68	474	0	0	0	0	474	-406
Unit 29 Wimbledon Stadium Business Centre, Wimbledon Park Road	Earlsfield	2018/4177		Full	14/12/2018	0	0	0	282	0	282	0	0	0	0	0	0	282

											Flo	orspace (n	1²)					
Address	Ward	App.	Phase	Application	Decision			Gain						Loss	i			
				Туре	Date	Office	Research and Development	Light Industrial	Industrial	Storage and Distribution	Total	Office	Research and Development	Light Industrial	Industrial	Storage and Distribution	Total	Net
Unit 33 Ransomes Dock Business Centre, 35- 37 Parkgate Road (Ransomes Dock Business Centre)	St Mary's Park	2018/0806		Prior Approval	05/04/2018	0	0	0	0	0	0	414	0	0	0	0	414	-414
Units B and C, Trafalgar House, Juniper Drive (Block T, Battersea Reach)	St Mary's Park	2018/2828		Full	01/08/2018	330	0	0	0	0	330	0	0	0	0	0	0	330
Total						3,032	0	185	330	229	3,776	4,160	0	460	21	1,958	6,599	-2,823

# Business and Service, General Industrial and Storage or distribution Use Classes

Schedule 1.3 Under Construction

					_						Flo	orspace (n	n²)					
Address	Ward	App.	Phase	Application Type	Decision Date			Gai	n					Los	6			Net
				1900	Duto	Office	Research and Development	Light Industrial	Industrial	Storage and Distribution	Total	Office	Research and Development	Light Industrial	Industrial	Storage and Distribution	Total	Net
1 Armoury Way	Fairfield	2018/3220		Full	14/12/2018	1,562	0	0	0	0	1,562	0	0	0	0	0	0	1,562
1, 2 and 3 Crosland Place, Taybridge Road	Shaftesbury	2018/0494		Full	04/07/2018	0	0	0	0	0	0	427	0	0	0	0	427	-427
1-11 & 15-25 Howie St, 1- 4 Elcho St, 7- 9 & 15-25 Parkgate Rd & souther, Radstock Street (RAC Building)	Ot Manda	2017/6064		Full	26/03/2018	0	0	0	0	0	0	0	0	0	460	0	460	-460
12-14 Lombard Road (Lombard Wharf)	St Mary's Park	2019/4974		Full	20/03/2020	291	0	0	0	0	291	0	0	0	0	0	0	291
15-27 Falcon Road	Latchmere	2016/2027		Full	24/02/2017	0	0	0	0	0	0	690	0	0	0	0	690	-690
153-159 Putney High Street	Thamesfield	2019/3275		Full	30/10/2019	524	0	0	0	0	524	0	0	0	0	0	0	524
175 Wandsworth High Street	Southfields	2019/0799		Full	15/05/2019	272	0	0	0	0	272	0	0	0	0	0	0	272
189 Balham High Road	Bedford	2019/1895		Full	30/07/2019	0	0	0	0	0	0	0	0	84	0	0	84	-84
1-9 Church Row (part of Phase 3 Ram Brewery), Wandsworth Plain (The Ram Quarter)	Fairfield	2017/1458		Full	30/11/2017	288	0	0	0	0	288	2,866	0	0	0	0	2,866	-2,578
190-194 St Anns Hill	Fairfield	2020/1014		Full	20/08/2020	643	0	0	0	0	643	0	0	603	0	0	603	40

											Flo	orspace (n	n²)					
Address	Ward	App.	Phase	Application Type	Decision Date			Gair	ı				_	Loss	5			Net
				.,,,,		Office	Research and Development	Light Industrial	Industrial	Storage and Distribution	Total	Office	Research and Development	Light Industrial	Industrial	Storage and Distribution	Total	net
197 Blackshaw Road	Tooting	2019/4796		Full	30/12/2019	0	0	0	30	0	30	0	0	0	32	0	32	-2
2-18 Yelverton Road	St Mary's Park	2019/2295	Demolition	Full	24/08/2020	0	0	0	0	0	0	0	0	0	557	0	557	-557
2-18 Yelverton Road	St Mary's Park	2019/2295	Commercial	Full	24/08/2020	444	0	0	0	0	444	0	0	0	0	0	0	444
26 Stewarts Road	Queenstown	2016/6523		Full	18/01/2017	0	0	0	0	0	0	0	0	0	0	360	360	-360
260 Upper Tooting Road	Tooting	2019/3718		Full	05/02/2020	0	0	0	0	0	0	75	0	0	0	0	75	-75
31 Ruvigny Gardens	Thamesfield	2016/7408		Full	23/06/2017	91	0	0	0	0	91	0	0	0	0	0	0	91
45 Upper Tooting Road	Bedford	2017/3853		Full	11/09/2017	80	0	0	0	0	80	0	0	0	0	0	0	80
46 Ponton Road (Lexington Gardens)	Queenstown	2019/4014	Demolition	Full	26/11/2020	0	0	0	0	0	0	0	0	0	0	6,534	6,534	-6,534
46 Ponton Road (Lexington Gardens)	Queenstown	2019/4014	Block A	Full	26/11/2020	21	0	0	0	0	21	0	0	0	0	0	0	21
465 Garratt Lane	Earlsfield	2019/0285		Prior Approval	14/03/2019	0	0	0	0	0	0	39	0	0	0	0	39	-39
50 Havelock Terrace (Formerly 1 Gladstone Terrace)	Queenstown	2014/5529		Full	06/11/2014	208	0	0	0	0	208	0	0	0	0	0	0	208
6 Selkirk Road	Tooting	2018/2349		Full	03/07/2018	0	0	0	0	0	0	0	0	0	0	15	15	-15
	Thamesfield	2020/1411	Demolition	Full	23/07/2020	0	0	0	0	0	0	140	0	0	0	138	278	-278
70A Ravensbury Road	Southfields	2013/3516		Full	11/10/2013	0	0	0	0	0	0	0	0	0	0	35	35	-35
76 a & b, 76 Moyser Road	Furzedown	2019/2689		Prior Approval	16/08/2019	0	0	0	0	0	0	159	0	0	0	0	159	-159
84 Tooting High Street	Tooting	2020/3683		Full	18/01/2021	19	0	0	0	0	19	0	0	0	0	14	14	5
	Thamesfield	2018/3709	Demolition	Full	18/10/2019	0	0	0	0	0	0	1,247	0	0	1,247	1,246	3,740	-3,740

											Flo	orspace (n	1²)					
Address	Ward	App.	Phase	Application Type	Decision Date			Gaiı	n					Loss	3			
				туре	Date	Office	Research and Development	Light Industrial	Industrial	Storage and Distribution	Total	Office	Research and Development	Light Industrial	Industrial	Storage and Distribution	Total	Net
9, 11 and 19 Osiers Road	Thamesfield	2018/3709	Block A	Full	18/10/2019	3,653	0	0	0	0	3,653	0	0	0	0	0	0	3,653
9, 11 and 19 Osiers Road	Thamesfield	2018/3709	Block A Flexible Uses	Full	18/10/2019	25	0	0	0	0	25	0	0	0	0	0	0	25
9-15 Elcho Street	St Mary's Park	2016/0654	-	Full	27/05/2016	26	0	0	0	0	26	0	0	0	0	97	97	-71
92 Putney Bridge Road	Fairfield	2018/4664		Full	17/05/2019	369	0	0	0	0	369	0	0	0	0	0	0	369
and 5 Garrat Lane, 65-67 Wandsworth High Street (Spread Eagle P.H)		2019/0858	5 Garratt Lane	Full	26/07/2019	709	0	0	0	0	709	0	0	0	0	0	0	709
and land at rear (21-23), 3-4 Osiers Road (Dandara Site / Radius)	Thamesfield	2016/7217		Full	24/02/2017	222	0	0	0	0	222	50	0	0	0	0	50	172
Audiology House, 45 Nightingale Lane	Balham	2018/2949		Full	15/10/2018	0	0	0	0	0	0	0	0	1,346	0	0	1,346	-1,346
Battersea Bar/The Chopper, 58- 70 York Road	St Mary's Park	2020/2369	Commercial	Full	10/03/2021	369	0	0	0	0	369	0	0	0	0	0	0	369
Battersea Gasholder, 101 Prince o Wales Drive	, Queenstown	2020/0501		Full	22/10/2020	4,468	0	0	0	0	4,468	0	0	0	0	0	0	4,468
Battersea Technology College and 3 Culvert Road, 401 Battersea Park Road (Harris Academy)	Latchmere	2016/4188		Full	11/09/2017	1,248	0	0	0	0	1,248	0	0	0	0	0	0	1,248

											Flo	orspace (n	11 <sup>2</sup> )					
Address	Ward	App.	Phase	Application Type	Decision Date			Gaiı	n					Loss	S			Net
				1900	Duto	Office	Research and Development	Light Industrial	Industrial	Storage and Distribution	Total	Office	Research and Development	Light Industrial	Industrial	Storage and Distribution	Total	Net
Broadway Studio, 28 Tooting High Street	Tooting	2020/2061		Full	30/11/2020	0	0	0	0	0	0	97	0	0	0	0	97	-97
Chatfield Court, 56 Chatfield Road	St Mary's Park	2018/4579		Prior Approval	22/11/2018	174	0	0	0	0	174	973	0	0	0	0	973	-799
Former Domus Tiles site, 31-33 Parkgate Road/Elcho Street (27-33 Parkgate Road & 2-42 Elcho Street)	St Mary's Park	2014/3837		Full	30/06/2015	240	0	0	0	0	240	4,491	0	0	0	0	4,491	-4,251
Garratt Mills, Trewint Street	Earlsfield	2020/1552	Demolition	Full	12/08/2020	0	0	0	0	0	0	0	0	0	0	680	680	-680
Homebase, Swandon Way	Fairfield	2016/7356		Full	02/08/2018	824	0	0	0	0	824	0	0	0	0	0	0	824
Irene House, 218 Balham High Road	, Nightingale	2018/1456		Prior Approval	11/05/2018	0	0	0	0	0	0	4,644	0	0	0	0	4,644	-4,644
Land behind, 291-293 Upper Richmond Road	, West Putney	2019/0421		Full	07/05/2019	47	0	0	0	26	73	0	0	0	0	47	47	26
Land north o Grant road incl parcels of land on c/o Plough/Wins tanley, Grant Road	Latchmere	2017/6864	Blocks 15A, 15B and 150	C Full	01/08/2018	109	0	0	0	0	109	0	0	0	0	0	0	109
Land rear of 163-165, 163 165 Mitcham Road	<sup>3.</sup> Graveney	2014/7326		Full	30/03/2015	0	0	97	0	0	97	0	0	0	0	0	0	97

				A							Flo	orspace (n	1²)					
Address	Ward	App.	Phase	Application Type	Decision Date			Gair	ı					Loss	5			
				туре	Date	Office	Research and Development	Light Industrial	Industrial	Storage and Distribution	Total	Office	Research and Development	Light Industrial	Industrial	Storage and Distribution	Total	Net
Main Site, Ballymore, cent[?] (Embassy Gardens)	Queenstown	2015/4499	A03	Outline	25/05/2017	414	0	0	0	0	414	0	0	0	0	0	0	414
Market Towers, 1 Nine Elms Lane (One Nine Elms)	Queenstown	2015/5942		Outline	21/06/2016	0	0	0	0	0	0	25,389	0	0	0	0	25,389	-25,389
Peabody Estate, St Johns Hill	Northcote	2017/5837	PHASE 2 and 3	Full	15/01/2019	94	0	0	0	0	94	0	0	0	0	0	0	94
Phase 2 Developmen Wandsworth Business Village, Buckhold Road (Former Army Cadet Force Building)		2019/4163	Commercial	Full	29/12/2020	2,254	0	0	0	0	2,254	0	0	0	0	0	0	2,254
Ram Brewery, Capital Studios & Duvall Works, Ram Street/Armou ry Way/Wands worth High Street (The Ram Quarter)	ı Fairfield	2012/5286		Outline	06/12/2013	0	0	0	212	0	212	0	0	22,859	0	0	22,859	-22,647

											Flo	orspace (n	1²)					
Address	Ward	App.	Phase	Application	Decision Date			Gair	ı					Loss	5			
				Туре	Date	Office	Research and Development	Light Industrial	Industrial	Storage and Distribution	Total	Office	Research and Development	Light Industrial	Industrial	Storage and Distribution	Total	Net
Sleaford Street Industrial Estate & Dairy Crest Distribution Depot, Sleaford Street (Battersea Power Station Phase 4A)	Queenstown	2016/3778		Full	21/11/2016	405	405	405	0	0	1,215	0	0	2,196	0	2,171	4,367	-3,152
South Lambeth Goods Depot, Cringle St./Battersea Park Rd., Kirtling Street (Battersea Power Station)	<sup>a</sup> Queenstown	2020/2889	Phase 2 (Power Station)	Full	09/09/2020	60,545	0	0	0	0	60,545	0	0	0	0	0	0	60,545
Springfield Hospital site 61 Glenburnie Road	' Wandsworth Common	2010/3703		Outline	13/02/2011	153	0	0	0	0	153	0	0	0	0	0	0	153
Springfield Hospital site 61 Glenburnie Road	' Wandsworth Common	2020/1779	Phase 5A - Block D1a	Outline	23/10/2020	47	0	0	0	0	47	0	0	0	0	0	0	47
Unit 6 (10 Point Pleasant) and Unit 11 (22a Point Pleasant), Point Pleasant (Riverside Commercial Quarter)	Thamesfield	2019/1232		Full	15/10/2019	195	0	0	0	0	195	0	0	0	0	0	0	195

	dross Ward Ann Phase										Flo	porspace (m²)									
Address	Ward	Арр.	Phase	Application Type	Decision Date			Gair	ı					Loss	3			Net			
				туре	Date	Office	Research and Development	Light Industrial	Industrial	Storage and Distribution	Total	Office	Research and Development	Light Industrial	Industrial	Storage and Distribution	Total	Net			
Unit 61, Wimbledon Stadium Business Centre, Riverside Road	Earlsfield	2017/4930		Full	22/01/2018	0	0	0	0	187	187	0	0	0	0	10	10	177			
Units 14-25 Blades Court, 121 Deodar Road	Thamesfield	2019/2718		Full	26/09/2019	98	0	0	0	0	98	0	0	0	0	0	0	98			
Wimbledon Art Studios, 8, Riverside Yard	Earlsfield	2019/5226		Full	27/01/2020	0	0	580	0	0	580	0	0	0	580	0	580	0			
Wimbledon Art Studios, 8, Riverside Yard	Earlsfield	2019/5226	B1a/c dual	Full	27/01/2020	0	0	1,474	0	0	1,474	0	0	0	0	0	0	1,474			
Wimbledon Arts Studios, 7, Riverside Yard	Earlsfield	2019/4315		Full	26/11/2019	0	0	720	0	0	720	0	0	0	0	720	720	0			
York Road Business Centre, 55- 59 Lombard Road	St Mary's Park	2018/3776	PHASE 1	Full	18/04/2019	206	0	0	0	1,673	1,879	0	0	0	0	1,498	1,498	381			
Total						81,337	405	3,276	242	1,886	87,146	41,287	0	27,088	2,876	13,565	84,816	2			

# Business and Service, General Industrial and Storage or distribution Use Classes Schedule 1.4 Planning Permission

		Арр.									Floo	rspace (m <sup>:</sup>	²)					
Address	Ward	App.	Phase	Application Type	Decision Date			Gaiı	n					Loss	6			Net
				Type	Duit	Office	Research and Development	Light Industrial	Industrial	Storage and Distribution	Total	Office	Research and Development	Light Industrial	Industrial	Storage and Distribution	Total	Net
(north east of) Unit 72 Wimbledon Stadium Business Centre, Riverside Road	Earlsfield	2020/2350		Full	26/08/2020	0	0	43	322	44	409	0	0	0	0	0	0	409
1 East Hill	Fairfield	2019/2186		Full	23/08/2019	0	0	0	0	0	0	0	0	0	111	0	111	-111
1 East Hill	Fairfield	2019/2186	Amended commercial floorspace	Full	23/08/2019	46	0	0	0	0	46	0	0	0	0	0	0	46
10 Enterprise Way	Thamesfield	2020/2545		Full	10/09/2020	26	0	0	0	0	26	0	0	0	0	0	0	26
1023-1025 Garratt Lane	Tooting	2019/0866		Full	14/11/2019	0	0	0	0	0	0	635	0	0	0	0	635	-635
11 Barmouth Road	Wandsworth Common	2019/2033		Full	03/10/2019	0	0	0	0	0	0	89	0	0	0	0	89	-89
110 Upper Richmond Road	Thamesfield	2019/3800		Full	29/01/2020	0	0	80	0	0	80	0	0	51	0	0	51	29
11-25 and 41 47, Chatfield Road	St Mary's Park	2019/5484	Demlotion 41-47 Chatfield Road	Full	30/11/2020	0	0	0	0	0	0	0	0	0	0	684	684	-684
11-25 and 41 47, Chatfield Road	St Mary's Park	2019/5484	Demolition 11-25 Chatfield Road	Full	30/11/2020	0	0	0	0	0	0	0	0	0	0	329	329	-329
11-25 and 41 47, Chatfield Road	Tark	2019/5484	Internal Amenities Linked Block A & B	Full 3	30/11/2020	326	0	0	0	0	326	0	0	0	0	0	0	326
113 St Johns Hill		2019/0014		Full	28/06/2019	25	0	0	0	0	25	0	0	0	0	0	0	25
118a Disraeli Road	Thamesfield	2020/2528		Full	21/12/2020	0	0	0	0	0	0	0	0	0	214	0	214	-214
125 Lower Richmond Road	Thamesfield	2018/0359		Full	18/04/2018	0	0	0	0	0	0	0	0	0	88	0	88	-88

										Floo	rspace (m	2)					
Ward	App.	Phase						n						6			Net
			туре	Date	Office	Research and Development	Light Industrial	Industrial	Storage and Distribution	Total	Office	Research and Development	Light Industrial	Industrial	Storage and Distribution	Total	Net
Southfields	2020/2954		Full	17/03/2021	0	0	0	0	54	54	0	0	0	0	0	0	54
Latchmere	2019/3248		Full	18/06/2020	162	0	0	0	0	162	0	0	0	0	0	0	162
Earlsfield	2019/1426	Demolition	Full	26/07/2019	0	0	0	0	0	0	0	0	184	0	214	398	-398
Earlsfield	2019/1426		Full	26/07/2019	1,444	0	1,415	0	221	3,080	0	0	0	0	0	0	3,080
Earlsfield	2019/1427	Demolition	Full	26/07/2019	0	0	0	0	0	0	0	0	184	0	214	398	-398
Earlsfield	2019/1427	LEVEL 1	Full	26/07/2019	322	0	618	0	813	1,753	0	0	0	0	0	0	1,753
Furzedown	2020/0473	Demolition	Full	21/10/2020	0	0	0	0	0	0	0	0	1,419	0	0	1,419	-1,419
Tooting	2017/3316		Full	27/02/2018	0	0	0	0	0	0	0	0	0	541	0	541	-541
East Putney	2020/0407		Full	20/05/2020	33	0	0	0	0	33	0	0	0	0	0	0	33
Queenstown	2017/3404		Full	06/09/2017	0	0	0	0	73	73	0	0	0	0	0	0	73
Nightingale	2019/4923		Full	28/04/2020	0	0	0	0	0	0	0	0	0	0	25	25	-25
Bedford	2016/6122		Full	24/05/2017	124	0	0	0	0	124	224	0	0	0	0	224	-100
Bedford	2016/5804		Full	30/11/2016	0	0	0	0	0	0	0	0	0	0	131	131	-131
Thamesfield	2018/2166		Full	18/10/2019	0	0	0	0	0	0	0	0	548	0	0	548	-548
	Southfields Latchmere Earlsfield Earlsfield Earlsfield Earlsfield Earlsfield Earlsfield Gueenstown Augetingale Bedford	Southfields2020/2954Latchmere2019/3248Earlsfield2019/1426Earlsfield2019/1426Earlsfield2019/1427Earlsfield2019/1427Earlsfield2019/1427Furzedown2020/0473Tooting2017/3316East Putney2020/0407Queenstown2017/3404Nightingale2019/4923Bedford2016/6122	Southfields2020/2954Latchmere2019/3248Earlsfield2019/1426Earlsfield2019/1426Earlsfield2019/1427Earlsfield2019/1427Earlsfield2019/1427Earlsfield2019/1427Earlsfield2019/1427Earlsfield2019/1427Earlsfield2020/0473Earlsfield2020/0473Furzedown2020/0473Tooting2017/3316East Putney2020/0407Queenstown2017/3404Nightingale2019/4923	Southfields2020/2954FullLatchmere2019/3248FullEarlsfield2019/1426DemolitionFullEarlsfield2019/1426DemolitionFullEarlsfield2019/1427DemolitionFullEarlsfield2019/1427DemolitionFullEarlsfield2019/1427DemolitionFullEarlsfield2019/1427LEVEL 1FullFurzedown2020/0473DemolitionFullTooting2017/3316FullFullCueenstown2017/3404FullFullNightingale2019/4923FullFullBedford2016/6122FullFull	ward         App.         Phase         Type         Date           Southfields         2020/2954         Full         17/03/2021           Latchmere         2019/3248         Full         18/06/2020           Earlsfield         2019/1426         Demolition         Full         26/07/2019           Earlsfield         2019/1426         Demolition         Full         26/07/2019           Earlsfield         2019/1427         Demolition         Full         26/07/2019           Earlsfield         2019/1427         Demolition         Full         26/07/2019           Earlsfield         2019/1427         Demolition         Full         26/07/2019           Furzedown         2020/0473         Demolition         Full         26/07/2019           Furzedown         2020/0473         Demolition         Full         21/10/2020           Tooting         2017/3316         Full         20/05/2020         20/05/2020           Queenstown         2017/3404         Full         28/04/2020         28/04/2020           Bedford         2016/6122         Full         24/05/2017	ward         App.         Prase         Type         Date         Office           Southfields         2020/2954         Full         17/03/2021         0           Latchmere         2019/3248         Full         18/06/2020         162           Earlsfield         2019/1426         Demolition         Full         26/07/2019         0           Earlsfield         2019/1426         Demolition         Full         26/07/2019         1,444           Earlsfield         2019/1427         Demolition         Full         26/07/2019         0           Earlsfield         2019/1427         Demolition         Full         26/07/2019         0           Earlsfield         2019/1427         Demolition         Full         26/07/2019         322           Furzedown         2020/0473         Demolition         Full         21/10/2020         0           Fast Putney         2020/0407         Full         21/02/2018         0         333           Queenstown         2017/3404         Full         28/04/2020         0         0           Bedford         2016/6122         Full         24/05/2017         124	Ward         App.         Prase         Type         Date         Office         Research and Development           Southfields         2020/2954         Full         17/03/2021         0         0           Latchmere         2019/3248         Full         18/06/2020         162         0           Earlsfield         2019/1426         Demolition         Full         26/07/2019         0         0           Earlsfield         2019/1426         Demolition         Full         26/07/2019         1,444         0           Earlsfield         2019/1427         Demolition         Full         26/07/2019         1	Ward         App.         Phase         Type         Date         Office         Research and Development         Light Industrial           Southfields         2020/2954         Full         17/03/2021         0         0         0           Latchmere         2019/3248         Full         18/06/2020         162         0         0           Earlsfield         2019/1426         Demolition         Full         26/07/2019         0         0         0           Earlsfield         2019/1426         Demolition         Full         26/07/2019         1,444         0         1,415           Earlsfield         2019/1427         Demolition         Full         26/07/2019         0         0         0           Earlsfield         2019/1427         Demolition         Full         26/07/2019         322         0         618           Furzedown         2020/0473         Demolition         Full         21/10/2020         0         0         0           Toting         2017/3316         Full         20/05/2017         10         0         0         0           Queenstown         2017/3404         Full         28/04/2020         0         0         0         0	Ward         Ap.         Prase         Type         Date         Office         Research and Development         Ught Industrial         Industrial           Southfields         2020/2954         Full         17/03/2021         0         0         0         0           Latchmere         2019/3248         Full         18/06/2020         162         0         0         0           Earlsfield         2019/1426         Demolition         Full         26/07/2019         1.444         0         1.415         0           Earlsfield         2019/1427         Demolition         Full         26/07/2019         1.444         0         1.415         0           Earlsfield         2019/1427         Demolition         Full         26/07/2019         0 <td< td=""><td>Ward         App.         Prase         Type         Date         Control Research and Development         Light Industrial         Industrial         Storrage and Determined           Southfields         2020/2954         Full         17/03/2021         0         0         0         0         54           Latchmere         2019/3248         Full         18/06/2020         162         0</td><td>Ward         App.         Phase         Application Type         Decision Date         Cain         Cain         Comparison         <th< td=""><td>Ward         App.         Phase         Application Type         Decision Date         Gain         Control         Gain           Southfields         2020/2954         Full         17/03/2021         0         0         0         54         54         0           Latchmere         2019/3248         Full         18/06/2020         162         0         0         0         0         162         0           Latchmere         2019/3248         Full         18/06/2020         162         0         0         0         0         162         0           Eartsfield         2019/1426         Demolition         Full         26/07/2019         0         0         1,415         0         221         3,080         0           Eartsfield         2019/1426         Full         26/07/2019         1,444         0         1,415         0         221         3,080         0           Eartsfield         2019/1427         Demolition         Full         26/07/2019         0         0         0         0         0         0         0         0         0         0         0         0         0         0         0         0         0         0         0</td><td>Ward         Pape.         Pape.         Date         Office         Research and Lught         Industrial         Industrial         Industrial         Operationation         Office         Research and Lught           Southfields         2020/2394         Full         17/03/202         0</td><td>Ward         App         Phase         Application Type         Decision Date         Control Office         Control Description         Control Legit Industrial         Control Description         Control Description         Control Description         <thdescription< td=""><td>Ward         App         Phase         Appleation Type         Decision Data         Conce         Reservand Indexified         Conce         Reservand Decisioned         Conce         Conce         Conce         Reservand Decisioned         Conce         Conce         Conce         Conce         Conce         Conce         C</td><td>Werd         App.         Phase         Application Type         Decision Date         Casin         Conc.         Light Instruction         Light Instruction         Light Instruction         Light Instruction         Light Instruction         Light Instruction         Light Instruction         Light Instruction         Instruction         <th< td=""><td>Word         App.         Phase         Application Type         Description Data         Description (note)         <thdescription (note)         Description (note</thdescription </td></th<></td></thdescription<></td></th<></td></td<>	Ward         App.         Prase         Type         Date         Control Research and Development         Light Industrial         Industrial         Storrage and Determined           Southfields         2020/2954         Full         17/03/2021         0         0         0         0         54           Latchmere         2019/3248         Full         18/06/2020         162         0	Ward         App.         Phase         Application Type         Decision Date         Cain         Cain         Comparison         Comparison <th< td=""><td>Ward         App.         Phase         Application Type         Decision Date         Gain         Control         Gain           Southfields         2020/2954         Full         17/03/2021         0         0         0         54         54         0           Latchmere         2019/3248         Full         18/06/2020         162         0         0         0         0         162         0           Latchmere         2019/3248         Full         18/06/2020         162         0         0         0         0         162         0           Eartsfield         2019/1426         Demolition         Full         26/07/2019         0         0         1,415         0         221         3,080         0           Eartsfield         2019/1426         Full         26/07/2019         1,444         0         1,415         0         221         3,080         0           Eartsfield         2019/1427         Demolition         Full         26/07/2019         0         0         0         0         0         0         0         0         0         0         0         0         0         0         0         0         0         0         0</td><td>Ward         Pape.         Pape.         Date         Office         Research and Lught         Industrial         Industrial         Industrial         Operationation         Office         Research and Lught           Southfields         2020/2394         Full         17/03/202         0</td><td>Ward         App         Phase         Application Type         Decision Date         Control Office         Control Description         Control Legit Industrial         Control Description         Control Description         Control Description         <thdescription< td=""><td>Ward         App         Phase         Appleation Type         Decision Data         Conce         Reservand Indexified         Conce         Reservand Decisioned         Conce         Conce         Conce         Reservand Decisioned         Conce         Conce         Conce         Conce         Conce         Conce         C</td><td>Werd         App.         Phase         Application Type         Decision Date         Casin         Conc.         Light Instruction         Light Instruction         Light Instruction         Light Instruction         Light Instruction         Light Instruction         Light Instruction         Light Instruction         Instruction         <th< td=""><td>Word         App.         Phase         Application Type         Description Data         Description (note)         <thdescription (note)         Description (note</thdescription </td></th<></td></thdescription<></td></th<>	Ward         App.         Phase         Application Type         Decision Date         Gain         Control         Gain           Southfields         2020/2954         Full         17/03/2021         0         0         0         54         54         0           Latchmere         2019/3248         Full         18/06/2020         162         0         0         0         0         162         0           Latchmere         2019/3248         Full         18/06/2020         162         0         0         0         0         162         0           Eartsfield         2019/1426         Demolition         Full         26/07/2019         0         0         1,415         0         221         3,080         0           Eartsfield         2019/1426         Full         26/07/2019         1,444         0         1,415         0         221         3,080         0           Eartsfield         2019/1427         Demolition         Full         26/07/2019         0         0         0         0         0         0         0         0         0         0         0         0         0         0         0         0         0         0         0	Ward         Pape.         Pape.         Date         Office         Research and Lught         Industrial         Industrial         Industrial         Operationation         Office         Research and Lught           Southfields         2020/2394         Full         17/03/202         0	Ward         App         Phase         Application Type         Decision Date         Control Office         Control Description         Control Legit Industrial         Control Description         Control Description         Control Description         Description <thdescription< td=""><td>Ward         App         Phase         Appleation Type         Decision Data         Conce         Reservand Indexified         Conce         Reservand Decisioned         Conce         Conce         Conce         Reservand Decisioned         Conce         Conce         Conce         Conce         Conce         Conce         C</td><td>Werd         App.         Phase         Application Type         Decision Date         Casin         Conc.         Light Instruction         Light Instruction         Light Instruction         Light Instruction         Light Instruction         Light Instruction         Light Instruction         Light Instruction         Instruction         <th< td=""><td>Word         App.         Phase         Application Type         Description Data         Description (note)         <thdescription (note)         Description (note</thdescription </td></th<></td></thdescription<>	Ward         App         Phase         Appleation Type         Decision Data         Conce         Reservand Indexified         Conce         Reservand Decisioned         Conce         Conce         Conce         Reservand Decisioned         Conce         Conce         Conce         Conce         Conce         Conce         C	Werd         App.         Phase         Application Type         Decision Date         Casin         Conc.         Light Instruction         Light Instruction         Light Instruction         Light Instruction         Light Instruction         Light Instruction         Light Instruction         Light Instruction         Instruction         Instruction <th< td=""><td>Word         App.         Phase         Application Type         Description Data         Description (note)         <thdescription (note)         Description (note</thdescription </td></th<>	Word         App.         Phase         Application Type         Description Data         Description (note)         Description (note) <thdescription (note)         Description (note</thdescription 

				A	Dest						Floo	rspace (m <sup>:</sup>	2)					
Address	Ward	App.	Phase	Application Type	Decision Date			Gai	n	•				Loss	6	<b>.</b>		Net
						Office	Research and Development	Light Industrial	Industrial	Storage and Distribution	Total	Office	Research and Development	Light Industrial	Industrial	Storage and Distribution	Total	Net
206-212 Garratt Lane	Earlsfield	2018/5550		Full	25/01/2019	10	0	62	0	0	72	0	0	0	0	0	0	72
211 Garratt Lane	Earlsfield	2019/0968		Full	30/05/2019	22	0	0	0	0	22	0	0	0	0	0	0	22
212-218 Putney Bridge Road	Thamesfield	2020/1497		Full	22/06/2020	519	0	0	0	0	519	0	0	0	0	0	0	519
22 Hardwicks Square	Southfields	2020/1803		Full	06/08/2020	248	0	0	0	0	248	0	0	0	0	0	0	248
2-3 Greaves Place	Tooting	2019/4278		Full	26/11/2019	0	0	0	288	0	288	0	0	0	0	0	0	288
25 Pensbury Place	Queenstown	2020/2437		Full	31/12/2020	0	0	274	0	0	274	0	0	186	0	0	186	88
297-301 Balham High Road (1-9 Belgravia House, 301)	Bedford	2016/2397		Full	28/09/2016	0	0	0	0	0	0	62	0	0	0	0	62	-62
329-339 & 45-53 Putney Bridge Road & Putney High Street, Putney Bridge Road (The Blades)	Thamesfield	2020/1615	Demolitior	n Full	27/10/2020	0	0	0	0	0	0	1,797	0	0	0	0	1,797	-1,797
329-339 & 45-53 Putney Bridge Road & Putney High Street, Putney Bridge Road (The Blades)	Thamesfield	2020/1615	Commerci	ial Full	27/10/2020	1,519	0	0	0	0	1,519	0	0	0	0	0	0	1,519
3-4 Podmore Road	Fairfield	2018/4450		Full	12/11/2018	57	0	0	0	0	57	0	0	0	0	0	0	57

t Putney	Арр. 2017/3137 2020/4264	Phase	Application Type Full	Decision Date	Office	Research and	Gai Light	n					Loss	5			Net
t Putney				Duit	Office	Research and	Light										
t Putney			Full			Development	Industrial	Industrial	Storage and Distribution	Total	Office	Research and Development	Light Industrial	Industrial	Storage and Distribution	Total	Net
	2020/4264			24/10/2017	0	0	0	0	0	0	0	0	196	0	0	196	-196
sfield			Full	04/01/2021	22	0	0	0	0	22	0	0	0	0	0	0	22
	2019/3692		Full	18/11/2019	0	0	0	0	0	0	119	0	0	0	0	119	-119
am	2017/4217		Full	24/11/2017	76	0	0	0	0	76	0	0	0	121	0	121	-45
enstown	2015/6813	Demolition	Full	28/03/2019	0	0	0	0	0	0	0	0	0	1,224	3,209	4,433	-4,433
enstown	2015/6813	Block A	Full	28/03/2019	389	0	0	0	0	389	0	0	0	0	0	0	389
enstown	2015/6813	Block B	Full	28/03/2019	539	0	0	0	0	539	0	0	0	0	0	0	539
enstown	2015/6813	Block E	Full	28/03/2019	450	0	0	0	0	450	0	0	0	0	0	0	450
enstown	2015/6813	Blocks C and D	Full	28/03/2019	1,053	0	0	0	0	1,053	0	0	0	0	0	0	1,053
ing	2020/0472	Demolition	Full	08/10/2020	0	0	0	0	0	0	0	0	0	0	28	28	-28
ing	2020/0472	50	Full	08/10/2020	0	0	0	0	0	0	0	0	0	0	28	28	-28
hfields	2020/4022		Full	18/12/2020	901	0	0	0	0	901	0	0	0	0	0	0	901
	nstown nstown nstown nstown nstown g g	nstown       2015/6813         ng       2020/0472         ng       2020/0472	nstown2015/6813Demolitionnstown2015/6813Block Anstown2015/6813Block Bnstown2015/6813Block Enstown2015/6813Block Cnstown2015/6813Demolitionng2020/0472Demolitionng2020/047250	nstown2015/6813DemolitionFullnstown2015/6813Block AFullnstown2015/6813Block BFullnstown2015/6813Block EFullnstown2015/6813Block CFullnstown2015/6813Block SCFullng2020/0472DemolitionFull	Instown       2015/6813       Demolition       Full       28/03/2019         Instown       2015/6813       Block A       Full       28/03/2019         Instown       2015/6813       Block B       Full       28/03/2019         Instown       2015/6813       Block B       Full       28/03/2019         Instown       2015/6813       Block E       Full       28/03/2019         Instown       2015/6813       Block E       Full       28/03/2019         Instown       2015/6813       Block E       Full       28/03/2019         Instown       2015/6813       Blocks C       Full       28/03/2019         Ing       2020/0472       Demolition       Full       08/10/2020         Ing       2020/0472       50       Full       08/10/2020	Instown       2015/6813       Demolition       Full       28/03/2019       0         Instown       2015/6813       Block A       Full       28/03/2019       389         Instown       2015/6813       Block B       Full       28/03/2019       539         Instown       2015/6813       Block E       Full       28/03/2019       539         Instown       2015/6813       Block E       Full       28/03/2019       450         Instown       2015/6813       Block E       Full       28/03/2019       1,053         Instown       2015/6813       Block C       Full       28/03/2019       1,053         Ing       2020/0472       Demolition       Full       08/10/2020       0         Ing       2020/0472       50       Full       08/10/2020       0	Instown       2015/6813       Demolition       Full       28/03/2019       0       0         Instown       2015/6813       Block A       Full       28/03/2019       389       0         Instown       2015/6813       Block B       Full       28/03/2019       539       0         Instown       2015/6813       Block B       Full       28/03/2019       539       0         Instown       2015/6813       Block E       Full       28/03/2019       450       0         Instown       2015/6813       Block E       Full       28/03/2019       1,053       0         Instown       2015/6813       Block E       Full       28/03/2019       1,053       0         Instown       2015/6813       Block E       Full       28/03/2019       1,053       0         Instown       2015/6813       Blocks C       Full       08/10/2020       0       0         Ing       2020/0472       Demolition       Full       08/10/2020       0       0	Instown       2015/6813       Demolition       Full       28/03/2019       0       0       0         Instown       2015/6813       Block A       Full       28/03/2019       389       0       0         Instown       2015/6813       Block B       Full       28/03/2019       539       0       0         Instown       2015/6813       Block E       Full       28/03/2019       539       0       0         Instown       2015/6813       Block E       Full       28/03/2019       450       0       0         Instown       2015/6813       Block E       Full       28/03/2019       1,053       0       0         Instown       2015/6813       Block C       Full       28/03/2019       1,053       0       0         Instown       2015/6813       Block C       Full       28/03/2019       1,053       0       0         Ing       2020/0472       Demolition       Full       08/10/2020       0       0       0         Ing       2020/0472       50       Full       08/10/2020       0       0       0	Instown         2015/6813         Demolition         Full         28/03/2019         0	Instown         2015/6813         Demolition         Full         28/03/2019         0	Instown         2015/6813         Demolition         Full         28/03/2019         0	Instrum       2015/6813       Demolition       Full       28/03/2019       0	Instrum       2015/6813       Demolition       Full       28/03/2019       0	Instrom       2015/6813       Demolition       Full       28/03/2019       0	Instrom       2015/6813       Demolition       Fuil       28/03/2019       0       0       0       0       0       0       1.224         Instrom       2015/6813       Block A       Fuil       28/03/2019       389       0       0       0       389       0       0       389       0       0       389       0       0       389       0       0       389       0       0       389       0	Instorm       2015/86173       Demolition       Full       28/03/2019       0       0       0       0       0       0       0       0       1.224       3.209         Instorm       2015/86173       Block A       Full       28/03/2019       389       0       0       0       0       389       0       0       0       389       0       0       0       389       0       0       0       389       0       0       0       389       0       0       0       389       0       0       0       389       0       0       0       389       0       0       0       389       0       0       0       389       0	istown       2015/8613       Demolition       Full       28/03/2019       0       0       0       0       0       0       0       1,224       3,209       4,433         istown       2015/8613       Biock A       Full       28/03/2019       389       0       0       0       389       0       0       0       0       0       0       1,224       3,209       4,433         istown       2015/8613       Biock A       Full       28/03/2019       389       0       0       0       389       0

Address Ward App. Phase Application Decision Type Date Becarch and Light Storage and																		
Address	Ward	App.	Phase						n						6			Net
				Type	Duit	Office	Research and Development	Light Industrial	Industrial	Storage and Distribution	Total	Office	Research and Development	Light Industrial	Industrial	Storage and Distribution	Total	Net
525 Old Yorl Road	<sup>K</sup> Fairfield	2018/4157		Full	23/10/2018	0	0	0	0	0	0	24	0	0	0	0	24	-24
58a Selkirk Road	Tooting	2016/4807		Full	18/05/2017	0	0	0	0	0	0	0	0	95	0	0	95	-95
6-10 Ingate Place	Queenstown	2019/5266	Demolition	Full	01/07/2020	0	0	0	0	0	0	598	0	407	0	0	1,005	-1,005
6-10 Ingate Place	Queenstown	2019/5266		Full	01/07/2020	8,346	0	1,219	0	0	9,565	0	0	0	0	0	0	9,565
6-10 Ingate Place	Queenstown	2019/5266	B1a/c dual	Full	01/07/2020	1,474	0	0	0	0	1,474	0	0	0	0	0	0	1,474
62 West Hill	Fairfield	2018/0752		Full	27/04/2018	0	0	0	0	0	0	0	0	0	0	25	25	-25
63-65 Garratt Lane (1-27 Ketley House, 65)	Fairfield	2020/0752		Full	26/05/2020	43	0	0	0	0	43	0	0	0	0	0	0	43
65a Bramfield Road (145a Northcote Road)	Northcote	2019/2135		Full	23/09/2019	0	0	0	0	0	0	0	0	30	0	0	30	-30
666-678 Garratt Lane	Earlsfield	2018/2544		Full	18/07/2018	0	0	818	0	0	818	0	0	0	818	0	818	0
737 Garratt Lane	Earlsfield	2019/2018		Full	29/10/2019	0	0	0	0	0	0	230	0	0	0	0	230	-230
8 Ravensbury Terrace	Southfields	2016/5183		Full	01/11/2019	0	0	0	0	0	0	0	0	323	0	0	323	-323
91 St Johns Road	Northcote	2019/0843		Full	18/04/2019	0	0	0	0	49	49	0	0	0	0	20	20	29
916 Garratt Lane	Tooting	2020/3018		Full	30/10/2020	0	0	0	0	20	20	0	0	0	0	20	20	0
95 St Johns Hill	Fairfield	2020/5045		Full	12/03/2021	0	0	0	0	0	0	122	0	0	0	0	122	-122
Alexander House, 155 Merton Road		2017/4389		Full	29/09/2017	63	0	0	0	0	63	0	0	0	0	0	0	63
Arch 54-66, Portslade Road	Queenstown	2020/2430		Full	07/10/2020	0	0	0	0	209	209	0	0	0	0	178	178	31
Arch 658- 660, Portslade Road	Queenstown	2020/0600		Full	26/06/2020	0	0	135	135	135	405	0	0	0	0	0	0	405
Argylle House, 1a All Saints Passage	Fairfield	2016/7216		Full	30/01/2020	106	0	0	0	0	106	715	0	0	0	0	715	-609

					_						Floo	rspace (m <sup>a</sup>	2)					
Address	Ward	App.	Phase	Application	Decision			Gair	ı					Loss	;			
				Туре	Date	Office	Research and Development	Light Industrial	Industrial	Storage and Distribution	Total	Office	Research and Development	Light Industrial	Industrial	Storage and Distribution	Total	Net
B and Q Depot, Smugglers Way	Fairfield	2017/0580		Full	29/03/2019	5,754	0	0	0	0	5,754	0	0	0	0	0	0	5,754
Bank House, 250 Wimbledon Park Road	West Hill	2020/5053		Full	15/03/2021	145	0	0	0	0	145	199	0	0	0	0	199	-54
Battersea Business Centre, 99- 109 Lavender Hil	Shaftesbury	2019/5117		Full	14/04/2020	152	0	0	0	0	152	0	0	0	0	0	0	152
Battersea Park East, Queenstown Road (Battersea Exchange)	Queenstown	2014/4665	Block 10	Full	12/03/2015	26	0	0	0	0	26	0	0	0	0	0	0	26
Battersea Park East,	Queenstown	2014/4665	Viaducts	Full	12/03/2015	388	0	0	0	0	388	0	0	0	0	0	0	388
Battersea Park East, Queenstown Road (Battersea Exchange)	Queenstown	2019/4013	Block 2	Full	01/06/2020	75	0	0	0	0	75	0	0	0	0	0	0	75
(Battersea Exchange)	Queenstown	2019/4013	Block 3	Full	01/06/2020	82	0	0	0	0	82	0	0	0	0	0	0	82
Broadway Studio, 28 Tooting High Street	Tooting	2019/4907		Full	30/01/2020	97	0	0	0	0	97	0	0	0	0	0	0	97

											Floo	rspace (m	2)					
Address	Ward	App.	Phase	Application Type	Decision Date			Gai	n					Loss	5			Net
				Type	Date	Office	Research and Development	Light Industrial	Industrial	Storage and Distribution	Total	Office	Research and Development	Light Industrial	Industrial	Storage and Distribution	Total	Net
Brocklebank Health Centre, 249 Garratt Lane (and others), 229-247 Garratt Lane (Garratt Lane and Atheldene Regeneratio n Site)	Farlsfield	2017/4141	Phase 2 (commercia I)	a Full	31/07/2020	48	0	0	0	0	48	0	0	0	0	0	0	48
Car storage site rear of, 1 Kenlor Road		2018/4639		Full	26/11/2018	0	0	0	0	0	0	0	0	0	70	0	70	-70
Carlson Court, 116 Putney Bridge Road	Thamesfield	2020/2511	Change of Use	Full	04/09/2020	40	0	0	0	0	40	122	0	0	0	0	122	-82
Carlson Court, 116 Putney Bridge Road	Thamesfield	2020/2511	New Build	Full	04/09/2020	95	0	0	0	0	95	0	0	0	0	0	0	95
Clyde House (sainsbury's) 4 Enterprise Way	' Thamesfield	2018/5362		Full	14/01/2019	20	0	0	0	0	20	0	0	0	0	0	0	20
Earlsfield House, 1 Swaffield Road	Earlsfield	2017/4253		Full	19/10/2017	0	0	0	0	0	0	233	0	0	0	0	233	-233
Estate House, 225- 231 Upper Richmond Road	East Putney	2017/1804		Full	13/07/2017	0	0	0	0	0	0	0	0	0	0	69	69	-69
	St Mary's Park	2017/0745	Demolition	Full	05/12/2019	0	0	0	0	0	0	615	0	0	0	0	615	-615

											Floo	rspace (m²	)					
Address	Ward	App.	Phase	Application Type	Decision Date			Gaiı	n					Loss	;			Net
				1300	Duto	Office	Research and Development	Light Industrial	Industrial	Storage and Distribution	Total	Office	Research and Development	Light Industrial	Industrial	Storage and Distribution	Total	Net
Former Prices Candles Factory, 110 York Road	St Mary's Park	2017/0745	BUILDING 5	Full	05/12/2019	3,996	0	0	0	0	3,996	0	0	0	0	0	0	3,996
Former Prices Candles Factory, 110 York Road	St Mary's Park	2017/0745	BUILDING S 1, 2 & 3 (extn)		05/12/2019	3,653	0	0	0	0	3,653	0	0	0	0	0	0	3,653
Former Tooting Constitutiona I Bowling Club, 101a- 113 Tooting High Street (101a and 111-113 Tooting High Street)	Graveney	2019/4999	1	Full	11/08/2020	0	0	0	0	0	0	175	0	0	0	0	175	-175
Garage north of, 6 Thames Place	n s Thamesfield	2019/2158		Full	23/08/2019	30	0	0	0	0	30	0	0	0	0	0	0	30
Garages 1- 117, Culvert Court, 105 Culvert Roac	Latenmere	2018/1848		Full	29/08/2018	0	0	0	0	208	208	0	0	0	0	0	0	208
Garages at, 143 Byrne Road	Bedford	2020/0202		Full	22/04/2020	0	0	0	0	0	0	0	0	0	0	180	180	-180
Ground Floo 2 Duchess Court, 2 Dinsmore Road	r Balham	2020/2247		Full	12/10/2020	0	0	0	0	0	0	32	0	0	0	0	32	-32
Ground Floo South Wing The Grange, Bank Lane	<sup>r</sup> Roehampton and Putney Heath	2017/2937		Full	31/07/2017	263	0	0	0	0	263	0	0	0	0	0	0	263

											Floo	rspace (m <sup>2</sup>	2)					
Address	Ward	App.	Phase	Application	Decision Date			Gai	n					Loss	;			
				Туре	Date	Office	Research and Development	Light Industrial	Industrial	Storage and Distribution	Total	Office	Research and Development	Light Industrial	Industrial	Storage and Distribution	Total	Net
Ground floor 280 Earlsfield Road	Earlsfield	2017/5079		Full	18/05/2018	0	0	0	0	0	0	72	0	0	0	0	72	-72
Jessica House, Red Lion Square	Southfields	2020/1588		Full	30/06/2020	25	0	0	0	0	25	123	0	0	0	0	123	-98
Kiosk 2 right hand side outside East Putney Underground Station, Upper Richmond Road		2020/3395		Full	02/11/2020	0	0	0	0	0	0	3	0	0	0	0	3	-3
Land adjacent Bowling Green Pavillion, Clapham Common West Side	Balham	2020/0620		Full	22/04/2020	0	0	0	0	0	0	0	0	0	0	21	21	-21
Land Adjacent, 77 Festing Road (Embankme nt - embankment Studios)	Thamesfield	2020/2002		Full	08/03/2021	0	0	0	0	0	0	99	0	0	0	0	99	-99
Land rear of 163-165, 163 165 Mitcham Road	<sup>3.</sup> Graveney	2020/3342	Demolition	Full	03/11/2020	0	0	0	0	0	0	0	0	0	0	96	96	-96
Land rear of 319-321 (1a Burr road), 319-321 Merton Road	Southfields	2017/6506		Full	25/01/2018	40	0	59	0	0	99	0	0	0	0	59	59	40
Land rear of 59, 59 Marius Road	Nightingale	2019/2227		Full	17/07/2019	0	0	0	0	36	36	0	0	0	0	0	0	36

											Floo	rspace (m <sup>:</sup>	2)					
Address	Ward	App.	Phase	Application Type	Decision Date			Gai	n					Loss	;			
				Type	Date	Office	Research and Development	Light Industrial	Industrial	Storage and Distribution	Total	Office	Research and Development	Light Industrial	Industrial	Storage and Distribution	Total	Net
Land rear of, 94 Bolingbroke Grove	Northcote	2020/1262		Full	13/08/2020	0	0	0	0	0	0	0	0	0	0	24	24	-24
Livra UK Unit 6, Riverside Yard		2017/2095		Full	15/12/2017	530	0	0	190	190	910	0	0	0	0	0	0	910
Main Site, Ballymore, cent[?] (Embassy Gardens)	Queenstown	2020/0970	Plot A01	Outline	07/05/2020	86	0	0	0	0	86	0	0	0	0	0	0	86
Main Site, Ballymore, cent[?] (Embassy Gardens)	Queenstown	2019/3324	A01	Outline	03/12/2019	26,104	0	0	0	0	26,104	0	0	0	0	0	0	26,104
Main Site, Ballymore, cent[?] (Embassy Gardens)	Queenstown	2020/3139	A05	Outline	17/09/2020	252	0	0	0	0	252	0	0	0	0	0	0	252
Marketing Suite Unit C Kingfisher House Battersea Reach, Juniper Drive	St Mary's Park	2019/0021		Full	12/07/2019	642	0	0	0	0	642	0	0	0	0	0	0	642
Neals Nursery, Heathfield Road	Wandsworth Common	2020/3843		Full	19/01/2021	0	0	0	0	144	144	0	0	0	0	70	70	74
New Covent Garden Market, Nine Elms Lane (Combined Main Market, Entrance site and Thessaly College site)	Queenstown	2014/2810	Apex Site	Outline	11/02/2015	1,042	0	0	0	0	1,042	0	0	0	0	0	0	1,042

											Floo	rspace (m²	<sup>2</sup> )					
Address	Ward	Арр.	Phase	Application	Decision Date			Gai	n					Loss	;			
				Туре	Date	Office	Research and Development	Light Industrial	Industrial	Storage and Distribution	Total	Office	Research and Development	Light Industrial	Industrial	Storage and Distribution	Total	Net
New Covent Garden Market, Nine Elms Lane (Combined Main Market, Entrance site and Thessaly College site)	Queenstown	2014/2810	Entrance Site	Outline	11/02/2015	158	0	0	0	0	158	0	0	0	0	0	0	158
Havelock Terrace	Queenstown	2020/2837	Demolition	Full	08/03/2021	0	0	0	0	0	0	2,983	0	0	0	0	2,983	-2,983
Palmerston Court, 1-3 Havelock Terrace	Queenstown	2020/2837	Block A	Full	08/03/2021	6,125	0	0	0	0	6,125	0	0	0	0	0	0	6,125
Palmerston Court, 1-3 Havelock Terrace	Queenstown	2020/2837	Block D	Full	08/03/2021	1,756	0	0	0	0	1,756	0	0	0	0	0	0	1,756
Richmond Road	West Putney	2018/2218		Full	09/07/2018	0	0	0	0	6	6	0	0	0	0	14	14	-8
Railway Arches 85- 98, Queenstown Road	Queenstown	2018/1915		Full	26/11/2018	89	0	0	0	0	89	0	0	0	0	0	0	89
Ransomes Dock, 35-37 Parkgate Road (Ransomes Dock Business Centre)	St Mary's Park	2019/4915		Full	01/03/2021	369	0	0	0	0	369	351	0	0	0	0	351	18
Road	Southfields	2019/2365		Full	10/09/2019	0	0	0	0	0	0	68	0	0	0	0	68	-68
Rear of, 33 Duntshill Road	Earlsfield	2020/2486		Full	27/11/2020	0	0	0	0	0	0	17	0	0	0	0	17	-17

											Floo	rspace (m	²)					
Address	Ward	App.	Phase	Application Type	Decision Date			Gai	n					Loss	6			
				туре	Date	Office	Research and Development	Light Industrial	Industrial	Storage and Distribution	Total	Office	Research and Development	Light Industrial	Industrial	Storage and Distribution	Total	Net
Rear of, 795 Garratt Lane	Earlsfield	2020/2670		Full	18/11/2020	0	0	0	0	0	0	0	0	0	34	0	34	-34
Riverside Business Centre and Former Bingo Hall, Bendon Valley	Earlsfield	2018/4176	Riverside Factory (Building A)	Full )	23/12/2020	4,212	4,212	12,979	0	0	21,404	0	0	0	0	0	0	21,403
Riverside Business Centre and Former Bingo Hall, Bendon Valley	Earlsfield	2018/4176	Demlition	Full	23/12/2020	0	0	0	0	0	0	2,325	2,325	2,324	621	575	8,170	-8,170
Royal Mail Group Site, Ponton Road (Nine Elms Park)	l Queenstown	2019/2293	Plot A	Full	25/03/2020	16,039	0	0	0	0	16,039	0	0	0	0	0	0	16,039
Shell Savoy Filling Station, 262 York Road	St Mary's Park	2016/5329		Full	08/08/2017	61	0	0	0	0	61	0	0	0	0	0	0	61
Site of York Road, Winstanley Road (Part of Estate, York Gardens and Winstanley Estate)	Latchmere	2019/0024	Block 1A	Full	29/01/2021	18	0	0	0	0	18	0	0	0	0	0	0	18
Site of York Road, Winstanley Road (Part of Estate, York Gardens and Winstanley Estate)	Latchmere	2019/0024	Block 1B	Full	29/01/2021	256	0	0	0	0	256	0	0	0	0	0	0	256

											Floo	rspace (m <sup>2</sup>	2)					
Address	Ward	App.	Phase	Application				Gai	n					Loss	6			
				Туре	Date	Office	Research and Development	Light Industrial	Industrial	Storage and Distribution	Total	Office	Research and Development	Light Industrial	Industrial	Storage and Distribution	Total	Net
Site of York Road, Winstanley Road (Part of Estate, York Gardens and Winstanley Estate)	Latchmere	2019/0024	Block 5	Full	29/01/2021	49	0	0	0	0	49	0	0	0	0	0	0	49
Site of York Road, Winstanley Road (Part of Estate, York Gardens and Winstanley Estate)	Latchmere	2019/0024	Blocks 2-4 and 7-14	Full	29/01/2021	654	0	0	0	0	654	0	0	0	0	0	0	654
Site of York Road, Winstanley Road (Part of Estate, York Gardens and Winstanley Estate)	Latchmere	2019/0024	Blocks A-S	5 Full	29/01/2021	94	0	0	0	0	94	0	0	0	0	0	0	94
St Anthonys Court, 49 Foxbourne Road	Bedford	2019/0711		Full	15/04/2019	0	0	0	0	0	0	38	0	0	0	0	38	-38
Studio 4 Dovedale Studios, 465 Battersea Park Road	Latchmere	2018/3845		Full	18/12/2018	78	0	0	0	0	78	0	0	0	0	0	0	78
Tailors Court, 2 North Drive	Furzedown	2018/4051		Full	16/10/2018	0	0	0	0	0	0	44	0	0	0	0	44	-44
The London Mosque, 16 Gressenhall Road	East Putney	2015/6811		Full	23/12/2020	987	0	0	0	0	987	242	0	0	0	0	242	745

											Floo	rspace (m <sup>i</sup>	2)					
Address	Ward	App.	Phase	Application Type	Decision Date			Gai	n					Loss	5			Net
				Type	Duit	Office	Research and Development	Light Industrial	Industrial	Storage and Distribution	Total	Office	Research and Development	Light Industrial	Industrial	Storage and Distribution	Total	Net
The Mission Hall, Walkers Place	Thamesfield	2020/0137		Full	01/06/2020	0	0	0	0	0	0	146	0	0	0	0	146	-146
The Studio, 1c Moring Road	Graveney	2020/0797		Full	27/04/2020	0	0	0	0	0	0	36	0	0	0	0	36	-36
The Studio, 81 Elmfield Road	Bedford	2020/5071		Full	24/03/2021	0	0	0	0	0	0	23	0	0	0	0	23	-23
Tideway Industrial Estate, 87 Kirtling Street (Riverlight)	Queenstown	2020/2935	Riverlight 4 (Block C)	Full	07/09/2020	185	0	0	0	0	185	0	0	0	0	0	0	185
Tigon Scaffolding Parkfield Industrial Estate, Culvert Place	Queenstown	2018/5827		Full	31/01/2019	0	0	154	154	154	462	0	0	0	0	440	440	22
Unit 1 Dolphin House, Smugglers Way	Fairfield	2020/0892		Full	18/06/2020	891	0	0	0	0	891	0	0	0	0	0	0	891
Unit 32 -34 The Swan Centre, Rosemary Road	Earlsfield	2019/3200		Full	27/09/2019	0	0	198	0	0	198	0	0	0	0	0	0	198
Unit 39a and 49B Meridiar House, Juniper Drive	n St Mary's Park	2017/1411		Full	24/05/2017	0	0	0	0	0	0	87	0	0	0	0	87	-87
Unit 8, 102- 108 Stewarts Road	Queenstown	2019/2140		Full	10/09/2019	0	0	127	127	126	380	0	0	0	0	0	0	380
Unit C, Molasses House, Clove Hitch Quay (Plantation Wharf)	St Mary's Park	2019/4818		Full	26/03/2020	310	0	0	0	0	310	0	0	0	0	0	0	310

											Floo	rspace (m <sup>2</sup>	2)					
Address	Ward	Арр.	Phase	Application	Decision Date			Gai	n					Los	5			
				Туре	Date	Office	Research and Development	Light Industrial	Industrial	Storage and Distribution	Total	Office	Research and Development	Light Industrial	Industrial	Storage and Distribution	Total	Net
Unit M303A Trident Business Centre, 89 Bickersteth Road	Graveney	2017/1524		Full	15/05/2017	0	0	0	0	0	0	8	0	0	0	0	8	-8
York Road Business Centre, 55- 59 Lombard Road	St Mary's Park	2018/3776	PHASE 2	Full	18/04/2019	487	0	0	0	0	487	0	0	0	0	0	0	487
Total						94,748	4,212	18,181	1,216	2,482	120,840	12,656	2,325	5,947	3,842	6,653	31,423	89,416

## Business and Service, General Industrial and Storage or distribution Use Classes Schedule 1.5 Prior Approval / Certificate of Lawful Development

											Flo	orspace (	m²)					
Address	Ward	App.	Phase	Application Type	Decision Date			Gain						Loss	;			
				Type	Date	Office	Research and Development	Light Industrial	Industrial	Storage and Distribution	Total	Office	Research and Development	Light Industrial	Industrial	Storage and Distribution	Total	Net
1 Leeward House, Square Rigger Row (Plantation Wharf)	St Mary's Park	2020/0682		Prior Approval	17/04/2020	0	0	0	0	0	0	48	0	0	0	0	48	-48
158-160 Balham High Road	n Balham	2017/5299		Prior Approval	20/11/2017	0	0	0	0	0	0	202	0	0	0	0	202	-202
163-165 Tooting High Street	Graveney	2020/3749		Prior Approval	26/11/2020	0	0	0	0	0	0	97	0	0	0	0	97	-97
1st Floor, 8A Balham Station Roac	Balham	2018/2875		Prior Approval	30/07/2018	0	0	0	0	0	0	46	0	0	0	0	46	-46
27-31 Roehampton High Street	Roehampton and Putney Heath	2020/3016		Prior Approval	06/10/2020	197	0	0	0	0	197	0	0	0	0	0	0	197
5 St Georges Court, 131 Putney Bridge Road	Thamesfield	2017/0261		Prior Approval	14/03/2017	0	0	0	0	0	0	66	0	0	0	0	66	-66
88 Grayshoti Road	t Shaftesbury	2020/2606		Prior Approval	10/09/2020	0	0	0	0	0	0	108	0	0	0	0	108	-108
900 Garratt Lane	Tooting	2018/5949		Prior Approval	30/01/2019	0	0	0	0	0	0	56	0	0	0	0	56	-56
Bright Cook House, 139 Upper Richmond Road	East Putney	2018/6128		Prior Approval	31/01/2019	0	0	0	0	0	0	167	0	0	0	0	167	-167
East & West 1,2,3,4, & 8, Square Rigger Row (Plantation Wharf)	St Mary's	2020/0686		Prior Approval	17/04/2020	0	0	0	0	0	0	510	0	0	0	0	510	-510

											Flo	oorspace (	m²)					
Address	Ward	App.	Phase	Application Type	Decision Date			Gain						Loss	5			Net
				1900	Duto	Office	Research and Development	Light Industrial	Industrial	Storage and Distribution	Total	Office	Research and Development	Light Industrial	Industrial	Storage and Distribution	Total	Net
Glassmill 1, 1 Battersea Bridge Road	St Mary's Park	2018/1311		Prior Approval	03/05/2018	0	0	0	0	0	0	3,200	0	0	0	0	3,200	-3,200
Ground Floor 2 Duchess Court, 2 Dinsmore Road	Balham	2019/1643		Prior Approval	05/06/2019	0	0	0	0	0	0	73	0	0	0	0	73	-73
Rear of, 418 Garratt Lane	Earlsfield	2021/0128		Certificate of Lawful Development	05/03/2021	0	0	0	0	0	0	50	0	0	0	0	50	-50
Reef House, Coral Row (Plantation Wharf)	St Mary's Park	2016/2444		Prior Approval	28/06/2016	0	0	0	0	0	0	134	0	0	0	0	134	-134
Reef House, Coral Row (Plantation Wharf)	St Mary's Park	2016/3441		Prior Approval	10/08/2016	0	0	0	0	0	0	268	0	0	0	0	268	-268
Reef House, Coral Row (Plantation Wharf)	St Mary's Park	2016/3873		Prior Approval	25/08/2016	0	0	0	0	0	0	133	0	0	0	0	133	-133
Ross Court, 81 Putney Hill	East Putney	2019/0435		Prior Approval	29/03/2019	0	0	0	0	0	0	0	0	0	0	80	80	-80
Spice Court, Ivory Square (Plantation Wharf)		2016/2396		Prior Approval	22/06/2016	0	0	0	0	0	0	245	0	0	0	0	245	-245
Spice Court, Ivory Square (Plantation Wharf)		2016/3445		Prior Approval	22/08/2016	0	0	0	0	0	0	216	0	0	0	0	216	-216
Spice Court, Ivory Square (Plantation Wharf)		2016/3447		Prior Approval	10/08/2016	0	0	0	0	0	0	280	0	0	0	0	280	-280
Spice Court, Ivory Square (Plantation Wharf)		2016/3870		Prior Approval	25/08/2016	0	0	0	0	0	0	253	0	0	0	0	253	-253

											Flo	orspace (	m²)					
Address	Ward	App.	Phase	Application Type	Decision Date			Gain						Loss	;			Nut
				туре	Date	Office	Research and Development	Light Industrial	Industrial	Storage and Distribution	Total	Office	Research and Development	Light Industrial	Industrial	Storage and Distribution	Total	Net
Studio 2 Dovedale Studios, 465 Battersea Park Road	i Latchmere	2016/5215		Prior Approval	09/11/2016	0	0	0	0	0	0	101	0	0	0	0	101	-101
Studio 5 Dovedale Studios, 465 Battersea Park Road	i Latchmere	2016/5219		Prior Approval	09/11/2016	0	0	0	0	0	0	59	0	0	0	0	59	-59
Unit 1, Ivory House, Clove Hitch Quay (Plantation Wharf)		2020/0301		Prior Approval	16/03/2020	0	0	0	0	0	0	170	0	0	0	0	170	-170
Unit 11-12 Ransomes Dock Business Centre, 35- 37 Parkgate Road (Ransomes Dock Business Centre)	St Mary's Park	2018/0816		Prior Approval	05/04/2018	0	0	0	0	0	0	125	0	0	0	0	125	-125
Unit 15 Ransomes Dock Business Centre, 35- 37 Parkgate Road (Ransomes Dock Business Centre)	St Mary's Park	2018/0815		Prior Approval	06/04/2018	0	0	0	0	0	0	123	0	0	0	0	123	-123

											Flo	orspace	(m²)					
Address	Ward	App.	Phase	Application Type	Decision Date			Gain						Loss	5			Net
				Type	Date	Office	Research and Development	Light Industrial	Industrial	Storage and Distribution	Total	Office	Research and Development	Light Industrial	Industrial	Storage and Distribution	Total	Net
Unit 16 Ransomes Dock Business Centre, 35- 37 Parkgate Road (Ransomes Dock Business Centre)	St Mary's Park	2018/1606		Prior Approval	14/05/2018	0	0	0	0	0	0	155	0	0	0	0	155	-155
Unit 19 Ransomes Dock Business Centre, 35- 37 Parkgate Road (Ransomes Dock Business Centre)	St Mary's Park	2018/0813		Prior Approval	06/04/2018	0	0	0	0	0	0	170	0	0	0	0	170	-170
Unit 2 Windward House, Square Rigger Row (Plantation Wharf)	St Mary's Park	2020/0683		Prior Approval	17/04/2020	0	0	0	0	0	0	61	0	0	0	0	61	-61
Unit 21-24, 35-37 Parkgate Road (Ransomes Dock Business Centre)	St Mary's Park	2018/0812		Prior Approval	05/04/2018	0	0	0	0	0	0	89	0	0	0	0	89	-89
Unit 25-28 Ransomes Dock, 35-37 Parkgate Road (Ransomes Dock Business Centre)	St Mary's Park	2014/3470	Flat 12	Prior Approval	19/08/2014	0	0	0	0	0	0	140	0	0	0	0	140	-140

											Flo	orspace (	m²)					
Address	Ward	App.	Phase	Application	Decision			Gain						Loss	;			
				Туре	Date	Office	Research and Development	Light Industrial	Industrial	Storage and Distribution	Total	Office	Research and Development	Light Industrial	Industrial	Storage and Distribution	Total	Net
Unit 3 & 20 Ransomes Dock Business Centre, 35- 37 Parkgate Road (Ransomes Dock Business Centre)	St Mary's Park	2015/7662	Apartment 3	Prior Approval	14/03/2016	0	0	0	0	0	0	37	0	0	0	0	37	-37
Unit 3 Taylors Yard 67 Alderbrook Road	l, Balham	2018/6143		Prior Approval	30/01/2019	0	0	0	0	0	0	153	0	0	0	0	153	-153
Unit 7-10 Ransomes Dock Business Centre, 35- 37 Parkgate Road (Ransomes Dock Business Centre)	St Mary's Park	2018/0817		Prior Approval	06/04/2018	0	0	0	0	0	0	195	0	0	0	0	195	-195
Unit A, Molasses House, Clove Hitch Quay (Plantation Wharf)	St Mary's Park	2019/5440		Prior Approval	30/03/2020	0	0	0	0	0	0	64	0	0	0	0	64	-64
Unit B, Molasses House, Clove Hitch Quay (Plantation Wharf)	St Mary's Park	2020/0478		Prior Approval	30/03/2020	0	0	0	0	0	0	303	0	0	0	0	303	-303
Unit D, Molasses House, Clove Hitch Quay (Plantation Wharf)	St Mary's Park	2020/0490		Prior Approval	30/03/2020	0	0	0	0	0	0	178	0	0	0	0	178	-178

					_						Flo	orspace (	m²)					
Address	Ward	App.	Phase	Application Type	Decision Date			Gain						Loss	6			Net
				Type	Date	Office	Research and Development	Light Industrial	Industrial	Storage and Distribution	Total	Office	Research and Development	Light Industrial	Industrial	Storage and Distribution	Total	Net
Units 1, 9 & 10 Port House, Square Rigger Row (Plantation Wharf)	St Mary's	2020/0684		Prior Approval	17/04/2020	0	0	0	0	0	0	135	0	0	0	0	135	-135
Units 14 to 19 Blades Court, 121 Deodar Road	Thamesfield	2016/4253		Prior Approval	16/09/2016	0	0	0	0	0	0	534	0	0	0	0	534	-534
Units 2, 3, 4, 5, 6, & 7 Leeward House, Square Rigger Row (Plantation Wharf)	St Mary's Park	2020/0685		Prior Approval	17/04/2020	0	0	0	0	0	0	287	0	0	0	0	287	-287
Units 21,22 & 23 Ransomes Dock, 35-37 Parkgate Road (Ransomes Dock Business Centre)	St Mary's Park	2017/3103		Prior Approval	14/07/2017	0	0	0	0	0	0	264	0	0	0	0	264	-264
Units 2-8 & 11-14 Port House, Square Rigger Row (Plantation Wharf)	St Mary's Park	2020/0680		Prior Approval	17/04/2020	0	0	0	0	0	0	709	0	0	0	0	709	-709
Units 3 to 8 Windward House, Square Rigger Row	St Mary's Park	2020/0679		Prior Approval	17/04/2020	0	0	0	0	0	0	389	0	0	0	0	389	-389

											Flo	orspace (	n²)					
Address	Ward	App.	Phase	Application				Gain						Loss	;			
				Туре	Date	Office	Research and Development	Light Industrial	Industrial	Storage and Distribution	Total	Office	Research and Development	Light Industrial	Industrial	Storage and Distribution	Total	Net
Units 3,4,5,6,7, & 8 Windward House, Square Rigger Row (Plantation Wharf)	St Mary's Park	2016/2392		Prior Approval	22/06/2016	0	0	0	0	0	0	389	0	0	0	0	389	-389
Units 5, 6 and 14 Ransomes Dock Business Centre, 35- 37 Parkgate Road (Ransomes Dock Business Centre)		2016/4839		Prior Approval	13/10/2016	0	0	0	0	0	0	283	0	0	0	0	283	-283
Total						197	0	0	0	0	197	11,265	0	0	0	80	11,345	-11,148

## Business and Service, General Industrial and Storage or distribution Use Classes Schedule 1.6 Permission Pending Legal Agreement

											Floor	space (m²)						
Address	Ward	Арр.	Phase	Application	Decision			Gai	n					Los	6 <b>S</b>			
				Туре	Date	Office	Research and Development	Light Industrial	Industrial	Storage and Distribution	Total	Office	Research and Development	Light Industrial	Industrial	Storage and Distribution	Total	Net
31-43 Putney High Street	<sup>/</sup> Thamesfield	2017/5724		Pending Legal Agreement		403	0	0	0	0	403	460	0	0	0	0	460	-57
96-108 Upper Tooting Road	Tooting	2019/2869	Demolition	Pending Legal Agreement		0	0	0	0	0	0	315	0	0	0	0	315	-315
96-108 Upper Tooting Road	Tooting	2019/2869	GROUND FLOOR	Pending Legal Agreement		174	0	0	0	0	174	0	0	0	0	0	0	174
Developmen Site of Alton Estate, Danebury Avenue (Alton Estate)	t Roehampton and Putney Heath	2019/2516	Existing	Pending Legal Agreement		0	0	0	0	0	0	426	0	0	0	0	426	-426
Developmen Site of Alton Estate, Danebury Avenue (Alton Estate)	t Roehampton and Putney Heath	2019/2516	Block O	Pending Legal Agreement		643	0	0	0	0	643	0	0	0	0	0	0	643
Developmen Site of Alton Estate, Danebury Avenue (Alton Estate)	t Roehampton and Putney Heath	2019/2516	Blocks D-J	Pending Legal Agreement		266	0	0	0	0	266	0	0	0	0	0	0	266
Ferrier Stree Industrial Estate and 322 Old York Road, 1 Ferrier Stree	Fairfield	2018/5669		Pending Legal Agreement		5,078	0	5,826	0	0	10,904	0	0	3,559	0	0	3,559	7,345
Homebase, Swandon Way	Fairfield	2020/0011	Commercial	Pending Legal Agreement		586	0	0	0	0	586	0	0	0	0	0	0	586
Total						7,150	0	5,826	0	0	12,976	1,201	0	3,559	0	0	4,760	8,216

# Business and Service, General Industrial and Storage or distribution Use Classes Schedule 1.7 Temporary Permissions

											Flo	oorspace (n	n²)					
				Application	Decision			Gain						Loss				
Address	Ward	Арр.	Phase	Туре	Date	Office	Research and Development	Light Industrial	Industrial	Storage and Distribution	Total	Office	Research and Development	Light Industrial	Industrial	Storage and Distribution	Total	Net
South London Mail Sorting Centre, 53 Nine Elms Lane	Queenstown	2018/5518		Full	13/02/2019											9,000	9,000	-9,000
Western Riverside Transfer Station, Smugglers Way (Feathers Wharf)	Fairfield	2015/4784		Full	23/11/2016					4,475	4,475					6,675	6,675	-2,200
Ram Brewery, Capital Studios & Duvall Works, Ram Street/Armou ry Way/Wands worth High Street (The Ram Quarter)	ı Fairfield	2019/1337	Capital Studios 13 Wandsworth Plain Phase 2 Ram Brewery	Full	20/05/2019							2,257					2,257	-2,257
and land rear of, 100 York Road	St Mary's Park	2019/0982		Full	16/10/2019	185				185	370							370
Wentworth House, Dormay Street (Watergate Wharf)	Fairfield	2020/2618		Full	10/09/2020							171					171	-171
Ferrier Industrial Estate, 4 Ferrier Street	Fairfield	2020/2113		Full	06/12/2020							190					190	-190
St Andrews Church, Garratt Lane	Earlsfield	2020/2868		Full	15/10/2020					30	30							30

												Flo	orspace (	m²)					
		Ward Ann Phase ''							Gain	ı					Loss				
Addre	ess	Ward	Арр.	Phase	Туре	Decision Date	Office	Research and Development	Light Industrial	Industrial	Storage and Distribution	Total	Office	Research and Development	Light Industrial	Industrial	Storage and Distribution	Total	Net
Total							185				4,690	4,875	2,618				15,675	18,293	-13,418

## Retail Use Classes Schedule 2.1a Completed in 2019/20 and Occupied

											Flo	orspace (r	n²)					
Address	Ward	App.	Phase	Application				Gai	ı					Los	S			
Address	Ward		Thuse	Туре	Date	Shops	Financial and Res Professional	staurants and Cafes	Drinking Establishments	Hot Food Takeaways	Total	Shops	Financial and Res Professional	taurants and Cafes	Drinking Establishments	Hot Food Takeaways	Total	Net
11 Chestnut Grove	Nightingale	2018/1879		Full	12/06/2018	26	0	0	0	0	26	87	0	0	0	0	87	-61
Road	Northcote	2019/3621		Full	25/10/2019	50	0	0	0	0	50	100	0	0	0	0	100	-50
121-135 Putney High Street	Thamesfield	2017/6286		Full	12/01/2018	0	0	0	0	0	0	99	0	0	0	0	99	-99
130 Brookwood Road	Southfields	2019/1175		Full	18/06/2019	0	0	0	0	0	0	0	53	0	0	0	53	-53
137 Putney Bridge Road	Thamesfield	2016/7080		Full	01/02/2017	0	0	0	0	0	0	48	0	0	0	0	48	-48
Road	Bedford	2017/5042		Full	04/12/2017	0	0	119	0	0	119	119	0	0	0	0	119	0
181 Northcote Road	Northcote	2019/3223		Full	02/10/2019	0	0	0	0	0	0	91	0	0	0	0	91	-91
190-192 Lavender Hill	Shaftesbury	2019/1409		Full	24/05/2019	0	0	0	0	0	0	142	0	0	0	0	142	-142
195-197 Lower Richmond Road	Thamesfield	2018/5414		Full	04/07/2019	66	0	0	140	0	206	205	0	0	0	0	205	1
199B Upper Richmond Road	East Putney	2018/5262		Full	01/05/2019	40	0	0	0	0	40	82	0	0	0	0	82	-42
2 Bellevue Parade, Bellevue Road	Nightingale	2016/7340		Full	25/04/2017	0	0	0	0	0	0	86	0	0	0	0	86	-86
208-214 York Road and, 4 Chatfield Road	St Mary's Park	2014/4626		Full	24/06/2015	362	0	0	0	0	362	0	0	0	0	0	0	362
21 Upper Tooting Road	Bedford	2019/2118		Full	29/07/2019	0	0	0	0	0	0	0	98	0	0	0	98	-98
219 Garratt Lane	Earlsfield	2019/2982		Full	18/11/2019	0	0	50	0	0	50	50	0	0	0	0	50	0

											Flo	orspace (r	n²)					
Address	Ward	App.	Phase	Application				Gaiı	ı					Los	S			
Address	Ward		Thuse	Туре	Date	Shops	Financial and Res Professional	taurants and Cafes	Drinking Establishments	Hot Food Takeaways	Total	Shops	Financial and Ro Professional	estaurants and Cafes	Drinking Establishments	Hot Food Takeaways	Total	Net
22 Ritherdon Road	Bedford	2019/3992		Full	08/11/2019	0	0	0	0	0	0	25	0	0	25	0	50	-50
225 Merton Road	Southfields	2019/1979		Certificate of Lawfull Development	30/07/2019	65	0	0	0	0	65	0	65	0	0	0	65	0
239 Wimbledon Park Road	Southfields	2016/4971		Full	15/12/2016	34	0	0	0	0	34	0	0	0	0	0	0	34
240 Wimbledon Park Road	Southfields	2018/4973		Prior Approval	07/12/2018	40	0	0	0	0	40	87	0	0	0	0	87	-47
241 Wimbledon Park Road	Southfields	2016/3337		Prior Approval	04/08/2016	0	49	0	0	0	49	0	97	0	0	0	97	-48
243 Wimbledon Park Road	Southfields	2018/4970		Prior Approval	07/12/2018	40	0	0	0	0	40	87	0	0	0	0	87	-47
243-251 Putney Bridge Road	Thamesfield	2018/3527		Full	19/10/2018	0	0	190	0	0	190	0	0	0	0	0	0	190
257 Putney Bridge Road	Thamesfield	2017/3227		Full	05/10/2017	0	0	0	0	0	0	0	0	91	0	0	91	-91
269 Putney Bridge Road	Thamesfield	2017/6712		Full	13/03/2018	46	0	0	0	0	46	164	0	0	0	0	164	-118
276 Battersea Park Road	St Mary's Park	2016/2862		Full	13/07/2016	6	0	0	0	0	6	0	0	0	0	0	0	6
281 Lavender Hill	Northcote	2016/6295		Full	27/02/2017	116	0	116	0	0	232	0	0	232	0	0	232	0
33 Bellevue Road	Nightingale	2018/6124		Full	07/03/2019	0	0	0	0	0	0	116	0	0	0	0	116	-116
Road	East Putney	2019/1741		Prior Approval	13/06/2019	0	0	85	0	0	85	85	0	0	0	0	85	0
362 Old York Road		2017/5907		Full	20/12/2017	0	0	236	0	0	236	0	0	238	0	0	238	-2
363 Old York Road	Fairfield	2017/6877		Full	19/03/2018	0	0	134	0	0	134	0	0	196	0	0	196	-62
37 Garratt Lane	Fairfield	2018/4173		Full	19/11/2018	0	0	0	0	0	0	1,027	0	0	0	0	1,027	-1,027

											Flo	orspace (r	n²)					
Address	Ward	App.	Phase	Application				Gai	า					Los	s			
Address	Ward	<u>л</u> рр.	Thuse	Туре	Date	Shops	Financial and Res Professional	taurants and Cafes	Drinking Establishments	Hot Food Takeaways	Total	Shops	Financial and Res Professional	taurants and Cafes	Drinking Establishments	Hot Food Takeaways	Total	Net
393 Tildesley Road	West Putney	2019/4987	,	Full	13/01/2020	0	0	0	0	0	0	83	0	0	0	0	83	-83
41-43 Bedford Hill	Balham	2016/3682	2	Prior Approval	15/08/2016	0	0	150	0	0	150	150	0	0	0	0	150	0
43 Leverson Street	Furzedown	2018/1169	)	Full	03/05/2018	0	0	0	0	0	0	58	0	0	0	0	58	-58
46 Webbs Road	Northcote	2019/2598	3	Full	08/08/2019	27	0	0	0	0	27	87	0	0	0	0	87	-60
47b Upper Tooting Road	Bedford	2019/0368	}	Full	02/05/2019	0	0	33	0	0	33	33	0	0	0	0	33	0
5 Ryeland Boulevard (The Ram Quarter)	Fairfield	2019/1139	)	Full	31/05/2019	0	0	0	0	0	0	0	0	150	150	0	300	-300
505 Old York Road	Fairfield	2019/2311		Full	22/07/2019	0	0	0	0	0	0	65	0	0	0	0	65	-65
528-536 Garratt Lane	Earlsfield	2017/2903	8 Residentia	ıl Full	24/11/2017	0	0	0	0	0	0	214	0	0	0	0	214	-214
593 Garratt Lane	Earlsfield	2018/4077	,	Full	14/11/2018	24	0	0	0	0	24	88	0	0	0	0	88	-64
62 St Johns Road	Northcote	2017/6849	)	Full	29/03/2018	215	0	0	0	0	215	343	0	0	0	0	343	-128
6A Frensham Drive (Sarmata Deli)	Roehampton and Putney Heath	2018/1826	6	Prior Approval	31/05/2018	0	0	48	0	0	48	48	0	0	0	0	48	0
7 Chivers Passage (The Ram Quarter)	Fairfield	2019/4194	ļ	Full	19/11/2019	0	0	0	0	0	0	99	0	0	0	0	99	-99
70 Upper Tooting Road	Tooting	2019/1261		Full	15/05/2019	0	0	0	0	0	0	39	0	0	0	0	39	-39
71 Lavender Hill	Shaftesbury	2014/3755	5	Full	25/11/2014	70	0	0	0	0	70	99	0	0	0	0	99	-29
75 Upper Tooting Road	Tooting	2019/1309	)	Full	17/05/2019	0	0	0	0	0	0	48	0	0	0	0	48	-48
849 Garratt Lane	Earlsfield	2020/1911		Full	16/07/2020	0	0	0	0	0	0	82	0	0	0	0	82	-82
9 Hildreth Street	Balham	2019/4544	ļ	Full	03/02/2020	0	0	0	91	0	91	0	0	91	0	0	91	0

											Flo	orspace (r	n²)					
Address	Ward	Ann	Phase	Application	Decision			Gai	n					Los	S			
Address	waru	Арр.	FildSe	Туре	Date	Shops	Financial and Ro Professional	estaurants and Cafes	Drinking Establishments	Hot Food Takeaways	Total	Shops	Financial and Re Professional		Drinking Establishments	Hot Food Takeaways	Total	Net
915 Garratt Lane	Tooting	2017/5094		Full	08/12/2017	47	0	0	0	0	47	68	0	0	0	0	68	-21
93-95 St Johns Road	Northcote	2018/6037		Full	14/02/2019	0	600	0	0	0	600	600	0	0	0	0	600	0
96 Moyser Road	Furzedown	2017/5308		Full	20/11/2017	0	0	0	0	0	0	183	0	0	0	0	183	-183
99 Battersea Rise	Northcote	2019/0869		Full	01/07/2019	34	0	0	0	0	34	34	0	0	0	0	34	0
Basement & Ground Floor, 130 Putney High Street	Thamesfield	2018/0559		Full	04/04/2018	0	0	0	0	0	0	0	150	0	0	0	150	-150
Blocks M & N Part of units 42 & 43, Juniper Drive	St Mary's Park	2018/0297		Full	30/05/2018	58	58	58	0	0	174	72	72	73	0	0	217	-43
Ground floor flat, 38a Upper Richmond Road	East Putney	2016/6876		Prior Approval	26/01/2017	0	0	0	0	0	0	40	0	0	0	0	40	-40
ground floor, 176 Northcote Road	Northcote	2019/0851		Full	18/04/2019	0	0	0	0	0	0	116	0	0	0	0	116	-116
Ground floor 95-97 Moyser Road	Furzedown	2020/0276		Full	22/03/2020	59	0	0	0	0	59	0	0	118	0	0	118	-59
Gwynneth Morgan Day Centre, 50- 52 East Hill	Fairfield	2016/3761		Full	21/09/2017	0	0	0	0	0	0	77	0	0	0	0	77	-77
Side alleyway, 74 Battersea Rise	Northcote	2019/0108		Full	30/04/2019	0	0	58	0	58	116	0	0	116	0	0	116	0
The Bedford, 77 Bedford Hill		2018/0263		Full	15/03/2018	0	0	0	2,056	0	2,056	0	0	0	2,047	0	2,047	9

											Floo	orspace (r	n²)					
Address	Ward	App.	Phase	Application	Decision			Gaiı	ı					Los	S			
Address	Walu	App.	FildSe	Туре	Date	Shops	Financial and Res Professional	taurants and Cafes	Drinking Establishments	Hot Food Takeaways	Total	Shops	Financial and Rest Professional	aurants and Cafes	Drinking Establishments	Hot Food Takeaways	Total	Net
The Bricklayers Arms, 32 Waterman Street	Thamesfield	2015/4817		Full	30/03/2016	0	0	0	79	0	79	0	0	0	0	0	0	79
The Mission Hall, Walkers Place	Thamesfield	2016/2986		Full	15/09/2016	0	0	69	0	0	69	0	0	0	0	0	0	69
The Queens Arms P.H., 139 St Philip Street	Queenstown	2018/0300		Full	23/08/2018	0	0	0	352	0	352	0	0	0	714	0	714	-362
The Stag PH, 96 Westbridge Road	St Mary's Park	2017/6397		Full	27/02/2018	0	0	0	209	0	209	0	0	0	361	0	361	-152
Unit 5, 3 Eastfields Avenue	Thamesfield	2019/2122		Full	23/07/2019	0	46	0	0	0	46	0	0	0	0	0	0	46
Unit 7B Albion Riverside, 8 Hester Road	St Mary's Park	2018/2147		Certificate of Lawful Development	18/07/2018	58	58	0	0	0	116	0	0	0	0	0	0	116
Putney High Street	Thamesfield	2018/4672		Full	25/01/2019		0	0	0	0	294	588	0	0	0	0	588	
Total						1,777	811	1,346	2,927	58	6,919	6,014	535	1,305	3,297	0	11,151	-4,

### Retail Use Classes Schedule 2.1b Completed in 2020/21 and Occupied

										Floo	orspace (m <sup>a</sup>	2)					
Address	Ward	App. Phase	Application				Gain	l					Loss	6			
			Туре	Date	Shops	Financial and Resta Professional	urants and Cafes	Drinking Establishments	Hot Food Takeaways	Total	Shops	Financial and Resta Professional	aurants and Cafes	Drinking Establishments	Hot Food Takeaways	Total	Net
161 Balham High Road	Balham	2019/2357	Full	24/07/2019	108	0	108	0	0	216	214	0	0	0	0	214	2
186-188 Balham High Road	Nightingale	2016/1889	Full	28/11/2016	326	100	0	0	0	426	346	323	0	0	0	669	-243
197 Merton road	Southfields	2020/1508	Full	23/06/2020	0	0	0	0	0	0	55	0	0	0	0	55	5 -55
21 Bedford Hill	Balham	2018/4835	Prior Approval	28/11/2018	0	0	0	0	0	0	30	0	0	0	0	30	-30
212 Tooting High Street	Tooting	2017/2588	Full	28/07/2017	0	0	0	0	0	0	0	91	0	0	0	91	-91
4 The Boulevard, Balham High Road	Bedford	2019/2727	Prior Approval	29/08/2019	58	0	0	0	0	58	98	0	0	0	0	98	-40
847 Garratt Lane	Earlsfield	2019/4479	Full	06/03/2020	0	0	0	0	0	0	60	0	0	0	0	60	-60
Telegraph,	Roehampton and Putney Heath		Full	17/01/2020	0	0	0	662	0	662	0	0	0	719	0	719	-57
Unit 1B, Capital Building, New Union Square (Plot A10, Embassy Gardens)	Queenstown	2018/0508	Full	02/05/2018	123	0	123	0	0	246	0	0	0	0	0	C	246
Total					615	100	231	662	0	1,608	803	414	0	719	0	1,936	-328

## Retail Use Classes Schedule 2.2a Completed in 2019/20 but Not Occupied

											Flo	orspace (n	1²)					
Address	Ward	App.	Phase	Application				Gain						Loss	5			
				Туре	Date	Shops	Financial and Resta Professional	urants and Cafes	Drinking Establishments	Hot Food Takeaways	Total	Shops	Financial and Rest Professional	aurants and Cafes	Drinking Establishments	Hot Food Takeaways	Total	Net
& 3 Brandlehow Road, 185- 187 Putney Bridge Road	Thamesfield	2018/5134	L	Full	24/01/2019	73	140	0	0	0	213	396	0	0	0	0	396	-183
111-115 Putney High Street	Thamesfield	2019/1474		Full	23/08/2019	0	0	0	0	0	0	686	0	0	0	0	686	-686
112-114a Balham High Road	Balham	2019/4879	)	Full	24/01/2020	131	0	0	0	0	131	0	69	0	0	0	69	62
120 Balham High Road	Balham	2019/3153	i	Prior Approval	13/09/2019	0	0	112	0	0	112	0	112	0	0	0	112	0
130 Wimbledon Park Road	Southfields	2017/0473	\$	Full	23/05/2017	0	0	0	0	0	0	0	59	0	0	0	59	-59
160 Upper Tooting Road	Tooting	2019/3167	,	Full	11/09/2019	74	0	0	0	0	74	80	0	0	0	0	80	-6
253a, 253- 255 Putney Bridge Road	Thamesfield	2018/0386	i	Full	11/04/2018	0	0	0	0	0	0	48	0	0	0	0	48	-48
326 Upper Richmond Road	Thamesfield	2019/0967	,	Prior Approval	25/04/2019	19	0	0	0	0	19	132	0	0	0	0	132	-113
38 Knaresborou gh Drive	Southfields	2018/4225	5	Full	28/02/2019	0	0	0	0	0	0	0	0	396	0	0	396	-396
410 Garratt Lane	Earlsfield	2017/3512	2	Full	17/08/2017	20	0	0	0	0	20	0	94	0	0	0	94	-74
64 Upper Tooting Road	Tooting	2018/5589	)	Full	30/01/2019	30	0	0	0	0	30	87	0	0	0	0	87	-57
98 Wandsworth High Street	Fairfield	2018/4418	5	Full	08/11/2018	0	0	0	0	0	0	0	324	0	0	0	324	-324
99 Mitcham Road	Graveney	2018/0972		Full	03/05/2018	0	0	0	0	0	0	67	0	0	0	0	67	-67

											Flo	orspace (n	1²)					
Address	Ward	App.	Phase	Application				Gair						Los	S			
riddiood	mara	App.	Thuếc	Туре	Date	Shops	Financial and Resta Professional	aurants and Cafes	Drinking Establishments	Hot Food Takeaways	Total	Shops	Financial and Rest Professional	aurants and Cafes	Drinking Establishments	Hot Food Takeaways	Total	Net
Battersea Park East, Queenstown Road (Battersea Exchange)	Queenstown	2014/4665	Block 01	Full	12/03/2015	188	188	189	0	0	565	0	0	0	0	0	0	565
Battersea Park East, Queenstown Road (Battersea Exchange)	Queenstown	2014/4665	Block 09	Full	12/03/2015	13	13	13	0	0	39	0	0	0	0	0	0	39
Land at Wandsworth Riverside Quarter Phase 3 (Building 6B), Point Pleasant/Osi ers Road	Thamesfield	2017/0090	) Comme rcial	Full	21/12/2017	107	0	194	87	0	388	23	0	23	21	0	67	321
Ram Brewery, Capital Studios & Duvall Works, Ram Street/Armou ry Way/Wands worth High Street (The Ram Quarter)	Fairfield	2017/5718	3	Full	07/12/2017	0	0	377	0	0	377	0	0	377	0	0	377	C
Total						655	341	885	87	0	1,968	1,519	658	796	21	0	2.994	-1,020

## Retail Use Classes Schedule 2.2b Completed in 2020/21 but Not Occupied

											Floor	space (m²)						
Address	Ward	App.	Phase	Application	Decision			Gai	n					Los	6			
				Туре	Date	Shops	Financial and Res Professional	taurants and Cafes	Drinking Establishments	Hot Food Takeaways	Total	Shops	Financial and Rest Professional	aurants and Cafes	Drinking Establishments	Hot Food Takeaways	Total	Net
1 Granville Road	Southfields	2018/5454		Prior Approval	11/01/2019	56	0	0	0	0	56	111	0	0	0	0	111	-55
1 Totterdown Street	Graveney	2020/2406		Full	10/09/2020	0	0	0	0	0	0	26	0	0	0	0	26	-26
103 East Hill		2019/4244		Full	05/02/2020	0	0	0	0	0	0	0	0	85	0	0	85	-85
111 St Johns Hill	Fairfield	2018/0464		Full	20/03/2018	16	16	0	0	0	32	0	64	0	0	0	64	-32
111-115 Putney High Street	Thamesfield	2020/1927		Full	28/07/2020	63	63	63	0	0	189	0	0	0	0	0	0	189
111-117 Putney High Street	Thamesfield	2019/0496		Full	26/04/2019	0	434	0	0	0	434	0	0	89	0	0	89	345
116-118 Upper Richmond Road	Thamesfield	2017/5682		Full	29/03/2018	138	0	0	0	0	138	61	0	41	0	0	102	36
127 Mitcham Lane	Furzedown	2019/3354		Full	04/11/2019	90	0	0	0	0	90	115	0	0	0	0	115	-25
135 Northcote Road	Northcote	2020/2349		Full	08/09/2020	49	0	0	0	0	49	98	0	0	0	0	98	-49
162 Upper Tooting Road	Tooting	2018/1867		Full	03/07/2018	68	0	0	0	0	68	95	0	0	0	0	95	-27
166 Battersea Park Road	Latchmere	2016/4163		Full	19/12/2016	0	0	0	0	83	83	0	0	0	0	97	97	-14
176 Upper Tooting Road	Tooting	2015/1446		Full	10/06/2015	67	0	0	0	0	67	50	0	0	0	0	50	17
193 Lower Richmond Road	Thamesfield	2019/3117		Full	16/10/2019	0	0	0	0	0	0	0	0	71	0	0	71	-71
204 Mitcham Road	Graveney	2018/3768		Full	08/11/2018	0	0	0	0	0	0	79	79	79	79	79	395	-395
217 Upper Tooting Road	Tooting	2018/5737		Full	24/05/2019	0	0	94	0	44	138	142	0	0	0	0	142	-4
233 Upper Tooting Road	Tooting	2020/2885		Prior Approval	25/09/2020	0	0	110	0	0	110	110	0	0	0	0	110	0

											Floor	space (m²)						
Address	Ward	App.	Phase	Application	Decision			Gai	ı					Loss	;			
				Туре	Date	Shops	Financial and Rest Professional	aurants and Cafes	Drinking Establishments	Hot Food Takeaways	Total	Shops	Financial and Resta Professional	aurants and Cafes	Drinking Establishments	Hot Food Takeaways	Total	Net
235a - 237a, 235-237 Wimbledon Park road	Southfields	2016/4970		Certificate of Lawful Development	11/11/2016	95	0	0	0	0	95	0	0	0	0	0	0	95
26a Upper Tooting Road	Tooting	2020/2950		Full	27/10/2020	0	0	0	0	0	0	0	102	0	0	0	102	-102
281-285a, Battersea Park Road	Queenstown	2016/3244		Full	21/09/2016	0	0	0	0	0	0	303	0	0	0	0	303	-303
303 Balham High Road	Bedford	2018/4954		Full	18/01/2019	0	0	129	0	0	129	0	129	0	0	0	129	0
336 Garratt Lane	Earlsfield	2018/3653		Full	03/01/2019	63	0	0	0	0	63	54	0	0	0	0	54	9
341 Battersea Park Road	Latchmere	2015/7642	Comme cial	<sup>r</sup> Full	01/07/2016	351	0	0	0	0	351	163	0	0	0	0	163	188
354 Old York Road	Fairfield	2019/0975		Full	22/05/2019	35	31	0	0	0	66	91	0	0	0	0	91	-25
357-359 Garratt Lane	Earlsfield	2018/0078	Comme cial	<sup>r</sup> Full	16/03/2018	142	0	0	0	0	142	441	0	0	0	0	441	-299
357-359 Garratt Lane	Earlsfield	2019/2589		Full	22/10/2019	25	25	0	0	0	50	126	0	0	0	0	126	-76
43 Queenstown Road	Queenstown	2019/1933		Full	18/09/2019	46	0	0	0	0	46	80	0	0	0	0	80	-34
45 Balham High Road	Balham	2019/5498		Full	09/03/2020	0	0	0	0	0	0	0	0	0	121	0	121	-121
46 Mitcham	Graveney	2018/3911		Full	18/10/2018	0	0	138	0	0	138	0	0	0	0	70	70	68
46 Ponton Road (Lexington Gardens)	Queenstown	2019/4014	Block B	Full	26/11/2020	31	31	31	31	0	124	0	0	0	0	0	0	124
(Lexington Gardens)	Queenstown	2019/4014	Block C	Full	26/11/2020	35	35	35	35	0	140	0	0	0	0	0	0	140
48 & 48A, 48 Lower Richmond Road	Thamesfield	2020/2340		Prior Approval	26/08/2020	0	0	0	0	0	0	69	0	0	0	0	69	-69
503 Corrott	Earlsfield	2019/1401		Full	23/08/2019	59	0	0	0	0	59	50	0	0	0	0	50	9

											Floor	space (m <sup>2</sup> )	)					
Address	Ward	App.	Phase	Application				Gai	n					Loss	\$			
	Ward	766.	Thuse	Туре	Date	Shops	Financial and Res Professional	taurants and Cafes	Drinking Establishments	Hot Food Takeaways	Total	Shops	Financial and Res Professional	staurants and Cafes	Drinking Establishments	Hot Food Takeaways	Total	Net
515 Battersea Park Road	Latchmere	2019/0557		Full	21/06/2019	21	21	0	0	0	42	0	0	110	0	0	110	-68
533 Garratt Lane	Earlsfield	2020/0681		Full	20/04/2020	105	0	0	0	0	105	148	0	0	0	0	148	-43
54 Tooting High Street	Tooting	2020/2910	I	Full	30/11/2020	0	0	0	0	0	0	124	0	0	0	0	124	-124
607-609 Garratt Lane	Earlsfield	2019/3950		Full	28/11/2019	131	0	0	0	0	131	0	0	262	0	0	262	-131
78 St Johns Hill	Fairfield	2019/3567		Full	01/11/2019	69	0	0	0	0	69	89	0	138	0	0	227	-158
87-89 Wandsworth High Street (Southside)	Southfields	2019/3505		Full	23/10/2019	0	0	0	0	0	0	350	0	0	0	0	350	-350
Battersea Dogs & Cats Home, 4 Battersea Park Road	Queenstown	2016/7263	i	Full	10/02/2017	0	0	0	0	0	0	0	0	91	0	0	91	-91
Car Park and Land South of, Osiers Road	l Thamesfield	2014/6746	Comme cial	<sup>r</sup> Full	17/09/2015	138	110	105	0	0	353	0	0	0	0	0	0	353
Ground floor rear of, 54 Trinity Road	Nightingale	2019/0880		Full	10/05/2019	9	9	0	0	0	18	0	0	0	0	28	28	-10
Ground Floor, 105 East Hill	Fairfield	2020/1351		Full	26/06/2020	0	0	0	0	0	0	0	0	60	0	0	60	-60
Ground Floor, 369 Garratt Lane	Earlsfield	2020/1153		Prior Approval	12/05/2020	0	0	0	0	0	0	50	0	0	0	0	50	-50
Kiosk at Putney Heath Bus Stand, Putney Heath	Roehampton and Putney Heath	2020/0104		Full	20/04/2020	20	0	0	0	20	40	40	0	0	0	0	40	0

Official											Floor	space (m²)	1					
Address	Ward	Арр.	Phase	Application				Gair	1					Loss	;			
Address	Ward		1 11030	Туре	Date	Shops	Financial and Res Professional	taurants and Cafes	Drinking Establishments	Hot Food Takeaways	Total	Shops	Financial and Resta Professional		Drinking Establishments	Hot Food Takeaways	Total	Net
Linton Fuels, Osiers Road (Land at Linton Fuels Osiers Road)	Thamesfield	2016/6164		Full	07/09/2017	154	154	154	0	0	462	0	0	0	0	0	0	462
Our Lady of Mount Carmel and St Joseph Church, 8 Battersea Park Road	Queenstown	2016/5803		Full	23/10/2020	40	0	0	0	0	40	0	0	0	0	0	0	40
Prince of Wales P.H, 270 Cavendish Road	Balham	2019/4047		Full	12/11/2019	0	0	0	0	0	0	0	0	0	172	0	172	-172
Ram Brewery, Capital Studios & Duvall Works, Ram Street/Armou ry Way/Wands worth High Street (The Ram Quarter)	Fairfield	2020/0094		C Certificate of C Lawful Development	28/05/2020	0	1,098	0	0	0	1,098	274	275	275	274	0 1	1,098	0
rear of 34, 34D Lower Richmond road	Thamesfield	2019/2870	I	Full	21/02/2020	0	0	0	0	0	0	0	157	0	0	0	157	-157
South Thames College & Welbeck House, 17- 27 Garratt Lane (Wandswort h Exchange)	Fairfield	2016/2445	Block A	Full	05/07/2016	112	112	112	112	111	559	0	0	0	0	0	0	559

											Floor	space (m²)						
Address	Ward	App.	Phase	Application				Gair						Loss				
				Туре	Date	Shops	Financial and Rest Professional	aurants and Cafes	Drinking Establishments	Hot Food Takeaways	Total	Shops	Financial and Restand Professional		Drinking Establishments	Hot Food Takeaways	Total	Net
South Thames College & Welbeck House, 17- 27 Garratt Lane (Wandswort h Exchange)	Fairfield	2016/2445	Block C	Full	05/07/2016	25	25	25	25	24	124	0	0	0	0	0	0	124
South Thames College & Welbeck House, 17- 27 Garratt Lane (Wandswort h Exchange)	Fairfield	2016/2445	Block D	Full	05/07/2016	55	55	55	55	55	275	0	0	0	0	0	0	275
Southfields Post Office, 265-271 Wimbledon Park Road	West Hill	2018/1942		Full	20/07/2018	77	77	0	0	0	154	168	0	0	0	0	168	-14
Store and Land East of The Queens Arms, 143 St Philip Street	Queenstown t	2018/4594		Full	20/12/2018	0	0	0	0	0	0	0	0	0	11	0	11	-11
The Green Man, Putney Heath	West Putney	2019/0458	i	Full	29/03/2019	0	0	0	74	0	74	0	0	0	0	0	0	74
Unit 2 Tileman House, 133 Upper Richmond Road	East Putney	2019/3731		Full	21/11/2019	68	68	68	68	0	272	0	0	0	0	0	0	272
Units B and C, Trafalgar House, Juniper Drive (Block T, Battersea Reach)	St Mary's Park	2018/2828	-	Full	01/08/2018	0	0	0	0	0	0	110	110	110	0	0	330	-330

											Floor	space (m²	)					
Address	Ward	App.	Phase	Application	Decision			Gai	n					Los	S			i i
Audress	Ward	<b>.</b>	Thase	Туре	Date	Shops	Financial and Rest Professional	aurants and Cafes	Drinking Establishments	Hot Food Takeaways	Total	Shops	Financial and Restau Professional	rants and Cafes	Drinking Establishments	Hot Food Takeaways	Total	Net
Upper floors 182 Balham High Road		2015/1205		Full	10/07/2015	103	0	0	0	0	103	139	0	0	0	0	139	-36
Total						2,556	2,364	1,119	400	337	6,776	3,756	916	1,411	657	274	7,014	-238

### Retail Use Classes Schedule 2.3 Under Construction

										Floo	orspace (m	<sup>2</sup> )					
Address	Ward	App. Phase	Application	Decision			Gaiı	ו					Loss	3			
			Туре	Date	Shops	Financial and Resta Professional	urants and Cafes	Drinking Establishments	Hot Food Takeaways	Total	Shops	Financial and Res Professional	staurants and Cafes	Drinking Establishments	Hot Food Takeaways	Total	Net
1 Armoury Way	Fairfield	2018/3220	Full	14/12/2018	0	0	0	0	0	0	121	0	0	0	0	121	-121
1-11 & 15-25 Howie St, 1- 4 Elcho St, 7- 9 & 15-25 Parkgate Rd & souther, Radstock Street (RAC Building)	- Ct Manda	2017/6064	Full	26/03/2018	40	0	81	0	0	121	0	0	0	0	0	0	121
120 Upper Richmond Road	Thamesfield	2017/1456	Full	26/06/2017	44	0	0	0	0	44	84	0	0	0	0	84	-40
12-14 Lombard Road (Lombard Wharf)	St Mary's Park	2019/4974	Full	20/03/2020	0	0	0	0	0	0	0	0	145	146	0	291	-291
Road	West Hill	2018/5889 Demolit on	<sup>i</sup> Full	29/04/2020	0	0	0	0	0	0	500	0	0	0	0	500	-500
129-139 Beaumont Road	West Hill	2018/5889	Full	29/04/2020	597	0	0	0	0	597	0	0	0	0	0	0	597
134-142 Mitcham Road (Pearl Chemist)	Graveney	2016/2096	Full	17/08/2016	833	0	0	0	0	833	0	0	0	0	0	0	833
15-27 Falcon Road	Latchmere	2016/2027	Full	24/02/2017	669	0	0	0	0	669	331	64	0	0	0	395	274
155 Burntwood Lane	Earlsfield	2013/5264	Full	21/10/2013	0	0	0	0	0	0	41	0	0	0	0	41	-41
175 Wandsworth High Street	Southfields	2019/0799	Full	15/05/2019	0	0	0	0	0	0	0	0	336	0	0	336	-336
19-21 Mitcham Road	Graveney	2014/5383	Full	12/08/2016	704	0	0	0	0	704	2,040	0	0	0	0	2,040	-1,336

											Floo	orspace (m	<sup>2</sup> )					
Address	Ward	Арр.	Phase	Application	Decision			Gai	า					Loss	6			
Address	Ward		Thuse	Туре	Date	Shops	Financial and Res Professional	taurants and Cafes	Drinking Establishments	Hot Food Takeaways	Total	Shops	Financial and Res Professional	ataurants and Cafes	Drinking Establishments	Hot Food Takeaways	Total	Net
21 Balham High Road	Balham	2017/4140	)	Full	22/09/2017	40	0	0	0	0	40	101	0	0	0	0	101	-61
22 Trinity Road	Nightingale	2018/0195	5	Full	20/04/2018	53	0	0	0	0	53	0	0	0	0	0	0	53
226 Battersea Park Road	Latchmere	2018/0111		Full	06/03/2018	59	0	0	0	0	59	0	0	0	0	0	0	59
226 Battersea Park Road	Latchmere	2018/2992	2	Full	16/08/2018	40	0	0	0	0	40	0	0	0	0	0	0	40
250 Upper Tooting Road	Tooting	2016/1048	3	Full	18/04/2016	0	0	239	0	0	239	0	0	212	0	0	212	27
256 & 262, Wimbledon Park Road (Petrol Station)	West Hill	2015/6849	)	Full	11/05/2016	774	0	0	0	0	774	1,230	0	0	0	0	1,230	-456
259 Putney Bridge Road	Thamesfield	2020/0614	Ļ	Full	15/07/2020	0	0	0	0	0	0	110	0	0	0	0	110	-110
26 Lavender Hill	Shaftesbury	2015/3861		Full	30/09/2015	60	0	0	0	0	60	67	0	0	0	0	67	-7
28 Thessaly Road	Queenstown	2013/1313	3	Full	08/10/2013	0	0	0	0	0	0	0	0	0	201	0	201	-201
28 Tooting Bec Road	Bedford	2016/4349	)	Full	24/10/2016	0	97	0	0	0	97	0	41	0	0	0	41	56
501 Battersea Park Road	Latchmere	2017/0975	5	Full	25/09/2017	0	154	0	0	0	154	0	133	0	0	0	133	21
57-59 Balham Hill	Balham	2017/4913	3	Full	31/01/2018	40	40	40	0	0	120	0	0	0	0	0	0	120
6 Broadwater Road	Tooting	2017/2748	3	Full	24/10/2017	0	0	0	0	0	0	67	0	0	0	0	67	-67
6 Lavender Hill	Shaftesbury	2015/5221		Full	16/03/2016	81	0	0	0	0	81	69	0	0	0	0	69	12
65 Balham High Road	Balham	2017/6926	6	Full	09/04/2018	0	0	130	0	0	130	220	0	0	0	0	220	-90
7 Lavender Hill	Shaftesbury	2016/1252	2	Full	28/06/2016	120	0	0	0	0	120	146	0	0	0	0	146	-26
71 Northcote Road	Northcote	2017/6117	,	Full	29/12/2017	0	0	134	0	0	134	145	0	0	0	0	145	-11
87 Putney High Street	Thamesfield	2018/0859	)	Full	23/08/2018	195	0	0	0	0	195	224	0	0	0	0	224	-29
9-15 Elcho Street	St Mary's Park	2016/0654	ļ	Full	27/05/2016	27	0	27	0	0	54	0	0	0	0	0	0	54

											Floo	orspace (m	²)					
Address	Ward	App.	Phase	Application				Gaiı	ı					Los	6			
ridurooo	Traita	Abb.	Thuod	Туре	Date	Shops	Financial and Res Professional	taurants and Cafes	Drinking Establishments	Hot Food Takeaways	Total	Shops	Financial and Re Professional	staurants and Cafes	Drinking Establishments	Hot Food Takeaways	Total	Net
92 Putney Bridge Road	Fairfield	2018/4664	1	Full	17/05/2019	0	0	0	0	0	0	337	0	0	0	0	337	-337
and land at rear (21-23), 3-4 Osiers Road (Dandara Site / Radius)	Thamesfield	2016/7217	7	Full	24/02/2017	315	222	222	0	0	759	315	66	55	0	0	436	323
Battersea Bar/The Chopper, 58- 70 York Road	St Mary's Park	2020/2369	) Oemoliti on	Full	10/03/2021	0	0	0	0	0	0	0	0	0	497	0	497	-497
Battersea Bar/The Chopper, 58- 70 York Road	St Mary's Park	2020/2369	Commer cial	Full	10/03/2021	0	369	0	0	0	369	0	0	0	0	0	0	369
Battersea Gasholder, 101 Prince o Wales Drive	<sub>f</sub> Queenstown	2020/0501	1	Full	22/10/2020	564	0	551	0	0	1,115	0	0	0	0	0	0	1,115
Broadway Studio, 28 Tooting High Street	Tooting	2018/2827	7	Full	11/10/2018	0	0	89	0	0	89	0	0	124	0	0	124	-35
Broadway Studio, 28 Tooting High Street	Tooting	2020/2061	1	Full	30/11/2020	0	0	0	0	0	0	97	97	97	0	0	291	-291
Dadu's Parade, 180- 218 Upper Tooting Road	Tooting	2017/4726	3	Full	10/08/2018	214	204	367	1,320	0	2,105	3,898	0	176	0	0	4,074	-1,969
Former Domus Tiles site, 31-33 Parkgate Road/Elcho Street (27-33 Parkgate Road & 2-42 Elcho Street)	St Mary's Park	2014/3837	7	Full	30/06/2015	526	0	117	353	0	996	135	0	0	0	0	135	861

											Floo	orspace (m	<sup>2</sup> )					
Address	Ward	App.	Phase	Application				Gaiı	ı					Loss	6			
				Туре	Date	Shops	Financial and Re Professional		Drinking Establishments	Hot Food Takeaways	Total	Shops	Financial and Re Professional		Drinking Establishments	Hot Food Takeaways	Total	Net
Ground Floor, 38 Replingham Road	Southfields	2016/3045	5	Full	15/08/2016	0	0	23	0	0	23	0	0	0	0	0	0	23
Ground floor 72 Upper Tooting Road	, Tooting	2015/6929	)	Full	14/06/2016	52	0	0	0	0	52	84	0	0	0	0	84	-32
Homebase, Swandon Way	Fairfield	2016/7356	6	Full	02/08/2018	199	823	199	0	199	1,420	3,701	0	0	0	0	3,701	-2,281
land adjacent to 72, 72A Bedford Hill	Nightingale	2017/2024	1	Full	06/11/2017	52	0	0	0	0	52	0	0	0	0	0	0	52
Land north o Grant road incl parcels of land on c/o Plough/Wins tanley, Gran Road	Latchmere	2017/6864	Blocks 15A, 15B and 15C	i Full	01/08/2018	0	110	0	0	0	110	0	0	0	0	0	0	110
Market Towers, 1 Nine Elms Lane (One Nine Elms)	Queenstown	2015/5942	2	Outline	21/06/2016	109	109	109	110	0	437	0	1,736	0	470	0	2,206	-1,769
New Covent Garden Market, Nine Elms Lane (Combined Main Market Entrance site and Thessaly College site)	Queenstown	2018/5698	Northern 3 Site - N12	י Outline	22/03/2019	15	15	14	14	14	72	0	0	0	0	0	0	72

											Floo	orspace (m	2)					
Address	Ward	App.	Phase	Application				Gair	ı					Loss	3			
				Туре	Date	Shops	Financial and Rest Professional		Drinking Establishments	Hot Food Takeaways	Total	Shops	Financial and Res Professional	ataurants and Cafes	Drinking Establishments	Hot Food Takeaways	Total	Net
New Covent Garden Market, Nine Elms Lane (Combined Main Market, Entrance site and Thessaly College site)	Queenstown	2018/5698	Northern Site - N3 and N1( (Podium )	9 ) Outline	22/03/2019	139	139	139	140	140	697	0	0	0	0	0	0	697
New Covent Garden Market, Nine Elms Lane (Combined Main Market, Entrance site and Thessaly College site)	Queenstown	2019/299	N1, N2a N2b, N3 N4, N5 and N6	l, <sup>3,</sup> Outline	22/11/2019	37	37	37	37	37	185	0	0	0	0	0	0	185
Newcombe House, 319- 323 Battersea Park Road	Queenstown	2019/2213	3	Full	26/06/2019	81	80	0	0	0	161	0	232	0	0	0	232	-71
Peabody Estate, St Johns Hill	Northcote	2017/583	PHASE 2 and 3	Full	15/01/2019	95	95	95	95	95	475	0	0	0	0	0	0	475
Phase 2 Development Wandsworth Business Village, Buckhold Road (Former Army Cadet Force Building)	Southfields	2019/4163	3 Comme cial	<sup>r</sup> Full	29/12/2020	0	0	163	0	0	163	0	0	0	0	0	0	163

											Floc	orspace (m	<sup>2</sup> )					
Address	Ward	App.	Phase	Application				Gair	I					Los	6			
				Туре	Date	Shops	Financial and Res Professional	taurants and Cafes	Drinking Establishments	Hot Food Takeaways	Total	Shops	Financial and Re Professional	estaurants and Cafes	Drinking Establishments	Hot Food Takeaways	Total	Net
Public House, 5 Lavender Hill	Shaftesbury	2017/690	6	Full	14/02/2018	0	0	279	0	0	279	0	0	0	352	0	352	-73
Ram Brewery, Capital Studios & Duvall Works, Ram Street/Armou ry Way/Wands worth High Street (The Ram Quarter)	ı Fairfield	2012/528	5	Outline	06/12/2013	2,329	2,329	2,329	2,330	0	9,317	0	0	0	0	0	0	9,317
South Lambeth Goods Depot, Cringle St./Battersea Park Rd., Kirtling Street (Battersea Power Station)	Queenstown	2020/102	3 Phase 3 (O-1)	Full	17/04/2020	0	0	310	310	311	931	0	0	0	0	0	0	931
South Lambeth Goods Depot, Cringle St./Battersea Park Rd., Kirtling Street (Battersea Power Station)	Queenstown	2020/288	Phase 2 9 (Power Station)	Full	09/09/2020	17,110	17,042	2,362	2,362	2,294	41,170	0	0	0	0	0	0	41,170
Springfield Hospital site, 61 Glenburnie Road	Wandsworth Common	2010/370	3	Outline	13/02/2011	326	126	226	176	0	854	0	0	768	0	0	768	86

											Floo	orspace (m <sup>2</sup>	2)					
Address	Ward	App.	Phase	Application				Gaiı	ı					Loss	;			
				Туре	Date	Shops	Financial and Rest Professional	aurants and Cafes	Drinking Establishments	Hot Food Takeaways	Total	Shops	Financial and Rest Professional	aurants and Cafes	Drinking Establishments	Hot Food Takeaways	Total	Net
Springfield Hospital site, 61 Glenburnie Road	Wandsworth Common	2020/1779	Phase 5A - Block D1a	Outline	23/10/2020	47	47	47	47	0	188	0	0	0	0	0	0	188
70-74 St John's Hill (Public open space east of 76)	Fairfield	2013/5712	2	Full	22/04/2015	263	0	0	0	0	263	0	0	0	0	0	0	263
98 Felsham Road	Thamesfield	2019/0455	i	Full	09/04/2019	0	0	0	0	0	0	0	0	47	0	0	47	-47
224-226 York Road	St Mary's Park	2018/4458	5	Full	28/01/2019	34	35	0	0	0	69	174	0	0	0	0	174	-105
Sleaford Street Industrial Estate & Dairy Crest Distribution Depot, Sleaford Street (Battersea Power Station Phase 4A)	Queenstown	2016/3778	1	Full	21/11/2016	62	0	62	0	0	124	0	0	0	0	0	0	124
Garratt Mills, Trewint Street	Earlsfield	2020/1552	Shared Amenitie s	Full	12/08/2020	345	0	0	0	0	345	0	0	0	0	0	0	345
2 Penwortham Road	Furzedown	2019/2735		Full	19/08/2019	0	0	0	0	0	0	0	40	0	0	0	40	-40
46 Ponton Road (Lexington Gardens)	Queenstown	2019/4014	Block A	Full	26/11/2020	22	22	22	22	0	88	0	0	0	0	0	0	88
6 Selkirk Road	Tooting	2018/2349	)	Full	03/07/2018	23	0	0	0	0	23	31	0	0	0	0	31	-8
91 Mitcham Road	Graveney	2018/5109	)	Full	25/02/2019	0	0	114	0	0	114	0	0	110	0	0	110	4
116 Tooting High Street	Tooting	2019/3393	3	Full	27/09/2019	0	0	0	0	104	104	0	0	0	0	116	116	-12
116 Tooting High Street	Tooting	2020/1605	;	Full	06/01/2021	0	0	0	0	78	78	0	0	0	0	116	116	-38

											Floo	orspace (m	2)					
Address	Ward	App.	Phase	Application				Gai	1					Los	5			
				Туре	Date	Shops	Financial and Resta Professional	urants and Cafes	Drinking Establishments	Hot Food Takeaways	Total	Shops	Financial and Re Professional		Drinking Establishments	Hot Food Takeaways	Total	Net
890 Garratt Lane	Tooting	2019/4849		Full	15/03/2020	0	26	0	0	0	26	0	35	0	0	0	35	-9
Ground Floor, 64 Eastwood Street	Furzedown	2019/2953	6	Full	30/08/2019	0	0	0	0	0	0	0	0	38	0	0	38	-38
York Road Business Centre, 55- 59 Lombard Road	St Mary's Park	2018/3776	PHASE 1	Full	18/04/2019	0	0	0	0	0	0	1,310	0	0	0	0	1,310	-1,310
185 Garratt Lane	Earlsfield	2019/0135	i	Full	01/04/2019	53	0	0	0	0	53	85	0	0	0	0	85	-32
and 5 Garrat Lane, 65-67 Wandsworth High Street (Spread Eagle P.H)		2019/0858	65-67 Wandsw orth High Street	, Full	26/07/2019	0	0	0	556	0	556	0	0	0	918	192	1,110	-554
1-9 Church Row (part of Phase 3 Ram Brewery), Wandsworth Plain (The Ram Quarter)	Fairfield	2017/1458	1	Full	30/11/2017	72	72	72	72	0	288	0	0	0	0	0	0	288
Block A, 17- 21 Garratt Lane	Fairfield	2020/3282	2	Full	27/10/2020	325	0	0	0	0	325	325	0	0	0	0	325	0
Unit 10, Southside Shopping Centre (Debenhams )	Southfields	2020/3270	)	Full	21/12/2020	0	0	0	0	0	0	6,593	0	0	0	0	6,593	-6,593
Royal Mail Group Site, Ponton Roac (Nine Elms Park)	d Queenstown	2017/6764	Plot B	Outline	29/03/2019	190	190	190	190	190	950	0	0	0	0	0	0	950

											Floo	orspace (m	2)					
Address	Ward	App.	Phase	Application				Gair	1					Loss	3			
				Туре	Date	Shops	Financial and Rest Professional	aurants and Cafes	Drinking Establishments	Hot Food Takeaways	Total	Shops	Financial and Res Professional	taurants and Cafes	Drinking Establishments	Hot Food Takeaways	Total	Net
Royal Mail Group Site, Ponton Road (Nine Elms Park)	Queenstown	2017/6764	Plot D	Outline	29/03/2019	168	168	168	168	168	840	0	0	0	0	0	0	840
Main Site, Ballymore, cent[?] (Embassy Gardens)	Queenstown	2015/4499	9 A03	Outline	25/05/2017	121	121	121	120	120	603	0	0	0	0	0	0	603
Halliday House, 2 Circus Road West (Phase 1, Battersea Power Station)	Queenstown	2019/2477	,	Full	02/08/2019	0	0	0	0	0	0	137	0	0	0	0	137	-137
Unit 2, Capital Building, New Union Square (Plot A10, Embassy Gardens)	Queenstown	2017/6436	5 A10	Full	15/03/2018	0	33	33	33	0	99	0	98	0	0	0	98	1
Units 3, 4 and 5, Chancery Building, New Mill Road (Plot A11, Embassy Gardens)	Queenstown	2019/2178	3 Unit 5	Full	01/08/2019	85	0	85	85	0	255	169	0	0	0	0	169	86
Units 3, 4 and 5, Chancery Building, New Mill Road (Plot A11, Embassy Gardens)	Queenstown	2019/2178	Units 3 & 4	Full	01/08/2019	85	0	85	85	0	255	169	0	0	0	0	169	86
	St Mary's Park	2018/5903	RAD and COMME RCIAL	Full	17/01/2019	0	0	269	268	0	537	3,218	0	0	0	0	3,218	-2,681

											Floo	orspace (m	<sup>2</sup> )					
Address	Ward	App.	Phase	Application	Decision			Gai	ı					Loss	;			
, idul oco	Traita	, pp.	T Hubb	Туре	Date	Shops	Financial and Rest Professional	taurants and Cafes	Drinking Establishments	Hot Food Takeaways	Total	Shops	Financial and Rest Professional		Drinking Establishments	Hot Food Takeaways	Total	Net
153-159 Putney High Street	Thamesfield	2019/3275	5	Full	30/10/2019	0	577	223	0	0	800	0	909	215	0	0	1,124	-324
180 Balham High Road	Nightingale	2019/2977		Full	02/12/2019	92	0	0	0	0	92	186	0	0	0	0	186	-94
56 Northcote Road	Northcote	2020/3041		Full	29/10/2020	0	0	0	0	0	0	66	0	0	0	0	66	-66
215 Upper Tooting Road	Tooting	2019/4718	5	Full	29/01/2020	0	0	81	0	0	81	0	0	194	0	0	194	-113
First Floor, 54 Tooting High Street	Tooting	2019/1951		Full	02/12/2019	0	0	71	70	0	141	0	0	0	0	0	0	141
260 Upper Tooting Road	Tooting	2019/3718	5	Full	05/02/2020	167	0	0	0	0	167	212	0	0	0	0	212	-45
78 Tooting High Street	Tooting	2020/3095	;	Prior Approval	16/10/2020	0	0	140	0	0	140	140	0	0	0	0	140	0
39 Balham Hill	Balham	2019/4189	)	Full	13/03/2020	86	0	0	0	0	86	99	0	0	0	0	99	-13
235 Mitcham Road	Graveney	2020/0694	L	Full	20/04/2020	32	0	0	0	0	32	48	0	0	0	0	48	-16
195 Merton road	Southfields	2020/0350	)	Full	04/06/2020	49	0	0	0	0	49	90	0	0	0	0	90	-41
393 Upper Richmond Road	West Putney	2019/2259		Full	19/03/2020	0	0	100	0	0	100	0	0	103	0	0	103	-3
115 Lavender Hill	Shaftesbury	2020/0131		Full	11/03/2020	0	0	0	0	135	135	0	0	0	0	142	142	-7
80 Moyser Road	Furzedown	2019/2980	)	Full	12/11/2019	30	0	0	0	0	30	75	0	0	0	0	75	-45
197-199 Merton Road	Southfields	2019/1818	5	Full	25/11/2019	118	0	0	0	0	118	126	0	0	0	0	126	-8
Land adjoining Southfields Station, 244 Wimbledon Park Road	Southfields	2020/0806		Full	01/07/2020	0	0	0	0	0	0	50	50	50	0	0	150	-150
387 Upper Richmond Road	West Putney	2019/5304		Full	17/02/2020	0	78	0	0	0	78	0	101	0	0	0	101	-23
161 Battersea High Street	St Mary's Park	2020/1910	)	Full	19/08/2020	28	0	0	0	0	28	64	0	0	0	0	64	-36

										Floo	orspace (m	<sup>2</sup> )					
Address	Ward	App. Phase	Application				Gaiı	า					Los	S			
			Туре	Date	Shops	Financial and Rest Professional	aurants and Cafes	Drinking Establishments	Hot Food Takeaways	Total	Shops	Financial and R Professional	estaurants and Cafes	Drinking Establishments	Hot Food Takeaways	Total	Net
119 St Johns Hill	Fairfield	2020/1996	Full	24/08/2020	40	0	0	0	0	40	69	0	0	0	0	69	-29
263-265 Battersea Park Road	Queenstown	2020/2196	Full	25/08/2020	60	0	0	0	0	60	0	0	0	0	0	0	60
11 Upper Tooting Road	Bedford	2020/2101	Full	09/09/2020	55	0	0	0	0	55	0	0	0	0	0	0	55
2 Replingham Road	Southfields	2019/4665	Full	28/04/2020	55	0	0	0	0	55	0	300	0	0	0	300	-245
26 Replingham Road	Southfields	2019/5529	Prior Approval	12/02/2020	37	0	0	0	0	37	88	0	0	0	0	88	-51
9, 11 and 19 Osiers Road	Thamesfield	Block A 2018/3709 Flexible Uses	Full	18/10/2019	26	26	25	0	0	77	0	0	0	0	0	0	77
Unit 6 (10 Point Pleasant) and Unit 11 (22a Point Pleasant), Point Pleasant (Riverside Commercial Quarter)	Thamesfield	2019/1232	Full	15/10/2019	0	195	0	0	0	195	0	0	0	0	0	0	195
Total					29,309	23,581	10,190	8,963	3,885	75,928	27,587	3,902	2,670	2,584	566	37,309	38,619

# Retail Use Classes Schedule 2.4 Planning Permission

											Floo	orspace (r	n²)					
Address	Ward	App.	Phase	Application	Decision			Gai	n					Los	S			
				Туре	Date	Shops	Financial and Res Professional	staurants and Cafes	Drinking Establishments	Hot Food Takeaways	Total	Shops	Financial and Re Professional	estaurants and Cafes	Drinking Establishments	Hot Food Takeaways	Total	Net
11 Webbs Road	Northcote	2016/3028		Full	03/08/2016	0	17	0	0	0	17	0	0	0	0	0	0	17
111-113 Wandsworth High Street	Southfields	2017/6538		Full	27/06/2018	251	0	0	0	0	251	0	0	0	0	0	0	251
118 Upper Tooting Road	Tooting	2019/2116		Full	19/11/2019	34	0	0	0	0	34	112	0	0	0	0	112	-78
125 Lower Richmond Road	Thamesfield	2018/0359		Full	18/04/2018	40	39	0	0	0	79	59	0	0	0	0	59	20
130-132 Wandsworth High Street	Fairfield	2018/0079		Full	23/03/2018	13	13	13	13	14	66	0	0	198	0	0	198	-132
135 Wandsworth High Street	Southfields	2017/3565		Full	02/11/2017	76	0	0	0	0	76	70	0	0	0	0	70	6
149-151 Wandsworth High Street	Southfields	2017/4246		Full	25/10/2017	97	0	0	0	0	97	117	0	0	0	0	117	-20
189 Balham High Road	Bedford	2020/1555		Full	06/08/2020	0	124	0	0	0	124	0	224	0	0	0	224	-100
1A Dinsmore Road	Balham	2018/2534		Full	12/07/2018	0	0	0	0	0	0	56	0	0	0	0	56	-56
217 Garratt Lane	Earlsfield	2018/1377		Full	22/05/2018	32	0	0	0	0	32	83	0	0	0	0	83	-51
231 Putney Bridge Road	Thamesfield	2018/0376		Full	27/06/2018	0	0	0	217	0	217	0	0	0	663	0	663	-446
231 Putney Bridge Road	Thamesfield	2020/2542		Full	27/11/2020	0	0	0	217	0	217	0	0	0	478	0	478	-261
252 Upper Richmond Road	Thamesfield	2017/3124		Full	24/08/2017	85	0	0	0	0	85	184	0	0	0	0	184	-99
262 Upper Tooting Road	Tooting	2016/4223		Full	07/10/2016	0	0	0	0	0	0	44	0	0	0	0	44	-44

											Floo	orspace (n	n²)					
Address	Ward	App.	Phase	Application	Decision			Gai	n					Los	s			
				Туре	Date	Shops	Financial and Re Professional	staurants and Cafes	Drinking Establishments	Hot Food Takeaways	Total	Shops	Financial and Restan Professional	urants and Cafes	Drinking Establishments	Hot Food Takeaways	Total	Net
294 Upper Richmond Road (Flats a, b & c)	Thamesfield	2017/4159		Full	11/10/2017	0	0	84	0	0	84	0	0	72	0	0	72	12
339 Battersea Park Road	Latchmere	2017/0240		Full	27/02/2017	0	0	0	345	0	345	0	0	0	477	0	477	-132
6-10 Mitcham Road	Graveney	2020/0877	Block A	Full	01/07/2020	287	0	0	0	0	287	0	0	0	0	86	86	201
6-10 Mitcham Road	Graveney	2020/0877	Block B	Full	01/07/2020	289	0	0	0	0	289	270	0	0	0	0	270	19
729 Garratt Lane	Earlsfield	2016/3716		Full	13/09/2016	0	0	100	0	0	100	50	0	0	0	0	50	50
74 St Rule Street	Queenstown	2020/2249		Full	23/09/2020	0	0	0	0	0	0	146	0	40	0	0	186	-186
79 Mitcham Road	Graveney	2018/3182		Full	25/09/2018	0	0	79	0	0	79	79	0	0	0	0	79	0
882-884 Garratt Lane	Tooting	2017/0948		Full	23/10/2017	66	0	0	0	0	66	74	0	0	0	0	74	-8
99 St Johns Road	Northcote	2017/6074		Full	04/01/2018	0	0	0	0	0	0	111	0	0	0	0	111	-111
B and Q Depot, Smugglers Way	Fairfield	2017/0580		Full	29/03/2019	594	594	594	593	0	2,375	6,309	0	0	0	0	6,309	-3,934
Basement and Ground Floor, 168 Balham High Road	Nightingale	2017/1195		Full	08/05/2017	25	0	0	0	0	25	0	0	0	0	0	0	25
Basement and Ground floor, 77 Lower Richmond Road	Thamesfield	2017/7023		Full	11/07/2018	0	0	0	0	0	0	125	0	0	0	0	125	-125
Basement and Ground floor, 77 Lower Richmond Road	Thamesfield	2019/3792		Full	11/11/2019	0	0	0	0	0	0	120	0	0	0	0	120	-120

											Floo	orspace (n	n²)					
Address	Ward	App.	Phase	Application				Gai	n					Los	S			
				Туре	Date	Shops	Financial and Res Professional	taurants and Cafes	Drinking Establishments	Hot Food Takeaways	Total	Shops	Financial and R Professional		Drinking Establishments	Hot Food Takeaways	Total	Net
Battersea Gasholder, 101 Prince c Wales Drive		2020/0565		Full	21/08/2020	0	0	0	375	0	375	0	0	333	0	0	333	42
Battersea Park East, Queenstowr Road (Battersea Exchange)	Queenstown	2014/4665	Block 10	Full	12/03/2015	26	27	27	0	0	80	0	0	0	0	0	0	80
Battersea Park East, Queenstowr Road (Battersea Exchange)	Queenstown	2014/4665	Viaducts	Full	12/03/2015	388	387	121	0	0	896	0	0	0	0	0	0	896
Battersea Park East, Queenstowr Road (Battersea Exchange)	Queenstown	2019/4013	Block 2	Full	01/06/2020	75	75	75	0	0	225	0	0	0	0	0	0	225
Battersea Park East, Queenstowr Road (Battersea Exchange)	Queenstown	2019/4013	Block 3	Full	01/06/2020	82	82	82	0	0	246	0	0	0	0	0	0	246
Broadway Studio, 28 Tooting High Street	Tooting	2019/4907		Full	30/01/2020	97	97	97	0	0	291	290	0	290	0	0	580	-289
Brocklebank Health Centre, 249 Garratt Lane (and others) 229-247 Garratt Lane (Garratt Lane and Atheldene Regeneratio n Site)	, Earlsfield	2017/4141	Demolitic n	<sup>9</sup> Full	31/07/2020	0	0	0	0	0	0	125	125	125	0	0	375	-375

											Floo	orspace (n	n²)					
Address	Ward	App.	Phase	Application				Gai	n					Los	S			
				Туре	Date	Shops	Financial and Res Professional	taurants and Cafes	Drinking Establishments	Hot Food Takeaways	Total	Shops	Financial and Resta Professional		Drinking Establishments	Hot Food Takeaways	Total	Net
Brocklebank Health Centre, 249 Garratt Lane (and others), 229-247 Garratt Lane (Garratt Lane and Atheldene Regeneratio n Site)	Forlefield	2017/4141	Phase 1 (Comme cial)		31/07/2020	94	94	95	0	0	283	0	0	0	0	0	0	283
Brocklebank Health Centre, 249 Garratt Lane (and others), 229-247 Garratt Lane (Garratt Lane (Garratt Lane and Atheldene Regeneratio n Site)	Forlefield	2017/4141	Phase 2 (commer cial)		31/07/2020	141	47	47	0	0	235	0	0	0	0	0	0	235
Car Park @ Putney Exchange, Putney High Street	Thamesfield	2019/0124		Full	20/09/2019	0	0	995	0	0	995	0	0	0	0	0	0	995
Carlson Court, 116 Putney Bridge Road	Thamesfield	2020/2511	Change of Use	Full	04/09/2020	41	0	41	0	0	82	0	0	0	0	0	0	82
Falcon Wharf, 32-34 Lombard Road (Hotel Rafayel)	St Mary's Park	2016/5132		Full	28/10/2016	0	0	0	0	0	0	11	0	0	0	0	11	-11
First floor, 107-109 Wandsworth High Street	Southfields	2017/6149		Full	12/04/2018	168	0	0	0	0	168	0	0	0	0	0	0	168

											Floo	orspace (r	n²)					
Address	Ward	App.	Phase	Application				Gai	n					Los	S			
				Туре	Date	Shops	Financial and Re Professional	estaurants and Cafes	Drinking Establishments	Hot Food Takeaways	Total	Shops	Financial and Rest Professional	aurants and Cafes	Drinking Establishments	Hot Food Takeaways	Total	Net
Former Prices Candles Factory, 110 York Road	St Mary's Park	2017/0745	Demolitio n	<sup>D</sup> Full	05/12/2019	0	0	0	0	0	0	2,865	0	0	0	0	2,865	-2,865
Former Prices Candles Factory, 110 York Road	St Mary's Park	2017/0745	BUILDIN G 4	l Full	05/12/2019	80	80	80	80	0	320	0	0	0	0	0	0	320
Former Prices Candles Factory, 110 York Road	St Mary's Park	2017/0745	BUILDIN G 5	l Full	05/12/2019	1,258	0	0	0	0	1,258	0	0	0	0	0	0	1,258
Former Prices Candles Factory, 110 York Road	St Mary's Park	2017/0745	BUILDIN GS 1, 2 & 3 (extn)		05/12/2019	791	791	791	792	0	3,165	0	0	0	0	0	0	3,165
Former White Lion P.H., 14-16 Putney High Street	Thamesfield	2018/5111		Full	02/04/2019	0	0	0	595	0	595	0	0	0	1,260	0	1,260	-665
Ground Floor, 231 Merton Road	Southfields	2019/3065		Full	09/09/2019	0	0	0	0	0	0	0	80	0	0	0	80	-80
Jessica House, Red Lion Square	Southfields	2020/1588		Full	30/06/2020	25	25	25	0	0	75	0	0	0	0	0	0	75
Jessica House, Red Lion Square	Southfields	2020/3271		Full	12/03/2021	0	0	0	0	0	0	0	317	0	0	0	317	-317

Official											Floo	orspace (n	1²)					
Address	Ward	App.	Phase	Application	Decision			Gai	n					Los	s			
Address	Ward		Thuse	Туре	Date	Shops	Financial and Res Professional	taurants and Cafes	Drinking Establishments	Hot Food Takeaways	Total	Shops	Financial and Res Professional		Drinking Establishments	Hot Food Takeaways	Total	Net
New Covent Garden Market, Nine Elms Lane (Combined Main Market, Entrance site and Thessaly College site)	Queenstown	2014/2810	Apex Sit	e Outline	11/02/2015	785	785	785	785	784	3,924	0	0	0	0	0	0	3,924
New Covent Garden Market, Nine Elms Lane (Combined Main Market, Entrance site and Thessaly College site)	Queenstown	2014/2810	Entrance Site	<sup>9</sup> Outline	11/02/2015	88	88	88	87	87	438	0	0	0	0	0	0	438
Palmerston Court, 1-3 Havelock Terrace	Queenstown	2020/2837	Demoliti n	<sup>o</sup> Full	08/03/2021	0	0	0	0	0	0	0	0	0	813	0	813	-813
Palmerston Court, 1-3 Havelock Terrace	Queenstown	2020/2837	Block A	Full	08/03/2021	0	0	0	320	0	320	0	0	0	0	0	0	320
Palmerston Court, 1-3 Havelock Terrace	Queenstown	2020/2837	Block C	Full	08/03/2021	70	0	0	0	0	70	0	0	0	0	0	0	70
Prince of Wales, 186 Battersea Bridge Road	Park	2017/3434		Full	22/09/2017	330	0	0	0	0	330	0	0	0	330	0	330	0
Richmond Mansions, Lower Richmond Road	Thamesfield	2016/0742		Full	05/08/2016	15	0	0	0	0	15	0	0	0	0	0	0	15

											Floo	orspace (r	n²)					
Address	Ward	App.	Phase	Application Type	Decision Date			Gai						Los				
				туре	Date	Shops	Financial and Res Professional	staurants and Cafes	Drinking Establishments	Hot Food Takeaways	Total	Shops	Financial and R Professional		Drinking Establishments	Hot Food Takeaways	Total	Net
Shell Savoy Filling Station, 262 York Road	St Mary's Park	2016/5329		Full	08/08/2017	62	62	0	0	0	124	1,532	0	0	0	0	1,532	-1,408
South Lambeth Goods Depot, Cringle St./Battersea Park Rd., Kirtling Street (Battersea Power Station)	Queenstown	2020/1028	Phase 3 (RS-4)	Full	17/04/2020	0	0	1,332	1,331	1,331	3,994	0	0	0	0	0	0	3,994
South Lambeth Goods Depot, Cringle St./Battersea Park Rd., Kirtling Street (Battersea Power Station)	Queenstown	2020/1028	Phase 3	Full	17/04/2020	11,966	11,965	0	0	0	23,931	0	0	0	0	0	0	23,931
The Mission Hall, Walkers Place	Thamesfield	2020/0137		Full	01/06/2020	0	0	0	0	0	0	0	0	69	0	0	69	-69
Tideway Industrial Estate, 87 Kirtling Street (Riverlight)	Queenstown	2020/2935	Riverligh 4 (Block C)		07/09/2020	0	0	0	0	0	0	0	0	185	0	0	185	-185
Tooting Constitutiona I Club, 111- 113 Tooting High Street		2018/0230		Full	25/09/2018	0	0	89	0	0	89	0	0	0	0	0	0	89

											Flo	orspace (n	n²)					
Address	Ward	App.	Phase	Application				Gai	n					Los	S			
				Туре	Date	Shops	Financial and Re Professional	estaurants and Cafes	Drinking Establishments	Hot Food Takeaways	Total	Shops	Financial and Rest Professional	aurants and Cafes	Drinking Establishments	Hot Food Takeaways	Total	Net
Unit 39a and 49B Meridian House, Juniper Drive	n St Mary's Park	2017/1411		Full	24/05/2017	0	0	0	0	0	0	87	87	87	0	0	261	-261
Upper floors 535 Garratt Lane		2018/1619		Full	31/05/2018	0	0	0	0	0	0	147	0	0	0	0	147	-147
41-59 Battersea Park Road (Booker and BMW Sites)	Queenstown	2015/6813	Block A	Full	28/03/2019	77	77	77	0	0	231	0	0	0	0	0	0	231
41-59 Battersea Park Road (Booker and BMW Sites)		2015/6813	Block B	Full	28/03/2019	37	37	37	0	0	111	0	0	0	0	0	0	111
113 St Johns Hill	<sup>3</sup> Fairfield	2019/0014		Full	28/06/2019	26	26	0	0	0	52	78	0	0	0	0	78	-26
303-307 Balham High Road	Bedford	2019/1326		Full	20/05/2019	0	0	0	0	0	0	0	0	173	0	0	173	-173
7 Putney Hil	East Putney	2019/1948		Full	26/09/2019	78	0	0	0	0	78	173	0	0	0	0	173	-95
The Ship Inn, 41 Jews Row	Fairfield	2018/3297		Full	13/11/2018	0	0	0	66	0	66	0	0	0	0	0	0	66
37-39 St Johns Road	Northcote	2018/3669		Full	03/02/2020	95	0	95	0	0	190	424	0	0	0	0	424	-234
2-3 Greaves Place	Tooting	2019/4278		Full	26/11/2019	0	0	0	0	0	0	576	0	0	0	0	576	-576
329-339 & 45-53 Putne Bridge Road & Putney High Street, Putney Bridge Road (The Blades	Thamesfield	2020/1615	Demoliti n	<sup>o</sup> Full	27/10/2020	0	0	0	0	0	0	2,566	0	151	0	0	2,717	-2,717

											Flo	orspace (n	n²)					
Address	Ward	App.	Phase	Application				Gai	n					Los	s			
				Туре	Date	Shops	Financial and Res Professional	staurants and Cafes	Drinking Establishments	Hot Food Takeaways	Total	Shops	Financial and Re Professional	staurants and Cafes	Drinking Establishments	Hot Food Takeaways	Total	Net
329-339 & 45-53 Putney Bridge Road & Putney High Street, Putney Bridge Road (The Blades)	Thamesfield	2020/1615	Commer cial	Full	27/10/2020	1,158	0	64	0	0	1,222	0	0	0	0	0	0	1,222
60 Fairfield Street	Fairfield	2019/1181		Full	16/07/2019	0	0	0	0	0	0	0	0	45	0	0	45	-45
Clyde House (sainsbury's), 4 Enterprise Way	' Thamesfield	2018/5362		Full	14/01/2019	20	0	0	0	0	20	80	0	0	0	0	80	-60
150a-170 & 2-8 Thornsett Road, Penwith Road	Earlsfield	2019/1426		Full	26/07/2019	1,233	0	0	0	0	1,233	0	0	0	0	0	0	1,233
150a-170 & 2-8 Thornsett Road, Penwith Road	Earlsfield	2019/1427	LEVEL 1	Full	26/07/2019	1,251	0	0	0	0	1,251	0	0	0	0	0	0	1,251
39-43 and 39 43a, 39-43 West Hill	East Putney	2016/6386		Full	31/01/2017	0	0	0	0	0	0	279	0	0	0	0	279	-279
64-64c Battersea Rise	Northcote	2017/0153		Full	02/05/2017	0	0	275	0	0	275	0	0	236	0	0	236	39
64-64c Battersea Rise	Northcote	2019/5520		Full	28/04/2020	0	0	275	0	0	275	0	0	234	0	0	234	41
142 Northcote Road	Northcote	2018/1973		Full	18/06/2018	48	48	0	0	0	96	190	0	0	0	0	190	-94
Post Office, 355 Upper Richmond Road	West Putney	2018/2218		Full	09/07/2018	22	0	0	0	0	22	39	0	0	0	0	39	-17

											Floo	orspace (r	n²)					
Address	Ward	Арр.	Phase	Application				Gai	n					Los	S			
				Туре	Date	Shops	Financial and Res Professional	taurants and Cafes	Drinking Establishments	Hot Food Takeaways	Total	Shops	Financial and Res Professional	taurants and Cafes	Drinking Establishments	Hot Food Takeaways	Total	Net
1 East Hill	Fairfield	2019/2186	Amende d commerci ial floorspace e	<sup>C</sup> Full	23/08/2019	48	48	48	0	0	144	0	0	0	0	0	0	144
Storage shed, 25a Osiers Road	Thamesfield	2018/2383		Full	03/07/2018	26	0	0	0	0	26	0	0	0	0	0	0	26
The Antelope P.H., 76 Mitcham Road	Graveney	2018/2242		Full	01/11/2018	0	0	0	443	0	443	0	0	0	1,164	0	1,164	-721
299-303 Battersea Park Road	Queenstown	2018/2462		Full	08/08/2018	119	0	0	0	0	119	174	0	0	0	0	174	-55
69 Balham High Road	Balham	2018/3071		Full	16/08/2018	0	0	0	0	0	0	85	0	0	0	0	85	-85
Unit 5, 148- 150 Penwith Road	Earlsfield	2019/2848		Full	01/10/2019	19	0	0	0	0	19	0	0	0	0	0	0	19
26 Brookwood Road	Southfields	2018/3140		Full	28/08/2018	0	0	0	0	0	0	42	0	0	0	0	42	-42
York Road Business Centre, 55- 59 Lombard Road	St Mary's Park	2018/3776	PHASE 2	2 Full	18/04/2019	1,007	0	0	0	0	1,007	0	0	0	0	0	0	1,007
842 Garratt Lane	Tooting	2020/2195		Full	20/10/2020	0	0	0	0	0	0	0	38	0	0	0	38	-38
842 Garratt Lane	Tooting	2019/5224		Full	19/02/2020	0	52	0	0	0	52	0	39	0	0	0	39	13
Railway Arches 85- 98, Queenstown Road	Queenstown	2018/1915		Full	26/11/2018	138	119	208	88	0	553	0	0	0	0	0	0	553
206-212 Garratt Lane	Earlsfield	2018/5550		Full	25/01/2019	0	0	0	0	0	0	133	0	0	0	0	133	-133
124 Battersea Park Road	Queenstown	2018/5130		Full	27/02/2019	43	42	0	0	0	85	0	0	0	0	0	0	85

											Flo	orspace (n	n²)					
Address	Ward	App.	Phase	Application				Gai	in					Los	s			
				Туре	Date	Shops	Financial and Res Professional	taurants and Cafes	Drinking Establishments	Hot Food Takeaways	Total	Shops	Financial and Re Professional		Drinking Establishments	Hot Food Takeaways	Total	Net
The Northcote Library, Chatham Hall and garages west of Chatham Hall, 155e Northcote Road	Northcote	2018/5833	SITE 2 Retail	Full	25/03/2020	388	0	0	0	0	388	0	0	0	0	0	0	388
92 East Hill	Fairfield	2019/4024		Full	18/02/2020	0	56	0	0	0	56	0	153	0	0	0	153	-97
rear of, 92 East Hill	Fairfield	2019/4023		Full	24/02/2020	0	37	0	0	0	37	0	0	0	0	0	0	37
Site of York Road, Winstanley Road (Part of Estate, York Gardens and Winstanley Estate)	Latchmere	2019/0024	Block 1/	4 Full	29/01/2021	17	18	18	18	18	89	0	0	0	0	0	0	89
Site of York Road, Winstanley Road (Part of Estate, York Gardens and Winstanley Estate)	Latchmere	2019/0024	Block 1	3 Full	29/01/2021	256	256	256	256	256	1,280	0	0	0	0	0	0	1,280
Site of York Road, Winstanley Road (Part of Estate, York Gardens and Winstanley Estate)	Latchmere	2019/0024	Block 5	Full	29/01/2021	49	48	49	49	49	244	0	0	0	0	0	0	244

											Floo	orspace (n	n²)					
Address	Ward	App.	Phase	Application				Gai	n					Los	s			
				Туре	Date	Shops	Financial and Res Professional	taurants and Cafes	Drinking Establishments	Hot Food Takeaways	Total	Shops	Financial and Resta Professional		Drinking Establishments	Hot Food Takeaways	Total	Net
Site of York Road, Winstanley Road (Part of Estate, York Gardens and Winstanley Estate)	Latchmere	2019/0024	Blocks 2 4 and 7- 14		29/01/2021	655	655	655	655	655	3,275	0	0	0	0	0	0	3,275
Site of York Road, Winstanley Road (Part of Estate, York Gardens and Winstanley Estate)	Latchmere	2019/0024	Blocks A S	<sup>∽</sup> Full	29/01/2021	169	94	94	94	94	545	0	0	0	0	0	0	545
144 Northcote Road	Northcote	2019/0363		Full	25/03/2019	23	23	0	0	0	46	90	0	0	0	0	90	-44
Western Riverside Waste Authority Civic Amenity Site, Smugglers Way (Waste Disposal Site)	, Fairfield	2018/5569		Full	07/03/2019	0	12	0	0	0	12	0	0	0	0	0	0	12
Road	Nightingale	2020/1233	Demoliti n	<sup>o</sup> Full	22/07/2020	0	0	0	0	0	0	312	0	0	0	0	312	-312
336-338 Balham High Road	Nightingale	2020/1233		Full	22/07/2020	40	40	40	0	0	120	0	0	0	0	0	0	120
91 St Johns Road	Northcote	2019/0843		Full	18/04/2019	20	0	0	0	0	20	23	0	0	0	0	23	-3
91 St Johns Road	Northcote	2019/2504		Full	02/08/2019	30	0	0	0	0	30	45	0	0	0	0	45	-15
127-129 Wandsworth High Street	Southfields	2020/1327		Full	19/10/2020	0	105	0	0	0	105	0	155	0	0	0	155	-50

											Floc	orspace (n	n²)					
Address	Ward	App.	Phase	Application				Gai	n					Los	s			
Address	Ward	746.	Thuse	Туре	Date	Shops	Financial and Re Professional	staurants and Cafes	Drinking Establishments	Hot Food Takeaways	Total	Shops	Financial and Res Professional	staurants and Cafes	Drinking Establishments	Hot Food Takeaways	Total	Net
133 Wandsworth High Street	Southfields	2020/2954		Full	17/03/2021	0	45	0	0	0	45	27	0	0	0	32	59	-14
Unit B5 Southside Shopping Centre, 12 Garratt Lane	Southfields	2020/4937		Full	12/02/2021	0	0	0	0	0	0	0	0	289	0	0	289	-289
Royal Mail Group Site, Ponton Road (Nine Elms Park)	Queenstown	2019/2293	Plot A	Full	25/03/2020	26	26	26	26	26	130	0	0	0	0	0	0	130
Main Site, Ballymore, cent[?] (Embassy Gardens)	Queenstown	2019/3324	A01	Outline	03/12/2019	254	0	254	0	0	508	0	0	0	0	0	0	508
Main Site, Ballymore, cent[?] (Embassy Gardens)	Queenstown	2020/3139	A05	Outline	17/09/2020	168	168	328	168	168	1,000	0	0	0	0	0	0	1,000
Duchess Belle P.H, 101 Battersea Park Road	Queenstown	2019/4237		Full	10/11/2020	0	0	0	238	0	238	0	0	0	353	0	353	-115
Starr and Garter, 4 Lower Richmond Road	Thamesfield	2020/0084		Full	20/10/2020	0	0	0	503	0	503	0	0	0	1,269	0	1,269	-766
122 Upper Richmond Road	Thamesfield	2021/0297		Full	22/03/2021	0	0	0	0	49	49	0	0	0	0	57	57	-8
Unit C, Molasses	St Mary's Park	2019/4818		Full	26/03/2020	0	0	0	0	0	0	0	0	310	0	0	310	-310
92a and 90- 92, Balham High Road	Balham	2019/3486		Full	02/12/2019	0	0	0	224	0	224	403	0	0	208	0	611	-387

										Floo	orspace (n	n²)					
Ward	App.	Phase					Gai	n					Los	s			
			туре	Date	Shops	Financial and Re Professional	staurants and Cafes	Drinking Establishments	Hot Food Takeaways	Total	Shops	Financial and Resta Professional	urants and Cafes	Drinking Establishments	Hot Food Takeaways	Total	Net
St Mary's Park	2019/5484	Internal Amenitie s Linked Block A & B	Full	30/11/2020	0	0	120	0	0	120	0	0	0	0	0	0	120
Fairfield	2020/0503		Full	09/04/2020	50	0	0	0	0	50	122	0	0	0	0	122	-72
Balham	2020/4621		Full	08/02/2021	0	0	9	0	0	9	0	0	0	0	0	0	9
Shaftesbury	2019/2633		Full	14/08/2019	40	0	0	0	0	40	93	0	0	0	0	93	-53
Northcote	2020/0022		Full	15/07/2020	0	0	190	0	0	190	190	0	0	0	0	190	0
East Putney	2020/0407		Full	20/05/2020	0	32	0	0	0	32	0	0	0	0	65	65	-33
Thamesfield	2020/2130		Full	06/11/2020	0	0	20	0	0	20	0	0	50	0	0	50	-30
Graveney	2019/4999	2	Full	11/08/2020	0	0	89	0	0	89	0	0	0	0	0	0	89
Graveney	2020/3193		Full	06/11/2020	55	0	0	0	0	55	89	0	0	0	0	89	-34
Graveney	2020/0741		Full	11/05/2020	113	0	0	0	0	113	135	0	0	0	0	135	-22
Fairfield	2020/0752		Full	26/05/2020	43	43	0	0	0	86	215	0	0	0	0	215	-129
Fairfield	2019/5567		Full	24/06/2020	0	0	0	0	0	0	0	0	160	0	0	160	-160
	St Mary's Park Fairfield Balham Shaftesbury Chartestield Shaftesbury Graveney Graveney Graveney Fairfield	St Mary's Park2019/5484Fairfield2020/0503Balham2020/4621Shaftesbury2019/2633Northcote2020/0022East Putney2020/0022Thamesfield2020/2130Graveney2019/4999Graveney2020/3193Graveney2020/0741Fairfield2020/0752	St Mary's Park2019/5484Internal Amenitie Shinked Bolock AFairfield2020/0503-Balham2020/4621-Shaftesbury2019/2633-Northcote2020/0022-Thamesfield2020/2130-Graveney2019/49992Graveney2020/3193-Graveney2020/0741-Fairfield2020/0752-	wardApp.PraseTypeSt Mary's Park2019/5484Internal Amenitie S Linked Block A & BFullFairfield2020/0503FullBalham2020/4621FullShaftesbury2019/2633FullShaftesbury2020/0022FullCast Putney2020/0107FullThamesfield2020/2130FullGraveney2019/49992FullGraveney2020/0741FullFairfield2020/0752Full	vard         App.         Prase         Type         Date           St Mary's Park         2019/5484         Internal Amenitie s Linked Block A & B         Full         30/11/2020           Fairfield         2020/0503         Full         09/04/2020           Balham         2020/4621         Full         08/02/2021           Shaftesbury         2019/2633         Full         14/08/2019           Northcote         2020/0022         Full         15/07/2020           East Putney         2020/2130         Full         06/11/2020           Graveney         2019/4999         2         Full         06/11/2020           Graveney         2020/3193         Full         01/08/2020         11/08/2020           Graveney         2020/0741         Full         06/11/2020         20/07/2020           Graveney         2020/0752         Full         06/11/2020         20/07/2020	vario         App.         Phase Type         Date         Shops           St Mary's Park         2019/5484         Internal Amenitie Block A & B         30/11/2020         0           Fairfield         2020/0503         Full         09/04/2020         50           Balham         2020/4621         Full         08/02/2021         0           Shaftesbury         2019/2633         Full         14/08/2019         40           Northcote         2020/0022         Full         15/07/2020         0           East Putney         2020/2130         Full         06/11/2020         0           Graveney         2019/4999         2         Full         11/08/2020         0           Graveney         2020/0741         Full         06/11/2020         0         55           Graveney         2020/0741         Full         06/11/2020         55           Graveney         2020/0752         Full         11/05/2020         113	Ward         App.         Prase Type         Date         Shops         Financial and Re Professional           St Mary's Park         2019/5484         Internal Amenitie Block A & B         30/11/2020         0         0           Fairfield         2020/0503         Full         09/04/2020         50         0           Baiham         2020/4621         Full         08/02/2021         0         0           Shaftesbury         2019/2633         Full         14/08/2019         40         0           Northcote         2020/0022         Full         15/07/2020         0         0         0           East Putney         2020/2130         Full         06/11/2020         0         0         0           Graveney         2019/4999         2         Full         11/08/2020         0         0         0           Graveney         2020/0741         Full         06/11/2020         55         0         0           Graveney         2020/0741         Full         11/05/2020         113         0         0           Fairfield         2020/0752         Full         26/05/2020         43         43         43	Ward         App.         Phase         Type         Date         Shops         Financial and Restaurants and Professional           St Mary's Park.         2019/544         Internal summities Linked Block A & B         30/11/2020         0         0         120           Fairfield         2020/0503         Full         09/04/2020         50         0         0           Balham         2020/0523         Full         08/02/2021         0         0         9           Shaftesbury         2019/2633         Full         14/08/2019         40         0         0           Raftesbury         2020/0022         Full         15/07/2020         0         32         0           Northcote         2020/0022         Full         06/11/2020         0         32         0           Thamesfield         2020/2130         Full         06/11/2020         0         0         20           Graveney         2020/3193         Full         06/11/2020         55         0         0           Graveney         2020/0741         Full         11/05/2020         113         0         0           Fairfield         2020/0752         Full         26/05/2020         43         43         <	Ward         App.         Prase         Type         Date         Shops         Prinacial and Restaurants and Professional         Drinking Cafes           St Mary's Park         2019/5484 S B         Internal Amenite s Linked Full         30/11/2020         0         0         120         0           Fairfield         2020/0503         Full         09/04/2020         50         0         0         0           Balham         2020/4621         Full         09/02/2021         0         0         0         0         0           Shaftesbury         2019/2633         Full         14/08/2019         40         0         0         0         0           Shaftesbury         2019/2633         Full         15/07/2020         0         32         0         0         0           Rast Putney         2020/0407         Full         20/05/2020         0         32         0         0         0           Graveney         2019/4999         2         Full         11/08/2020         0         0         89         0           Graveney         2020/0741         Full         06/11/2020         55         0         0         0         0           Graveney         20	Ward         App.         Phase         Type         Date         Shops         Financial and Restaurants and Orderesional         Dinking Establishments         Hot Food Takeaverys           Sit Mary's         2019/544         Internati Bickeck         Janentile Sit Mary's         30/11/2020         50         0	Ward         App.         Phase         Application Type         Decision Data         Gain         Test Establishments         Hot Food Establishments         Total           Si Mary's Park         2019/544         Internal Amenite Block A & B         30/11/202         0         0         120         0         0         120           Fairfield         2020/0503         Full         09/04/2020         50         0         0         0         9         0         0         9           Balham         2020/0523         Full         09/02/2021         0         0         9         0         0         9         0         0         9           Shafesbury         2019/2633         Full         14/08/2019         40         0         0         0         190         0         190           Rest Puthey         2020/022         Full         15/07/2020         0         32         0         0         32           Graveney         2020/407         Full         06/11/2020         0         0         20         20         0         20           Graveney         2019/4999         2         Full         11/08/2020         65         0         0         0	Ward         App.         Phase         Application pathon pathon pathon pathon pathon pathon pathon protestand and Restaurants and Calles         Internal Amerikan Amer	Ward         App.         Prise         Type         Date         Stops         Financial and Restaurants and Professional         Diriking Labora         Hot Food Taxessing         Total         Stops         Financial and Restaurants and Professional         Diriking Labora         Hot Food Taxessing         Total         Stops         Financial and Resta Professional           St Mary's Park         2019/642         Full         30/11/2020         50         0         0         0         0         120         0         0         120         0         0         120         0         0         0         0         120         0 <td>Ward         App.         Phose         Opplication Type         Decision Date         Tendeal and Restaurants and Professional         Oating Case         Hot Food Eablishmens         Hot Food Teaseneys         Teaseneys         <thteaseneys< th=""> <thteaseneys< th="">         Teas</thteaseneys<></thteaseneys<></td> <td>Ward         App.         Prace         Appleation         Decision         Gain         Less           State         Internate         Sologe         Protectional ecolation         Code         Establishees         TelePiced         <td< td=""><td>Ward         Prine         Prine         Decision         Control         Control         Decision         Control         Decision         Prine         Prine/Link of Materials         Prink         Prink         Prink</td><td>Write         Prior         Description         Description         Control or state in the state of t</td></td<></td>	Ward         App.         Phose         Opplication Type         Decision Date         Tendeal and Restaurants and Professional         Oating Case         Hot Food Eablishmens         Hot Food Teaseneys         Teaseneys         Teaseneys <thteaseneys< th=""> <thteaseneys< th="">         Teas</thteaseneys<></thteaseneys<>	Ward         App.         Prace         Appleation         Decision         Gain         Less           State         Internate         Sologe         Protectional ecolation         Code         Establishees         TelePiced         TelePiced <td< td=""><td>Ward         Prine         Prine         Decision         Control         Control         Decision         Control         Decision         Prine         Prine/Link of Materials         Prink         Prink         Prink</td><td>Write         Prior         Description         Description         Control or state in the state of t</td></td<>	Ward         Prine         Prine         Decision         Control         Control         Decision         Control         Decision         Prine         Prine/Link of Materials         Prink         Prink         Prink	Write         Prior         Description         Description         Control or state in the state of t

											Floc	orspace (n	n²)					
Address	Ward	Арр.	Phase	Application				Gai	n					Los	s			
, lucioco		, ipp.	Thuếc	Туре	Date	Shops	Financial and Res Professional	staurants and Cafes	Drinking Establishments	Hot Food Takeaways	Total	Shops	Financial and Resta Professional	aurants and Cafes	Drinking Establishments	Hot Food Takeaways	Total	Net
193-197 Upper Tooting Road	Tooting	2019/2924	Commer cial 193- 197	Full	24/02/2020	327	0	0	0	0	327	374	0	0	0	0	374	-47
57-63 Tooting High Street	Graveney	2019/1697		Full	10/06/2019	923	0	0	0	0	923	890	0	0	0	0	890	33
Unit 1 Dolphin House, Smugglers Way	Fairfield	2020/0892		Full	18/06/2020	0	0	0	0	0	0	0	0	891	0	0	891	-891
7a Putney Bridge Road	Fairfield	2020/2171	Demolitic n	Full	15/09/2020	0	0	0	0	0	0	277	0	0	0	0	277	-277
252-254 Upper Tooting Road	Tooting	2019/5000		Full	18/02/2020	76	0	0	0	0	76	157	0	0	0	0	157	-81
521-525 Battersea Park Road	Latchmere	2020/0040		Full	17/09/2020	6	0	0	0	0	6	0	0	0	0	0	0	6
8 Balham Hill (1-14 Qube Court)	Balham	2019/5173		Full	17/02/2020	163	0	0	0	0	163	327	0	0	0	0	327	-164
48 & 48A, 48 Lower Richmond Road	Thamesfield	2019/3823		Full	29/10/2019	58	0	0	0	0	58	68	0	0	0	0	68	-10
565 Garratt Lane	Earlsfield	2020/4666		Full	08/03/2021	0	0	0	0	0	0	50	0	0	0	0	50	-50
62 Lavender Hill	Shaftesbury	2020/0412		Full	23/04/2020	51	0	0	0	0	51	0	0	129	0	0	129	-78
212-218 Putney Bridge Road	Thamesfield	2020/1497		Full	22/06/2020	445	0	0	0	0	445	964	0	0	0	0	964	-519
40 Lavender Hill	Shaftesbury	2019/1680		Full	10/06/2019	43	0	0	0	0	43	0	0	0	0	138	138	-95
292 Cavendish Road	Balham	2020/0740		Full	22/04/2020	0	0	0	0	0	0	0	0	68	0	0	68	-68
788 Garratt Lane	Tooting	2020/1024		Full	25/06/2020	32	0	0	0	0	32	28	0	0	0	0	28	4
133 Lavender Hill	Shaftesbury	2020/1326		Full	09/07/2020	0	0	0	0	0	0	0	0	110	0	0	110	-110

											Floo	orspace (r	n²)					
Address	Ward	App.	Phase	Application				Gai	n					Los	s			
Address	Ward		Thuse	Туре	Date	Shops	Financial and Res Professional	staurants and Cafes	Drinking Establishments	Hot Food Takeaways	Total	Shops	Financial and Re Professional	estaurants and Cafes	Drinking Establishments	Hot Food Takeaways	Total	Net
190 Battersea Park Road	Latchmere	2020/1818		Full	21/07/2020	21	0	0	0	0	21	0	0	0	0	0	0	21
Ground floor 186 Trinity Road	, Nightingale	2019/3361		Full	15/11/2019	0	0	0	0	0	0	48	0	0	0	0	48	-48
26 Upper Richmond Road	East Putney	2019/1498		Full	30/05/2019	0	0	0	0	0	0	0	0	71	0	0	71	-71
191 Balham High Road	Bedford	2019/3705		Full	07/11/2019	110	0	0	0	0	110	146	0	0	0	0	146	-36
855 Garratt Lane	Earlsfield	2019/3862		Full	26/11/2019	0	0	0	0	0	0	21	0	0	0	0	21	-21
Land r/o West Hill Service Station, 134 West Hill	East Putney	2019/1560		Full	10/09/2019	220	0	0	0	0	220	88	0	0	0	0	88	132
50-52 Upper Tooting Road	Tooting	2020/0472	50	Full	08/10/2020	37	0	0	0	0	37	65	0	0	0	0	65	-28
50-52 Upper Tooting Road	Tooting	2020/0472	52	Full	08/10/2020	0	0	0	0	77	77	0	0	0	0	77	77	0
17 & 19 Wimbledon Road	Tooting	2017/4568		Full	10/05/2018	0	0	57	0	0	57	57	0	0	0	0	57	0
Bank House, 250 Wimbledon Park Road	West Hill	2020/1466		Full	10/07/2020	0	0	0	0	0	0	0	54	0	0	0	54	-54
241-243 Wimbledon Park Road	Southfields	2016/5828		Full	29/11/2016	88	0	0	0	0	88	0	88	0	0	0	88	0
97 East Hill	Fairfield	2019/1924		Full	29/08/2019	62	0	0	0	0	62	130	0	0	0	0	130	-68
Ground floor 27, 27 Replingham Road	, Southfields	2020/4896		Full	10/02/2021	0	0	0	0	0	0	60	0	0	0	0	60	-60
10 Enterprise Way	Thamesfield	2020/2545		Full	10/09/2020	26	26	0	0	0	52	0	128	0	0	0	128	-76

											Flo	orspace (n	n²)					
Address	Ward	App.	Phase	Application	Decision			Gai	n					Los	S			
				Туре	Date	Shops	Financial and Res Professional	taurants and Cafes	Drinking Establishments	Hot Food Takeaways	Total	Shops	Financial and Re Professional	staurants and Cafes	Drinking Establishments	Hot Food Takeaways	Total	Net
253 Franciscan Road	Graveney	2020/3741		Full	01/12/2020	0	0	0	0	0	0	35	0	0	0	0	35	-35
rear of, 51- 53 Northcote Road	Northcote	2020/3753		Full	15/12/2020	0	0	0	0	0	0	0	0	101	0	0	101	-101
309 Garratt Lane	Earlsfield	2020/3415		Full	16/12/2020	0	0	0	0	0	0	0	65	0	0	0	65	-65
479 Garratt Lane	Earlsfield	2020/3871		Full	06/01/2021	100	0	0	0	0	100	48	0	0	0	0	48	52
Unit A Discovery House, Juniper Drive (Battersea Reach)	St Mary's Park	2020/4203		Full	12/01/2021	0	0	0	0	0	0	172	0	0	0	0	172	-172
Neals Nursery, Heathfield Road	Wandsworth Common	2020/3843		Full	19/01/2021	1,223	0	0	0	0	1,223	1,200	0	0	0	0	1,200	23
85 Falcon Road	Latchmere	2020/4687		Full	03/03/2021	0	0	58	0	0	58	0	0	0	0	0	0	58
22 Upper Richmond Road	East Putney	2020/4959		Full	09/03/2021	0	0	0	0	0	0	0	0	101	0	0	101	-101
The Boat & Dragon PH, 180 Lower Richmond Road (1-6 Sadlers Gate Mews, Commondal e SW15 1HD 1-3 Sadlers House)	: Thamesfield	2020/5062		Full	15/03/2021	0	0	0	0	0	0	217	0	0	0	0	217	-217
12 Upper Tooting Road	Nightingale	2021/0373		Full	25/03/2021	0	0	186	0	0	186	186	0	0	0	0	186	0
285-287 Putney Bridge Road	Thamesfield	2021/0535		Full	31/03/2021	0	0	0	0	0	0	203	0	202	0	0	405	-405
Total						30,323	17,525	9,168	8,578	3,608	69,202	25,460	1,553	4,720	7,015	455	39,203	29,999

## Retail Use Classes Schedule 2.5 Prior Approval / Certificate of Lawful Development

										Flo	oorspace	(m²)					
Address	Ward	App. Phase	Application				Gaiı	ı					Los	s			
			Туре	Date	Shops	Financial and Resta Professional	urants and Cafes	Drinking Establishments	Hot Food Takeaways	Total	Shops	Financial and Res Professional	taurants and Cafes	Drinking Establishments	Hot Food Takeaways	Total	Net
107 Allfarthing Lane	Earlsfield	2017/4296	Prior Approval	15/11/2017	0	0	0	0	0	0	89	0	0	0	0	89	-89
107 Allfarthing Lane	Earlsfield	2021/0438	Prior Approval	25/03/2021	0	0	0	0	0	0	93	0	0	0	0	93	-93
11 Webbs Road	Northcote	2017/0015	Prior Approval	10/03/2017	0	0	0	0	0	0	0	19	0	0	0	19	-19
184 Northcote Road	Northcote	2020/0599	Prior Approval	09/04/2020	38	0	0	0	0	38	95	0	0	0	0	95	-57
203 Replingham Road	Southfields	2019/1304	Prior Approval	14/05/2019	0	0	0	0	0	0	88	0	0	0	0	88	-88
253 Lavender Hil	Shaftesbury	2019/1311	Prior Approval	31/05/2019	0	0	0	0	0	0	0	104	0	0	0	104	-104
259 Putney Bridge Road	Thamesfield	2018/3598	Prior Approval	21/09/2018	0	0	0	0	0	0	61	0	0	0	0	61	-61
Ground Floor, 231 Merton Roac	Southfields	2017/4125	Certificate of Lawful Developmen	21/09/2017	73	0	0	0	0	73	0	0	73	0	0	73	0
10 Tooting High Street	Tooting	2016/2026	Certificate of Lawful Developmen	14/06/2016	45	0	0	0	0	45	45	0	0	0	0	45	0
21 Lavender Hill	Shaftesbury	2019/4846	Prior Approval	02/01/2020	0	0	0	0	40	40	0	0	0	0	117	117	-77
103A Lavender Hil	Shaftesbury	2017/1383	Prior Approval	09/05/2017	0	0	50	0	0	50	50	0	0	0	0	50	0
One Westbury Parade, Balham Hill	Balham	2018/4165	Prior Approval	23/10/2018	0	0	0	0	0	0	45	0	0	0	0	45	-45
Putney Exchange, Unit D2, Putney High Street	Thamesfield	2020/4953	Certificate of Lawfull Developmen	08/02/2021	0	0	0	0	0	0	0	0	0	0	0	0	0

											Flo	oorspace	(m²)					
Address	Ward	App.	Phase	Application				Gair	า					Los	S			
Address	Wald	~րբ.	1 11030	Туре	Date	Shops	Financial and Restar Professional	urants and Cafes	Drinking Establishments	Hot Food Takeaways	Total	Shops	Financial and Resta Professional	aurants and Cafes	Drinking Establishments	Hot Food Takeaways	Total	Net
Public House, 39 Balham High Road	Balham	2019/3061		Prior Approval	10/09/2019	69	0	0	0	0	69	99	0	0	0	0	99	-30
207-217 Lavender Hil	Shaftesbury	2019/4607		Prior Approval	20/12/2019	0	236	0	0	0	236	0	353	0	0	0	353	-117
89 Tooting High Street	Graveney	2020/0189		Prior Approval	28/02/2020	0	0	78	0	0	78	78	0	0	0	0	78	0
116 Mitcharr Lane	Furzedown	2019/4792		Prior Approval	02/01/2020	42	0	0	0	0	42	191	0	0	0	0	191	-149
27-31 Roehamptor High Street	Roehampton and Putney Heath			Prior Approval	06/10/2020	0	0	0	0	0	0	197	0	0	0	0	197	-197
27-31 Roehamptor High Street	Roehampton and Putney Heath	2020/2504		Prior Approval	15/10/2020	116	0	0	0	0	116	190	0	0	0	0	190	-74
69 Webbs Road	Northcote	2020/2360		Prior Approval	28/08/2020	0	0	0	0	0	0	48	0	0	0	0	48	-48
245a Wimbledon Park Road	Southfields	2019/2583		Prior Approval	16/08/2019	0	0	0	0	0	0	0	94	0	0	0	94	-94
Road	Southfields	2019/3302		Prior Approval	25/09/2019	0	0	0	0	0	0	70	0	0	0	0	70	-70
58a Gosberton Road	Nightingale	2019/3563		Prior Approval	04/11/2019	0	0	0	0	0	0	71	0	0	0	0	71	-71
463 Garratt Lane	Earlsfield	2020/0419		Prior Approval	27/03/2020	0	0	0	0	0	0	54	0	0	0	0	54	-54
113 Lavender Hil	Shaftesbury	2020/4148		Certificate of Lawfull Development	01/02/2021	0	0	0	0	0	0	75	0	0	0	0	75	-75
Rear of 188, Mitcham Road	Graveney	2020/4532		Certificate of Lawfull Development	16/02/2021	0	0	0	0	0	0	29	0	0	0	0	29	-29
17 Trinity Road	Nightingale	2021/0197		Prior Approval	15/03/2021	0	0	0	0	0	0	0	48	0	0	0	48	-48
Total						383	236	128	0	40	787	1,668	618	73	0	117	2,476	-1,689

# Retail Use Classes Schedule 2.6 Permission Pending Legal Agreement

											Fl	oorspace (	m²)					
Address	Ward	App.	Phase	Application	Decision			Gair	ı					Loss	6			
				Туре	Date	Shops	Financial and Restau Professional		Drinking Establishments	Hot Food Takeaways	Total	Shops	Financial and Rest Professional		Drinking Establishments	Hot Food Takeaways	Total	Net
31-43 Putney High Street		2017/5724		Pending Legal Agreement		279	279	279	0	0	837	1,088	0	0	0	0	1,088	-251
Homebase, Swandon Way	Fairfield	2020/0011	Demolitio n	Pending Legal Agreement		0	0	0	0	0	0	3,701	0	0	0	0	3,701	-3,701
Homebase, Swandon Way	Fairfield	2020/0011	Commerci al	Pending Legal Agreement		251	251	251	0	0	753	0	0	0	0	0	0	753
Ferrier Stree Industrial Estate and 322 Old York Road, 1 Ferrier Stree	Fairfield	2018/5669	I	Pending Legal Agreement		213	0	0	0	0	213	0	0	0	0	0	0	213
Developmen Site of Alton Estate, Danebury Avenue (Alton Estate)	t Roehampt on and Putney Heath	2019/2516	i Existing	Pending Legal Agreement		0	0	0	0	0	0	566	566	566	0	566	2,264	-2,264
Developmen Site of Alton Estate, Danebury Avenue (Alton Estate)	t Roehampt on and Putney Heath	2019/2516	Portswoo d Place Pavilion	Pending Legal Agreement		75	0	0	0	0	75	0	0	0	0	0	0	75
Developmen Site of Alton Estate, Danebury Avenue (Alton Estate)	t Roehampt on and Putney Heath	2019/2516	Block N	Pending Legal Agreement		250	250	251	0	251	1,002	0	0	0	0	0	0	1,002

											FI	oorspace (	m²)					
Address	Ward	App.	Phase	Application	Decision			Gair	I					Loss	3			
				Туре	Date	Shops	Financial and Restaur Professional	ants and Cafes	Drinking Establishments	Hot Food Takeaways	Total	Shops	Financial and Resta Professional	aurants and Cafes	Drinking Establishments	Hot Food Takeaways	Total	Net
		2019/2516	Block O	Pending Legal Agreement		722	0	0	0	0	722	0	0	0	0	0	0	722
Lolale,	Roehampt on and Putney Heath	2019/2516	Blocks D- J	Pending Legal Agreement		266	266	265	0	265	1,062	0	0	0	0	0	0	1,062
119 St Johns Hill	Fairfield	2020/3391		Pending Legal Agreement		0	0	0	0	0	0	69	0	0	0	0	69	-69
96-108 Upper Tooting Road	Tooting	2019/2869	Demolitio n	Pending Legal Agreement		0	0	0	0	0	0	257	0	0	0	0	257	-257
96-108 Upper Tooting Road	Tooting	2019/2869	GROUND FLOOR	Pending Legal Agreement		0	0	455	0	0	455	0	0	0	0	0	0	455
Total						2,056	1,046	1,501	0	516	5,119	5,681	566	566	0	566	7,379	-2,260

# Retail Use Classes Schedule 2.7 Temporary Permissions

					Floorspace (m <sup>2</sup> )													
Address	Ward	App.	Phase	Application				Gaiı	1					Loss	6			
				Туре	Date	Shops	Financial and Restaura Professional	ants and Cafes	Drinking Establishments	Hot Food Takeaways	Total	Shops	Financial and R Professional	estaurants and Cafes	Drinking Establishments	Hot Food Takeaways	Total	Net
108 Upper Tooting Road	Tooting	2017/2632		Full	##########	0	0	0	0	0	0	0	0	9	0	0	9	-9
Chelsea Bridge Wharf (southern site), Queenstown Road (Phase 5, Residential Blocks F & G (Lanson House & Burnelli House))	Queensto wn	2015/5875		Full	****	0	0	0	0	0	0	0	594	0	0	0	594	-594
	Queensto wn	2018/5518		Full	##########	0	0	0	0	0	0	9,000	0	0	0	0	9,000	-9,000
Ram Brewery, Capital Studios & Duvall Works, Ram Street/Armou ry Way/Wands worth High Street (The Ram Quarter)	Fairfield	2019/1337	Capital Studios 13 Wandswor th Plain Phase 2 Ram Brewery		****	0	0	145	0	0	145	0	0	0	0	0	0	145
The Castle, 38 Tooting High Street	Tooting	2019/1182		Full	##########	0	0	0	135	0	135	0	0	0	0	0	0	135
Total						0	0	145	135	0	280	9,000	594	9	0	0	9,603	-9,323

# Non-Residential Institution, Assembly and Leisure Use Classes Schedule 3.1a Completed in 2019/20 and Occupied

									Floorspace (m <sup>2</sup> )			
Address	)A(and	Annlingtion	Dhase	Application	Decision Data		Gain			Loss		
Address	Ward	Application	Phase	Туре	Decision Date	Non- Residential Institutions	Assembly and Leisure	Total	Non- Residential Institutions	Assembly and Leisure	Total	Net
& 22-23 The Boulevard, 207 Balham High Road (Swan House and The Boulevard)	Bedford	2018/1657		Full	29/05/2018	80	0	80	0	0	0	80
12 Smiths Yard	Earlsfield	2019/2428		Full	01/08/2019	50	0	50	0	0	0	50
120 Northcote Road	Northcote	2019/3621		Full	25/10/2019	50	0	50	0	0	0	50
137 Putney Bridge Road	Thamesfield	2016/7080		Full	01/02/2017	85	0	85	0	0	0	85
14 Enterprise Way (Formally F3 Kennett House)	Thamesfield	2019/2852		Full	22/08/2019	55	54	109	0	0	0	109
148-150 Penwith Road	Earlsfield	2017/6636		Full	15/05/2018	0	0	0	92	0	92	-92
181 Northcote Road	Northcote	2019/3223		Full	02/10/2019	91	0	91	0	0	0	91
190-192 Lavender Hill	Shaftesbury	2019/1409		Full	24/05/2019	142	0	142	0	0	0	142
2 Chatfield Road	St Mary's Park	2018/0732		Full	12/04/2018	0	345	345	0	0	0	345
217 Balham High Road (Rutherford House School)	Bedford	2018/5837		Full	04/02/2019	107	0	107	0	0	0	107
22 Ritherdon Road	Bedford	2019/3992		Full	08/11/2019	50	0	50	0	0	0	50
22 Trewint Street	Earlsfield	2019/3637		Full	20/11/2019	15	0	15	0	0	0	15
243-251 Putney Bridge Road	Thamesfield	2018/3527		Full	19/10/2018	0	655	655	0	0	0	655
269 Putney Bridge Road	Thamesfield	2017/6712		Full	13/03/2018	118	0	118	0	0	0	118
27 Mallinson Road	Northcote	2018/4046		Full	19/10/2018	35	0	35	0	0	0	35
37 Garratt Lane	Fairfield	2018/4173		Full	19/11/2018	0	1,027	1,027	0	0	0	1,027
393 Tildesley Road	West Putney	2019/4987		Full	13/01/2020	83	0	83	0	0	0	83

									Floorspace (m <sup>2</sup> )			
<b>A</b> dalaman	Mand	A	Dhasa	Application	Desision Data		Gain			Loss		
Address	Ward	Application	Phase	Туре	Decision Date	Non- Residential Institutions	Assembly and Leisure	Total	Non- Residential Institutions	Assembly and Leisure	Total	Net
5 Ryeland Boulevard (The Ram Quarter)	Fairfield	2019/1139		Full	31/05/2019	300	0	300	0	0	0	300
593 Garratt Lane	Earlsfield	2018/4077		Full	14/11/2018	0	64	64	0	0	0	64
7 Chivers Passage (The Ram Quarter)	Fairfield	2019/4194		Full	19/11/2019	0	99	99	0	0	0	99
Tooling Road	Tooting	2019/1261		Full	15/05/2019	0	39	39	0	0	0	39
99 Battersea Rise	Northcote	2019/0869		Full	01/07/2019	61	0	61	0	58	58	3
130 Putney High Street	Thamesfield	2018/0559		Full	04/04/2018	138	0	138	0	0	0	138
Blocks M & N Part of units 42 & 43, Juniper Drive	St Mary's Park	2018/0297		Full	30/05/2018	0	57	57	0	0	0	57
Falcon Park, Cabul Road	Latchmere	2016/0501		Full	30/11/2016	0	172	172	0	0	0	172
Graveney School, Welham Road	Furzedown	2017/4508		Full	27/11/2017	1,185	0	1,185	0	0	0	1,185
Road	Northcote	2019/0851		Full	18/04/2019	116	0	116	0	0	0	116
Gwynneth Morgan Day Centre, 50-52 East Hill	Fairfield	2016/3761		Full	21/09/2017	1,266	0	1,266	579	0	579	687
Heathmere School Keeper's House, Alton Road	Roehampton and Putney Heath	2019/1716		Full	29/10/2019	0	0	0	85	0	85	-85
Hornsby House Primary School, Hearnville Road	Nightingale	2016/6161		Full	19/12/2016	227	0	227	0	0	0	227
Ibstock Place School, Clarence Lane (The Row)	Roehampton and Putney Heath	2019/1891		Full	11/07/2019	212	0	212	133	0	133	79

									Floorspace (m <sup>2</sup> )			
	144.00			Application	<b>D</b>		Gain			Loss		
Address	Ward	Application	Phase	Туре	Decision Date	Non- Residential Institutions	Assembly and Leisure	Total	Non- Residential Institutions	Assembly and Leisure	Total	Net
London Rowing Club, Embankment	Thamesfield	2016/0276		Full	21/04/2016	0	106	106	0	0	0	106
Park House, 233 Roehampton Lane	Roehampton and Putney Heath	2018/1199		Full	27/06/2018	0	0	0	117	0	117	-117
Putney Evangelical Church, Sefton Street	Thamesfield	2017/6357		Full	27/06/2018	0	0	0	127	0	127	-127
Sheringdale Primary School, Standen Road	Southfields	2019/1663		Full	10/06/2019	98	0	98	0	0	0	98
The Mission Hall, Walkers Place	Thamesfield	2016/2986		Full	15/09/2016	119	0	119	80	0	80	39
Unit 7B Albion Riverside, 8 Hester Road	St Mary's Park	2018/2147		Certificate of Lawful Development	18/07/2018	0	0	0	175	0	175	-175
Unit B Putney Exchange, Putney High Street	Thamesfield	2018/4672		Full	25/01/2019	0	294	294	0	0	0	294
Total						4,683	2,912	7,595	1,388	58	1,446	6,149

# Non-Residential Institution, Assembly and Leisure Use Classes Schedule 3.1b Completed in 2020/21 and Occupied

								Floorspace (m <sup>2</sup> )			
<b>A</b> al al an a a	Mand	Analisation Dhase	Application	Desision Dete		Gain			Loss		
Address	Ward	Application Phase	Туре	Decision Date	Non- Residential Institutions	Assembly and Leisure	Total	Non- Residential Institutions	Assembly and Leisure	Total	Net
197 Merton road	I Southfields	2020/1508	Full	23/06/2020	55	0	55	0	0	0	55
847 Garratt Lane	Earlsfield	2019/4479	Full	06/03/2020	60	0	60	0	0	0	60
Roehampton Riding Stables, Priory Lane	Roehampton and Putney Heath	2020/1044	Certificate of Lawful Development	25/02/2021	0	0	0	0	415	415	-415
Stag House Putney Vale Youth Centre, Stroud Crescent	Roehampton and Putney Heath	2016/5949	Full	15/12/2016	0	0	0	318	0	318	-318
Unit 1B, Capital Building, New Union Square (Plot A10, Embassy Gardens)	Queenstown	2018/0508	Full	02/05/2018	0	301	301	0	0	0	301
Total					115	301	416	318	415	733	-317

# Non-Residential Institution, Assembly and Leisure Use Classes Schedule 3.2a Completed in 2019/20 but Not Occupied

									Floorspace (m <sup>2</sup> )			
Address	Ward	Application	Phase	Application	Decision Date		Gain			Loss		
	Waru	Application	FildSe	Туре	Decision Date	Non- Residential Institutions	Assembly and Leisure	Total	Non- Residential Institutions	Assembly and Leisure	Total	Net
112-114a Balham High Road	Balham	2019/4879		Full	24/01/2020	0	36	36	0	69	69	-33
28 Roehampton High Street	Roehampton and Putney Heath	2019/5400		Full	11/03/2020	0	0	0	48	0	48	-48
326 Upper Richmond Road	Thamesfield	2019/0967		Prior Approval	25/04/2019	0	133	133	0	0	0	133
38 Knaresborough Drive	Southfields	2018/4225		Full	28/02/2019	0	410	410	0	0	0	410
410 Garratt Lane	Earlsfield	2017/3512		Full	17/08/2017	74	0	74	0	0	0	74
64 Upper Tooting Road	Tooting	2018/5589		Full	30/01/2019	0	57	57	0	0	0	57
Battersea Gasholder, 101 Prince of Wales Drive	Queenstown	2017/5595	Public Gym	Full	31/10/2017	0	1,879	1,879	0	0	0	1,879
Battersea Park East, Queenstown Road (Battersea Exchange)	Queenstown	2014/4665	Block 01	Full	12/03/2015	188	0	188	0	0	0	188
Battersea Park East, Queenstown Road (Battersea Exchange)	Queenstown	2014/4665	Block 09	Full	12/03/2015	12	0	12	0	0	0	12
Land at Wandsworth Riverside Quarter Phase 3 (Building 6B), Point Pleasant/Osiers Road	Thamesfield	2017/0090	Commercial	Full	21/12/2017	0	422	422	104	275	379	43

									Floorspace (m <sup>2</sup> )			
				Application			Gain			Loss		
Address	Ward	Application	Phase	Туре	Decision Date	Non- Residential Institutions	Assembly and Leisure	Total	Non- Residential Institutions	Assembly and Leisure	Total	Net
Ram Brewery, Capital Studios & Duvall Works, Ram Street/Armoury Way/Wandswort h High Street (The Ram Quarter)	Fairfield	2017/5718		Full	07/12/2017	205	0	205	647	0	647	-442
South Thames College & Welbeck House, 17-27 Garratt Lane (Wandsworth Exchange)	Fairfield	2016/2445	Demolition	Full	05/07/2016	0	0	0	7,439	0	7,439	-7,439
Upper floors, 33- 37 St Johns Hill (Flats 1-10)		2017/5336		Full	16/02/2018	161	0	161	0	0	0	161
Total						640	2,937	3,577	8,238	344	8,582	-5,005

# Non-Residential Institution, Assembly and Leisure Use Classes Schedule 3.2b Completed in 2020/21 but Not Occupied

									Floorspace (m <sup>2</sup> )			
Address	Ward	Application	Phase	Application	Decision Date		Gain			Loss		
	Waru	Application	FildSe	Туре	Decision Date	Non- Residential Institutions	Assembly and Leisure	Total	Non- Residential Institutions	Assembly and Leisure	Total	Net
1 Holbeach Mews	Balham	2017/0592		Full	10/04/2017	0	164	164	0	0	0	164
111-115 Putney High Street	Thamesfield	2020/1927		Full	28/07/2020	63	65	128	0	0	0	128
12-18 Radstock Street	St Mary's Park	2016/1139		Full	18/04/2016	0	82	82	0	0	0	82
135 Northcote Road	Northcote	2020/2349		Full	08/09/2020	49	0	49	0	0	0	49
Road	Graveney	2018/3768		Full	08/11/2018	0	395	395	0	0	0	395
265 Putney Bridge Road	Thamesfield	2012/3143		Full	19/10/2012	86	0	86	136	0	136	-50
281-285a, Battersea Park Road		2016/3244		Full	21/09/2016	303	0	303	0	0	0	303
357-359 Garratt Lane	Earlsfield	2019/2589		Full	22/10/2019	25	26	51	0	0	0	51
4 St Georges Court, 131 Putney Bridge Road	Thamesfield	2019/4298		Full	20/11/2019	0	53	53	0	0	0	53
45 Balham High Road	Balham	2019/5498		Full	09/03/2020	0	121	121	0	0	0	121
46 Ponton Road (Lexington Gardens)	Queenstown	2019/4014	Block B	Full	26/11/2020	30	30	60	0	0	0	60
46 Ponton Road (Lexington Gardens)	Queenstown	2019/4014	Block C	Full	26/11/2020	36	36	72	0	0	0	72
48 & 48A, 48 Lower Richmond Road	Thamesfield	2020/2340		Prior Approval	26/08/2020	0	69	69	0	0	0	69
50 Thessaly Road	Queenstown	2014/4515		Full	10/11/2014	0	0	0	742	0	742	-742
607-609 Garratt Lane	Earlsfield	2019/3950		Full	28/11/2019	131	0	131	0	0	0	131
87-89 Wandsworth High Street (Southside)	Southfields	2019/3505		Full	23/10/2019	0	485	485	0	0	0	485

									Floorspace (m <sup>2</sup> )			
		A		Application	<b>D</b>		Gain			Loss		
Address	Ward	Application	Phase	Туре	Decision Date	Non- Residential Institutions	Assembly and Leisure	Total	Non- Residential Institutions	Assembly and Leisure	Total	Net
Brandlehow Primary School, Brandlehow Road	Thamesfield	2019/2666		Full	18/09/2019	456	0	456	122	0	122	334
Harvey & Romero Court Building University of Roehampton, Roehampton Lane	Roehampton and Putney Heath	2018/1531		Full	29/05/2018	160	0	160	0	0	0	160
Khasla Centre, 95 Upper Tooting Road	Tooting	2017/5189		Full	24/01/2018	275	0	275	0	0	0	275
Linton Fuels, Osiers Road (Land at Linton Fuels Osiers Road)	Thamesfield	2016/6164		Full	07/09/2017	155	155	310	0	0	0	310
Our Lady of Mount Carmel and St Joseph Church, 8 Battersea Park Road	Queenstown	2016/5803		Full	23/10/2020	276	0	276	0	0	0	276
rear of, 226 Mitcham Road	Graveney	2020/0323		Full	25/03/2020	24	0	24	0	0	0	24
South Thames College & Welbeck House 17-27 Garratt Lane (Wandsworth Exchange)	Fairfield	2016/2445	Block A	Full	05/07/2016	111	0	111	0	0	0	111
South Thames College & Welbeck House 17-27 Garratt Lane (Wandsworth Exchange)	, Fairfield	2016/2445	Block B	Full	05/07/2016	1,188	0	1,188	0	0	0	1,188

									Floorspace (m <sup>2</sup> )			
A status s s	Ward	A	Dhara	Application	Decision Date		Gain			Loss		
Address	ward	Application	Phase	Туре	Decision Date	Non- Residential Institutions	Assembly and Leisure	Total	Non- Residential Institutions	Assembly and Leisure	Total	Net
South Thames College & Welbeck House, 17-27 Garratt Lane (Wandsworth Exchange)	Fairfield	2016/2445	Block C	Full	05/07/2016	24	0	24	0	0	0	24
South Thames College & Welbeck House, 17-27 Garratt Lane (Wandsworth Exchange)	Fairfield	2016/2445	Block D	Full	05/07/2016	54	0	54	0	0	0	54
St Francis Xavier College (part), Malwood Road (St Francis Place)	Balham	2017/1036		Full	24/05/2017	15	0	15	0	0	0	15
Unit 2 Tileman House, 133 Upper Richmond Road	East Putney	2019/3731		Full	21/11/2019	67	67	134	0	0	0	134
Total						3,528	1,748	5,276	1,000	0	1,000	4,276

# Non-Residential Institution, Assembly and Leisure Use Classes

Schedule 3.3 Under Construction

					Floorspace (m <sup>2</sup> )							
		•		Application			Gain			Loss		
Address	Ward	Application	Phase	Туре	Decision Date	Non- Residential Institutions	Assembly and Leisure	Total	Non- Residential Institutions	Assembly and Leisure	Total	Net
1-11 & 15-25 Howie St, 1-4 Elcho St, 7-9 & 15-25 Parkgate Rd & souther, Radstock Street (RAC Building)	-	2017/6064		Full	26/03/2018	15,759	0	15,759	2,791	0	2,791	12,968
134-142 Mitcham Road (Pearl Chemist)	Graveney	2016/2096		Full	17/08/2016	500	0	500	0	0	0	500
15-27 Falcon Road	Latchmere	2016/2027		Full	24/02/2017	0	434	434	0	0	0	434
263-265 Battersea Park Road	Queenstown	2020/2196		Full	25/08/2020	270	0	270	330	0	330	-60
336 Upper Richmond Road	Thamesfield	2020/1463		Full	20/08/2020	0	0	0	160	0	160	-160
46 Ponton Road (Lexington Gardens)	Queenstown	2019/4014	Block A	Full	26/11/2020	177	177	354	0	0	0	354
57-59 Balham Hill	Balham	2017/4913		Full	31/01/2018	0	49	49	0	0	0	49
662-664 Garratt Lane	Earlsfield	2017/1867		Full	27/06/2017	150	0	150	0	0	0	150
81-87 Upper Tooting Road	Tooting	2016/5443		Full	20/12/2017	77	0	77	0	0	0	77
9, 11 and 19 Osiers Road	Thamesfield	2018/3709	Block A Flexible Uses	Full	18/10/2019	25	25	50	0	0	0	50
9-15 Elcho Street	St Mary's Park	2016/0654		Full	27/05/2016	26	0	26	0	0	0	26
and 5 Garratt Lane, 65-67 Wandsworth High Street (Spread Eagle P.H)	Fairfield	2019/0858	5 Garratt Lane	Full	26/07/2019	158	0	158	267	0	267	-109
and land at rear (21-23), 3-4 Osiers Road (Dandara Site / Radius)	Thamesfield	2016/7217		Full	24/02/2017	222	223	445	940	0	940	-495

									Floorspace (m <sup>2</sup> )			
• • •				Application	<b>D</b>		Gain			Loss		
Address	Ward	Application	Phase	Туре	Decision Date	Non- Residential Institutions	Assembly and Leisure	Total	Non- Residential Institutions	Assembly and Leisure	Total	Net
Arches 744-759 Grosvenor Railway Bridge (Railway viaduc located immediately to the south of the Grosvenor Railway Bridge)	t Queenstown	2019/3740	ARCH 751	Full	15/10/2019	0	150	150	0	0	0	150
Balham Club, 7- 9 Ramsden Road	Nightingale	2019/4841		Full	03/09/2020	0	0	0	0	318	318	-318
Battersea Gasholder, 101 Prince of Wales Drive	Queenstown	2020/0501		Full	22/10/2020	3,037	0	3,037	0	0	0	3,037
Battersea Technology College and 3 Culvert Road, 401 Battersea Park Road (Harris Academy)	Latchmere	2016/4188		Full	11/09/2017	1,402	0	1,402	0	0	0	1,402
Brathway Hall, Brathway Road	Southfields	2016/3628		Full	22/08/2016	133	0	133	126	0	126	7
Broadway Studio, 28 Tooting High Street	Tooting	2020/2061		Full	30/11/2020	0	0	0	96	96	192	-192
Church of the Nazarene, 2 Grant Road	Latchmere	2013/5731		Full	13/03/2014	502	0	502	497	0	497	5
Dadu's Parade, 180-218 Upper Tooting Road	Tooting	2017/4726		Full	10/08/2018	87	86	173	0	0	0	173
First Floor, 54 Tooting High Street	Tooting	2019/1951		Full	02/12/2019	114	0	114	125	0	125	-11

									Floorspace (m <sup>2</sup> )			
				Application			Gain			Loss		
Address	Ward	Application	Phase	Туре	Decision Date	Non- Residential Institutions	Assembly and Leisure	Total	Non- Residential Institutions	Assembly and Leisure	Total	Net
Former Domus Tiles site, 31-33 Parkgate Road/Elcho Street (27-33 Parkgate Road & 2-42 Elcho Street)	St Mary's Park	2014/3837		Full	30/06/2015	301	0	301	362	363	725	-424
Halliday House, 2 Circus Road West (Phase 1, Battersea Power Station)	Queenstown	2019/2477		Full	02/08/2019	137	0	137	0	0	0	137
Homebase, 198 York Road (Coda)	St Mary's Park	2018/5903	RAD and COMMERCIAL	Full	17/01/2019	5,934	0	5,934	0	0	0	5,934
Homebase, Swandon Way	Fairfield	2016/7356		Full	02/08/2018	164	0	164	0	0	0	164
Kirton Lodge Sheltered Office, Kirton Lodge, 3 Iron Mill Road	Fairfield	2018/1356		Full	29/05/2018	0	35	35	0	0	0	35
Land east of 11- 13 (11A), 11-13 Stanmer Street	St Mary's Park	2015/5072		Full	29/07/2016	0	0	0	172	0	172	-172
Land north of Grant road incl parcels of land on c/o Plough/Winstanl ey, Grant Road	Latchmere	2017/6864	Blocks 15A, 15B and 15C	Full	01/08/2018	5,175	54	5,229	0	0	0	5,229
Market Towers, 1 Nine Elms Lane (One Nine Elms)	Queenstown	2015/5942		Outline	21/06/2016	0	565	565	0	0	0	565
Mission Church development site, 22-24 Kellino Street (Tooting Boys' Club)	Tooting	2014/1622		Full	18/07/2014	0	0	0	190	0	190	-190

									Floorspace (m <sup>2</sup> )			
				Application			Gain			Loss		
Address	Ward	Application	Phase	Туре	Decision Date	Non- Residential Institutions	Assembly and Leisure	Total	Non- Residential Institutions	Assembly and Leisure	Total	Net
New Covent Garden Market, Nine Elms Lane (Combined Main Market, Entrance site and Thessaly College site)	Queenstown	2019/2995	N1, N2a, N2b, N3, N4, N5 and N6	Outline	22/11/2019	1,340	0	1,340	0	0	0	1,340
Presbytery, 15 Victoria Drive	West Hill	2020/0577		Full	20/08/2020	166	0	166	0	0	0	166
Peabody Estate, St Johns Hill	Northcote	2017/5837	PHASE 2 and 3	Full	15/01/2019	530	0	530	0	0	0	530
Phoenix Members Bar Club, 37 Groom Crescent (Former Greenside Social Club)	Wandsworth Common	2019/5111		Full	21/02/2020	0	0	0	0	239	239	-239
Ram Brewery, Capital Studios & Duvall Works, Ram Street/Armoury Way/Wandswort h High Street (The Ram Quarter)		2012/5286		Outline	06/12/2013	647	507	1,154	0	0	0	1,154
(Nine Elms Park)	Queenstown	2017/6764	Plot B	Outline	29/03/2019	190	191	381	0	0	0	381
Royal Mail Group Site, Ponton Road (Nine Elms Park)	Queenstown	2017/6764	Plot D	Outline	29/03/2019	168	166	334	0	0	0	334
Royal Mail Group Site,	Queenstown	2020/1167	Plot C1	Outline	15/04/2020	160	160	320	0	0	0	320

									Floorspace (m <sup>2</sup> )			
<b>A</b> -1 -1	Manual .	A	Dhasa	Application	Desision Data		Gain			Loss		
Address	Ward	Application	Phase	Туре	Decision Date	Non- Residential Institutions	Assembly and Leisure	Total	Non- Residential Institutions	Assembly and Leisure	Total	Net
Sleaford Street Industrial Estate & Dairy Crest Distribution Depot, Sleaford Street (Battersea Power Station Phase 4A)		2016/3778		Full	21/11/2016	1,924	0	1,924	0	0	0	1,924
South Lambeth Goods Depot, Cringle St./Battersea Park Rd., Kirtling Street (Battersea Power Station)	Queenstown	2020/1028	Phase 3 (O-1)	Full	17/04/2020	2,090	2,090	4,180	0	0	0	4,180
South Lambeth Goods Depot, Cringle St./Battersea Park Rd., Kirtling Street (Battersea Power Station)	Queenstown	2020/2889	Phase 2 (Power Station)	Full	09/09/2020	2,329	8,182	10,511	0	0	0	10,511
Springfield Hospital site, 61 Glenburnie Road	Wandsworth Common	2010/3703		Outline	13/02/2011	4,051	549	4,600	1,198	472	1,670	2,930
Springfield Hospital site, 61 Glenburnie Road	Wandsworth Common	2020/1779	Phase 5A - Block D1a	Outline	23/10/2020	47	48	95	0	0	0	95
The Surgery, Claudia Place	West Hill	2018/0585		Full	23/07/2018	0	0	0	39	0	39	-39

									Floorspace (m <sup>2</sup> )			
<b>A</b>	Ward	<b>A</b>	Dhara	Application	Decision Date		Gain			Loss		
Address	ward	Application	Phase	Туре	Decision Date	Non- Residential Institutions	Assembly and Leisure	Total	Non- Residential Institutions	Assembly and Leisure	Total	Net
Unit 6 (10 Point Pleasant) and Unit 11 (22a Point Pleasant), Point Pleasant (Riverside Commercial Quarter)	Thamesfield	2019/1232		Full	15/10/2019	195	194	389	333	446	779	-390
Units 3, 4 and 5, Chancery Building, New Mill Road (Plot A11, Embassy Gardens)	Queenstown	2019/2178	Unit 5	Full	01/08/2019	84	0	84	170	0	170	-86
Units 3, 4 and 5, Chancery Building, New Mill Road (Plot A11, Embassy Gardens)	Queenstown	2019/2178	Units 3 & 4	Full	01/08/2019	84	0	84	170	0	170	-86
York Road Business Centre, 55-59 Lombard Road	St Mary's Park	2018/3776	PHASE 1	Full	18/04/2019	207	0	207	0	0	0	207
Total						48,562	13,885	62,447	7,966	1,934	9,900	52,547

# Non-Residential Institution, Assembly and Leisure Use Classes Schedule 3.4 Planning Permission

Floorspace (m <sup>2</sup> )												
Address	Ward	Annlingtion	Dhasa	Application	Decision Data		Gain			Loss		
Address	ward	Application	Phase	Туре	Decision Date	Non- Residential Institutions	Assembly and Leisure	Total	Non- Residential Institutions	Assembly and Leisure	Total	Net
10 Enterprise Way	Thamesfield	2020/2545		Full	10/09/2020	26	24	50	0	0	0	50
11-25 and 41- 47, Chatfield Road	St Mary's Park	2019/5484	Internal Amenities Linked Block A & B	Full	30/11/2020	693	0	693	0	0	0	693
114 Allfarthing Lane	Fairfield	2020/4991		Full	24/03/2021	0	0	0	374	0	374	-374
130-132 Wandsworth High Street	Fairfield	2018/0079		Full	23/03/2018	0	14	14	0	0	0	14
142 Northcote Road	Northcote	2018/1973		Full	18/06/2018	47	47	94	0	0	0	94
144 Northcote Road	Northcote	2019/0363		Full	25/03/2019	23	21	44	0	0	0	44
173 Lavender Hill	Shaftesbury	2019/1659		Full	06/06/2019	105	0	105	272	0	272	-167
190 Battersea Park Road	Latchmere	2020/1818		Full	21/07/2020	83	0	83	104	0	104	-21
204 Upper Richmond Road	Thamesfield	2020/2130		Full	06/11/2020	30	0	30	0	0	0	30
206-212 Garratt Lane	Earlsfield	2018/5550		Full	25/01/2019	61	0	61	0	0	0	61
22 Hardwicks Square	Southfields	2020/1803		Full	06/08/2020	0	0	0	0	248	248	-248
297-301 Balham High Road (1-9 Belgravia House, 301)	n Bedford	2016/2397		Full	28/09/2016	62	0	62	0	0	0	62
299-303 Battersea Park Road	Queenstown	2018/2462		Full	08/08/2018	55	0	55	0	0	0	55
303-307 Balham High Road	Bedford	2019/1326		Full	20/05/2019	0	173	173	0	0	0	173
329-339 & 45- 53 Putney Bridge Road & Putney High Street, Putney Bridge Road (The Blades)	Thamesfield	2020/1615	Commercial	Full	27/10/2020	146	0	146	0	0	0	146
336 Upper Richmond Road	Thamesfield	2019/2193		Full	30/07/2019	0	0	0	160	0	160	-160

									Floorspace (m <sup>2</sup> )			
				Application			Gain			Loss		
Address	Ward	Application	Phase	Туре	Decision Date	Non- Residential Institutions	Assembly and Leisure	Total	Non- Residential Institutions	Assembly and Leisure	Total	Net
336-338 Balham High Road	Nightingale	2020/1233		Full	22/07/2020	41	0	41	0	0	0	41
41-59 Battersea Park Road (Booker and BMW Sites)	Queenstown	2015/6813	Block A	Full	28/03/2019	77	0	77	0	0	0	77
41-59 Battersea Park Road (Booker and BMW Sites)	Queenstown	2015/6813	Block B	Full	28/03/2019	37	0	37	0	0	0	37
5 Beechcroft Road	Tooting	2017/4958		Full	18/12/2017	241	0	241	237	0	237	4
54a Trinity Road	Nightingale	2021/0161		Full	12/03/2021	26	0	26	0	0	0	26
56-66 Gwynne Road (26-28)	St Mary's Park	2019/5100		Full	28/07/2020	157	0	157	0	0	0	157
	Fairfield	2018/0752		Full	27/04/2018	22	0	22	0	0	0	22
63-65 Garratt Lane (1-27 Ketley House, 65)	Fairfield	2020/0752		Full	26/05/2020	43	43	86	0	0	0	86
69 Balham High Road	Balham	2018/3071		Full	16/08/2018	0	85	85	0	0	0	85
8 Balham Hill (1- 14 Qube Court)	Balham	2019/5173		Full	17/02/2020	0	164	164	0	0	0	164
94 Balham High Road	Balham	2019/2315		Full	18/10/2019	373	0	373	434	0	434	-61
99 St Johns Road	Northcote	2017/6074		Full	04/01/2018	0	111	111	0	0	0	111
Alexander House, 155 Merton Road	Southfields	2017/4389		Full	29/09/2017	0	0	0	63	0	63	-63
and 88E Eardley Road, 113 Blegborough Road	Furzedown	2020/3019	Block A	Full	01/02/2021	865	0	865	0	0	0	865
and 88E Eardley Road, 113 Blegborough Road	, Furzedown	2020/3019	Demolition (Nursery)	Full	01/02/2021	0	0	0	567	0	567	-567

									Floorspace (m <sup>2</sup> )			
A dalama a	Mar and	A	Dhasa	Application	Desision Date		Gain			Loss		
Address	Ward	Application	Phase	Туре	Decision Date	Non- Residential Institutions	Assembly and Leisure	Total	Non- Residential Institutions	Assembly and Leisure	Total	Net
and 88E Eardley Road, 113 Blegborough Road	Furzedown	2020/3019	Demolition (Doctors surgery)	Full	01/02/2021	0	0	0	240	0	240	-240
Balham Boxing & Youth Club, 366 Cavendish Road	Bedford	2019/4206		Full	21/05/2020	0	57	57	0	0	0	57
Basement and Ground floor, 77 Lower Richmond Road	Thamesfield	2017/7023		Full	11/07/2018	115	0	115	0	0	0	115
Battersea Park East, Queenstown Road (Battersea Exchange)	Queenstown	2014/4665	Block 10	Full	12/03/2015	27	0	27	0	0	0	27
Battersea Park East, Queenstown Road (Battersea Exchange)	Queenstown	2014/4665	Viaducts	Full	12/03/2015	387	0	387	0	0	0	387
Battersea Park East, Queenstown Road (Battersea Exchange)	Queenstown	2019/4013	Block 2	Full	01/06/2020	73	0	73	0	0	0	73
Battersea Park East, Queenstown Road (Battersea Exchange)	Queenstown	2019/4013	Block 3	Full	01/06/2020	84	0	84	0	0	0	84
Beatrix Potter School, Magdalen Road	Wandsworth Common	2019/3884		Full	26/11/2019	87	0	87	0	0	0	87
Broadway Studio, 28 Tooting High Street	Tooting	2019/4907		Full	30/01/2020	96	96	192	0	0	0	192

									Floorspace (m <sup>2</sup> )			
		• ·· ··		Application			Gain			Loss		
Address	Ward	Application	Phase	Туре	Decision Date	Non- Residential Institutions	Assembly and Leisure	Total	Non- Residential Institutions	Assembly and Leisure	Total	Net
Brocklebank Health Centre, 249 Garratt Lane (and others), 229-247 Garratt Lane (Garratt Lane and Atheldene Regeneration Site)	7 Earlsfield	2017/4141	Demolition	Full	31/07/2020	0	0	0	1,348	0	1,348	-1,348
Brocklebank Health Centre, 249 Garratt Lane (and others), 229-247 Garratt Lane (Garratt Lane and Atheldene Regeneration Site)	<sup>7</sup> Earlsfield	2017/4141	Phase 2 (commercial)	Full	31/07/2020	1,873	0	1,873	0	0	0	1,873
Cedars Hall, 141 Welham Road	Furzedown	2019/2292		Full	28/10/2019	192	0	192	100	0	100	92
Chestnut Grove School, 45 Chestnut Grove	Nightingale	2019/3673		Full	28/02/2020	1,100	0	1,100	0	0	0	1,100
Clyde House (sainsbury's), 4 Enterprise Way	Thamesfield	2018/5362		Full	14/01/2019	20	20	40	0	0	0	40
Eaton House School, 58 Clapham Common North Side	Shaftesbury	2019/3243		Full	03/02/2020	48	0	48	0	0	0	48
Former Tooting Constitutional Bowling Club, 101a-113 Tooting High Street (101a and 111-113 Tooting High Street)	Graveney	2019/4999	1	Full	11/08/2020	0	0	0	0	1,073	1,073	-1,073

									Floorspace (m <sup>2</sup> )			
				Application	<b>D</b>		Gain			Loss		
Address	Ward	Application	Phase	Туре	Decision Date	Non- Residential Institutions	Assembly and Leisure	Total	Non- Residential Institutions	Assembly and Leisure	Total	Net
Former Tooting Constitutional Bowling Club, 101a-113 Tooting High Street (101a and 111-113 Tooting High Street)	Graveney	2019/4999	2	Full	11/08/2020	275	276	551	0	0	0	551
Grange, Bank Lane	Roehampton and Putney Heath	2017/2937		Full	31/07/2017	0	0	0	0	263	263	-263
Grove Hall Nursery, 59 Balham Grove	Balham	2020/3798		Full	07/01/2021	26	0	26	0	0	0	26
Heathmere Primary School, Alton road	Roehampton and Putney Heath	2020/3724		Full	09/12/2020	35	0	35	0	0	0	35
Hornsby House Primary School, Hearnville Road	Nightingale	2019/1575		Full	04/06/2019	640	0	640	291	0	291	349
Jessica House, Red Lion Square	Southfields	2020/1588		Full	30/06/2020	23	0	23	0	0	0	23
Main Site, Ballymore, cent[?] (Embassy Gardens)	Queenstown	2020/3139	A05	Outline	17/09/2020	376	375	751	0	0	0	751
New Covent Garden Market, Nine Elms Lane (Combined Main Market, Entrance site and Thessaly College site)	Queenstown	2014/2810	Apex Site	Outline	11/02/2015	0	1,678	1,678	0	0	0	1,678
Park House, 140 Battersea Park Road	Queenstown	2018/5945		Full	01/04/2019	509	116	625	740	0	740	-115
Railway Arches	Queenstown	2018/1915		Full	26/11/2018	105	105	210	0	0	0	210

									Floorspace (m <sup>2</sup> )			
Address	Ward	Application	Phase	Application	Decision Date		Gain			Loss		
	Walu	Application	Fliase	Туре	Decision Date	Non- Residential Institutions	Assembly and Leisure	Total	Non- Residential Institutions	Assembly and Leisure	Total	Net
Rayne House, Sudbrooke Road	Balham	2019/1825		Full	29/10/2019	213	0	213	0	0	0	213
Riverside Business Centre and Former Bingo Hall, Bendon Valley	e Earlsfield	2018/4176	Riverside Factory (Building A)	Full	23/12/2020	339	339	678	0	0	0	678
Riverside Business Centre and Former Bingo Hall, Bendon Valley	e Earlsfield	2018/4176	Demlition	Full	23/12/2020	0	0	0	2,300	2,300	4,600	-4,600
Royal Mail Group Site, Ponton Road (Nine Elms Park)	Queenstown	2019/1696	Plot C2	Outline	19/06/2019	6,000	0	6,000	0	0	0	6,000
Royal Mail Group Site, Ponton Road (Nine Elms Park)	Queenstown	2019/2293	Plot A	Full	25/03/2020	27	27	54	0	0	0	54
Royal Mail Group Site, Ponton Road (Nine Elms Park)	Queenstown	2019/2250	Plot F	Outline	18/12/2020	49	49	98	0	0	0	98
Royal Mail Group Site, Ponton Road (Nine Elms Park)	Queenstown	2019/2250	Plot G	Outline	18/12/2020	70	70	140	0	0	0	140
Site of York Road, Winstanley Road (Part of Estate, York Gardens and Winstanley Estate)	Latchmere	2019/0024	Block 1 - Leisure and Community Centre	Full	29/01/2021	6,200	6,200	12,400	0	0	0	12,400
Site of York Road, Winstanley Road (Part of Estate, York Gardens and Winstanley Estate)	Latchmere	2019/0024	Block 1A	Full	29/01/2021	18	18	36	0	0	0	36

									Floorspace (m <sup>2</sup> )			-
			<b>D</b> 1	Application	<b>D</b>		Gain			Loss		
Address	Ward	Application	Phase	Туре	Decision Date	Non- Residential Institutions	Assembly and Leisure	Total	Non- Residential Institutions	Assembly and Leisure	Total	Net
Site of York Road, Winstanley Road (Part of Estate, York Gardens and Winstanley Estate)	Latchmere	2019/0024	Block 1B	Full	29/01/2021	256	256	512	0	0	0	512
Site of York Road, Winstanley Road (Part of Estate, York Gardens and Winstanley Estate)	Latchmere	2019/0024	Block 5	Full	29/01/2021	50	50	100	0	0	0	100
Site of York Road, Winstanley Road (Part of Estate, York Gardens and Winstanley Estate)	Latchmere	2019/0024	Blocks 2-4 and 7-14	Full	29/01/2021	1,676	654	2,330	0	0	0	2,330
Site of York Road, Winstanley Road (Part of Estate, York Gardens and Winstanley Estate)	Latchmere	2019/0024	Blocks A-S	Full	29/01/2021	3,798	0	3,798	0	0	0	3,798
South Lambeth Goods Depot, Cringle St./Battersea Park Rd., Kirtling Street (Battersea Power Station)	Queenstown	2016/1119	Phase 4 (RS-5)	Outline	08/11/2016	1,648	1,649	3,297	0	0	0	3,297

									Floorspace (m <sup>2</sup> )			
A data a a	Mond	Annlingtion	Dhase	Application	Decision Date		Gain			Loss		
Address	Ward	Application	Phase	Туре	Decision Date	Non- Residential Institutions	Assembly and Leisure	Total	Non- Residential Institutions	Assembly and Leisure	Total	Net
South Lambeth Goods Depot, Cringle St./Battersea Park Rd., Kirtling Street (Battersea Power Station)	Queenstown	2016/1119	Phase 5 (RS-6)	Outline	08/11/2016	737	738	1,475	0	0	0	1,475
South Lambeth Goods Depot, Cringle St./Battersea Park Rd., Kirtling Street (Battersea Power Station)	Queenstown	2016/1119	Phase 6 (RS-2)	Outline	08/11/2016	1,577	1,578	3,155	0	0	0	3,155
South Lambeth Goods Depot, Cringle St./Battersea Park Rd., Kirtling Street (Battersea Power Station)	Queenstown	2020/1028	Phase 3 (RS-4)	Full	17/04/2020	1,343	1,343	2,686	0	0	0	2,686
St Cecilias CofE School, Sutherland Grove	West Hill	2019/4422		Full	15/09/2020	946	0	946	0	0	0	946
St Francis Xavier College (part), Malwood Road (St Francis Place)	Balham	2018/5469		Full	11/01/2019	270	0	270	0	0	0	270
St George's Hospital, Blackshaw Road	Tooting	2020/0227		Full	02/07/2020	0	0	0	56	0	56	-56
St James Wing, St George's Hospital, Blackshaw Road	Tooting	2019/0102		Full	15/03/2019	43	0	43	0	0	0	43

									Floorspace (m <sup>2</sup> )			
Address	Ward	Application	Phase	Application	Decision Date		Gain			Loss		
Address	Walu	Application	FlidSe	Туре	Decision Date	Non- Residential Institutions	Assembly and Leisure	Total	Non- Residential Institutions	Assembly and Leisure	Total	Net
Streatham Vale Caretakers Lodge, Garratt Lane	Tooting	2020/3044		Full	30/10/2020	118	0	118	0	0	0	118
The Forester, 114 Allfarthing Lane	Fairfield	2018/6117		Full	21/02/2019	0	0	0	358	0	358	-358
The Lodge, Wandsworth Cemetery, Magdalen Road	Wandsworth Common	2020/1560		Full	24/11/2020	55	0	55	0	0	0	55
The London Mosque, 16 Gressenhall Road	East Putney	2015/6811		Full	23/12/2020	1,231	0	1,231	954	0	954	277
The Marmalade Caterpillar Nursery School, 14a Boundaries Road	Nightingale	2019/2107		Full	22/09/2020	0	0	0	112	0	112	-112
The Mission Hall, Walkers Place	Thamesfield	2020/0137		Full	01/06/2020	335	0	335	119	0	119	216
The Northcote Library, Chatham Hall and garages west of Chatham Hall, 155e Northcote Road	Northcote	2018/5833	DEMOLITION NORTHCOTE LIBRARY SITE	Full	25/03/2020	0	0	0	728	0	728	-728
The Northcote Library, Chatham Hall and garages west of Chatham Hall, 155e Northcote Road	Northcote	2018/5833	DEMOLITION CHATHAM HALL	Full	25/03/2020	0	0	0	333	0	333	-333

									Floorspace (m <sup>2</sup> )			
• • • •		A		Application			Gain			Loss		
Address	Ward	Application	Phase	Туре	Decision Date	Non- Residential Institutions	Assembly and Leisure	Total	Non- Residential Institutions	Assembly and Leisure	Total	Net
The Northcote Library, Chatham Hall and garages west of Chatham Hall, 155e Northcote Road	Northcote	2018/5833	SITE 1 Community Hall	Full	25/03/2020	301	0	301	0	0	0	301
The Northcote Library, Chatham Hall and garages west of Chatham Hall, 155e Northcote Road	Northcote	2018/5833	SITE 1 LIBRARY	Full	25/03/2020	848	0	848	0	0	0	848
The Northcote Library, Chatham Hall and garages west of Chatham Hall, 155e Northcote Road	Northcote	2020/4592		Full	29/01/2021	728	0	728	728	0	728	0
The Platt Christian Centre, Felsham Road	Thamesfield	2016/7186		Full	23/06/2017	738	0	738	231	0	231	507
The Roche School, 11 Frogmore	Fairfield	2019/2874		Full	29/01/2020	764	0	764	120	0	120	644
Thomas's Preparatory School, Broomwood Road	Northcote	2020/1800		Full	28/10/2020	330	0	330	0	0	0	330
Tileman House, 131-133 Upper Richmond Road	East Putney	2020/0353		Full	06/04/2020	0	244	244	0	0	0	244
Tooting Constitutional Club, 111-113 Tooting High Street	Graveney	2018/0230		Full	25/09/2018	273	274	547	0	1,073	1,073	-526

								Floorspace (m <sup>2</sup> )			
			Application			Gain			Loss		
Address	Ward	Application Ph	ase Type	Decision Date	Non- Residential Institutions	Assembly and Leisure	Total	Non- Residential Institutions	Assembly and Leisure	Total	Net
Unit 39a and 49B Meridian House, Juniper Drive	St Mary's Park	2017/1411	Full	24/05/2017	0	348	348	0	0	0	348
Unit 8, 102-108 Stewarts Road	Queenstown	2019/2140	Full	10/09/2019	0	0	0	507	0	507	-507
Upper floors, 535 Garratt Lane	Earlsfield	2018/1619	Full	31/05/2018	147	0	147	0	0	0	147
Wandsworth Prison, Heathfield Road	Wandsworth Common	2019/0610	Full	16/07/2019	160	0	160	0	0	0	160
Total					40,592	17,242	57,834	11,476	4,957	16,433	41,401

# Non-Residential Institution, Assembly and Leisure Use Classes Schedule 3.5 Prior Approval / Certificate of Lawful Development

									Floorspace (m <sup>2</sup> )			
				Application			Gain			Loss		
Address	Ward	Application	Phase	Туре	Decision Date	Non- Residential Institutions	Assembly and Leisure	Tota	Non- Residential Institutions	Assembly and Leisure	Total	Net
Total						0	0	C	0 0	0	0	0

# Non-Residential Institution, Assembly and Leisure Use Classes

Schedule 3.6 Permission Pending Legal Agreement

									Floorspace (m <sup>2</sup> )			
				Application	<b>D</b>		Gain			Loss		
Address	Ward	Application	Phase	Туре	Decision Date	Non- Residential Institutions	Assembly and Leisure	Total	Non- Residential Institutions	Assembly and Leisure	Total	Net
Alton One O'clock Centre, Fontley Way	Roehampton and Putney Heath	2019/4697	Demolition	Pending Legal Agreement		0	0	0	140	0	140	-140
Development Site of Alton Estate, Danebury Avenue (Alton Estate)	Roehampton and Putney Heath	2019/2516	Existing	Pending Legal Agreement		0	0	0	6,083	0	6,083	-6,083
Development Site of Alton Estate, Danebury Avenue (Alton Estate)	Roehampton and Putney Heath	2019/2516	Block A	Pending Legal Agreement		2,987	0	2,987	0	0	0	2,987
Development Site of Alton Estate, Danebury Avenue (Alton Estate)	Roehampton and Putney Heath	2019/2516	Portswood Place Pavilion	Pending Legal Agreement		596	0	596	0	0	0	596
Development Site of Alton Estate, Danebury Avenue (Alton Estate)	Roehampton and Putney Heath	2019/2516	Portswood Place Centre	Pending Legal Agreement		1,940	0	1,940	0	0	0	1,940
Development Site of Alton Estate, Danebury Avenue (Alton Estate)	Roehampton and Putney Heath	2019/2516	Blocks D-J	Pending Legal Agreement		265	0	265	0	0	0	265
Homebase, Swandon Way	Fairfield	2020/0011	Commercial	Pending Legal Agreement		148	0	148	0	0	0	148
Randall Close Day Centre and car park, 2 Randall Close (Surrey Lane Estate)	St Mary's Park	2020/0635	Demolition	Pending Legal Agreement		0	0	0	870	0	870	-870

								Floorspace (m <sup>2</sup> )			
			Application			Gain			Loss		
Address Ward	Application	Phase	Туре	Decision Date	Non- Residential Institutions	Assembly and Leisure	Total	Non- Residential Institutions	Assembly and	Total	Net
The Patmore Centre, Patmore Queenstown Street	2020/0636	Block B	Pending Legal Agreement		79	0	79	0	0	0	79
The Patmore Centre, Patmore Queenstown Street	2020/0636	Demoiltion	Pending Legal Agreement		0	0	0	308	0	308	-308
Total					6,015	0	6,015	7,401	0	7,401	-1,386

# Non-Residential Institution, Assembly and Leisure Use Classes Schedule 3.7 Temporary Permissions

									Floorspace (m <sup>2</sup> )			
Address	10/a and	A	Dhaaa	Application	Desision Dete		Gain			Loss		
Address	Ward	Application	Phase	Туре	Decision Date	Non- Residential Institutions	Assembly and Leisure	Total	Non- Residential Institutions	Assembly and Leisure	Total	Net
207 Balham High Road	Bedford	2020/2703		Full	21/09/2020	19	0	19	0	0	0	19
Brandlehow Primary School, Brandlehow Road	Thamesfield	2019/2209		Full	18/09/2019	300	0	300	116	0	116	184
Elliott School and 45-47 Westleigh Avenue, Pullman Gardens (ARK Putney Academy)	West Putney	2019/2825		Full	31/10/2019	133	0	133	0	0	0	133
Ferrier Industrial Estate, 4 Ferrier Street	Fairfield	2020/2113		Full	06/12/2020	0	190	190	0	0	0	190
Hornsby House Primary School, Hearnville Road	Nightingale	2019/1936		Full	02/08/2019	116	0	116	0	0	0	116
	Roehampton and Putney Heath	2019/1848		Full	25/06/2019	0	1,258	1,258	0	0	0	1,258
House, Holybourne	Roehampton and Putney Heath	2019/5116		Full	20/01/2020	332	0	332	480	0	480	-148
Ram Brewery, Capital Studios & Duvall Works, Ram Street/Armoury Way/Wandswort h High Street (The Ram Quarter)		2019/1337	Capital Studios 13 Wandsworth Plain Phase 2 Ram Brewery	Full	20/05/2019	0	2,112	2,112	0	0	0	2,112

Address	Ward	Application	Phase	Application Type	Decision Date	Floorspace (m <sup>2</sup> )						
						Gain			Loss			
						Non- Residential Institutions	Assembly and Leisure	Total	Non- Residential Institutions	Assembly and Leisure	Total	Net
Ram Brewery, Capital Studios & Duvall Works, Ram Street/Armoury Way/Wandswort h High Street (The Ram Quarter)		2019/5362		Full	01/06/2020	0	959	959	0	0	0	959
South London Mail Sorting Centre, 53 Nine Elms Lane	Queenstown	2018/5518		Full	13/02/2019	0	9,000	9,000	0	0	0	9,000
Springfield Hospital site, 61 Glenburnie Road	Wandsworth Common	2018/0882		Full	20/04/2018	1,246	0	1,246	0	0	0	1,246
Sutherland Grove	West Hill	2019/3839		Full	13/05/2020	288	0	288	0	0	0	288
Total						2,434	13,519	15,953	596	0	596	15,357

## Appendix A Policy Areas Map

